Appendix 9.7.2 Supplemental Ecological Assessment Report

Supplemental Ecological Report

Silo Ridge Country Club Golf Resort Community

State Route 22 Town of Amenia Dutchess County, New York

October 1, 2007



Prepared for:

Higher Ground Country Club Management Co., LLC Mr. Robert Caeners General Manager P.O. Box 86, Route 22 Amenia, NY 12501

Supplemental Ecological Report

Silo Ridge Country Club Golf Resort Community

State Route 22 Town of Amenia Dutchess County, New York

October 1, 2007



Prepared by:

Chazen Engineering, Land Surveying & Landscape Architecture Co., P.C. or

Chazen Environmental Services, Inc.

356 Meadow Avenue

Newburgh, New York 12550

(845) 567-1133

EXECUTIVE SUMMARY

This Supplemental Ecological Assessment Report (SEA) was completed by The Chazen Companies (TCC) for Higher Ground Country Club Management Company, LLC, as part of the environmental review process pertaining to the proposed development within the +/-670 acre Silo Ridge Resort Community. This project calls for the redevelopment of the existing golf course and approximately 38 acres of adjacent natural areas, all totaling approximately 248 acres of proposed development. The remaining land (approximately 422 acres) will remain undisturbed. The project area is located on the west side of New York State Route 22, in the Town of Amenia, Dutchess County, New York.

This report describes additional studies conducted on the property that were requested by the Town of Amenia Planning Board as part of the SEQRA process. These studies are a supplement to the original Habitat Assessment Report submitted on February 12, 2007. These additional studies include a Bog Turtle Phase I and Phase II study, Reptile and Amphibian Study, Breeding Bird Survey, and a Botanical Survey, which was limited to proposed development areas located at the base of the ridge.

This report is divided into sections that describe each of the additional studies mentioned above. No separate reports were generated, except for the Bog Turtle Survey which is attached as an appendix. Within each section, each study will describe the methodology, results, and conclusion.

Based upon all the studies conducted on the property, no federally or state threatened or endangered flora or fauna were documented on the property. Wildlife and plant species documented on the project site are generally secure within New York State. Therefore, the proposed project is not expected to have any negative impacts on the ecological communities in the area.

TABLE OF CONTENTS

EXEC	UTIVE SUMMARYI
1.0	INTRODUCTION1
1.1	Existing Flora Communities1
2.0	BOG TURTLE PHASE I AND PHASE II7
2.1	Overview7
2.2	Field Investigation7
2.3	On-site Conditions10
2.4	Findings and Conclusion10
3.0	AMPHIBIAN AND REPTILE SURVEY11
3.1	Overview11
3.2	Field Investigation11
3.3	Methodology12
3.4	Findings and Conclusion14
4.0	BREEDING BIRD SURVEY
4.1	Overview18
4.2	Field Investigation18
4.3	Methodology18
4.4	Findings and Conclusion20
5.0	BOTANICAL SURVEY21
5.1	Overview21
5.2	Field Investigation21

5.3	Methodology	.21	
5.4	Findings and Conclusions	.23	
6.0	OTHER FINDINGS	.24	
7.0	CONCLUSIONS	.25	
	LIST OF FIGURES		
FIGU	RE 1.0-1 SITE LOCATION MAP	5	
FIGU	RE 1.1-1 VEGETATIVE COVER MAP	6	
FIGURE 2.2-1 BOG TURTLE SURVEY MAP9			
FIGU	RE 3.3-1 AMPHIBIAN AND REPTILE SURVEY MAP	.13	
FIGURE 4.3-1 BREEDING BIRD SURVEY MAP19			
FIGURE 5.3-1 BOTANICAL SURVEY MAP			
FIGURE 5.3-1 BOTANICAL SURVEY MAP22			
	LIST OF TABLES		
Tabl	LIST OF TABLES	8	
Tabl Tabl	2.2.1 Bog Turtle Field Days	.11	
Tabl Tabl	2.2.1 Bog Turtle Field Days	.11	
Tabl Tabl a Tabl	2.2.1 Bog Turtle Field Days 3.1.1 Reptile and Amphibian Field Days 3.3.1 List of Reptiles/Amphibians Identified on the Silo Ridge Study Area and Habitat Association 4.2.1 Breeding Bird Survey Days	.11	
Tabl Tabl a Tabl	2.2.1 Bog Turtle Field Days 3.1.1 Reptile and Amphibian Field Days 3.3.1 List of Reptiles/Amphibians Identified on the Silo Ridge Study Area and Habitat Association 4.2.1 Breeding Bird Survey Days	.11 .14 .18	
Tabl Tabl Tabl Tabl	2.2.1 Bog Turtle Field Days 3.1.1 Reptile and Amphibian Field Days 3.3.1 List of Reptiles/Amphibians Identified on the Silo Ridge Study Area and Habitat Association 4.2.1 Breeding Bird Survey Days 6.0.1 Mammalian Species Observed	.11 .14 .18	
Tabl Tabl Tabl Appe	2.2.1 Bog Turtle Field Days 3.1.1 Reptile and Amphibian Field Days 3.3.1 List of Reptiles/Amphibians Identified on the Silo Ridge Study Area and Habitat Association 4.2.1 Breeding Bird Survey Days 6.0.1 Mammalian Species Observed LIST OF APPENDICES	.11 .14 .18	
Tabl Tabl Tabl Appe	2.2.1 Bog Turtle Field Days 3.1.1 Reptile and Amphibian Field Days 3.3.1 List of Reptiles/Amphibians Identified on the Silo Ridge Study Area and Habitat Association 4.2.1 Breeding Bird Survey Days 6.0.1 Mammalian Species Observed LIST OF APPENDICES andix A: Resumes	.11 .14 .18	
Tabl Tabl Tabl Appe	2.2.1 Bog Turtle Field Days 3.1.1 Reptile and Amphibian Field Days 3.3.1 List of Reptiles/Amphibians Identified on the Silo Ridge Study Area and Habitat Association 4.2.1 Breeding Bird Survey Days 6.0.1 Mammalian Species Observed LIST OF APPENDICES Indix A: Resumes Indix B: Bird Species List	.11 .14 .18	
Tabl Tabl Tabl Appe	2.2.1 Bog Turtle Field Days 3.1.1 Reptile and Amphibian Field Days 3.3.1 List of Reptiles/Amphibians Identified on the Silo Ridge Study Area and Habitat Association 4.2.1 Breeding Bird Survey Days 6.0.1 Mammalian Species Observed LIST OF APPENDICES INDICATE AND APPENDIC	.11 .14 .18	
Tabl Tabl Tabl Appe	2.2.1 Bog Turtle Field Days 3.1.1 Reptile and Amphibian Field Days 3.3.1 List of Reptiles/Amphibians Identified on the Silo Ridge Study Area and Habitat Association 4.2.1 Breeding Bird Survey Days 6.0.1 Mammalian Species Observed LIST OF APPENDICES Indix A: Resumes Indix B: Bird Species List Indix C Flora Species List Indix C Correspondence	.11 .14 .18	

1.0 INTRODUCTION

This Supplemental Ecological Assessment (SEA) Report was completed by The Chazen Companies (TCC) for the Higher Ground Country Club Management Co, LLC. as part of the environmental review process pertaining to the proposed development within the +/-670 acre Silo Ridge Resort Community. The activities proposed include the construction of single-family homes, townhomes, a resort hotel, banquet space, restaurants, conference space, and a spa and wellness center. The following sections of this report describe the methodologies used in the Assessment and provide a detailed description of the site and ecological resources present at the project area.

The project area consists of +/-670 acres situated on the west side of New York State Route 22, in the Town of Amenia, Dutchess County, New York (herein referred to as the Property). Figure 1.0-1, "Site Location Map," illustrates the Property on the USGS Amenia, NY (1958, photorevised 1984) Topographic Quadrangle.

The Property is currently a 128-acre golf course with a country club along with several maintenance buildings. Several open fields are located in the northwestern and southern portions of the Property. The western and northern portions of the Property consist largely of hardwood forests in varying stages of succession. NYSDEC wetland AM-15 is located in the southeast-central portion of the Property.

The proposed Traditional Neighborhood Alternative development, including the golf course redesign and the proposed development, will total approximately 248 acres. Of the 248 acres, 128 acres includes the existing golf course and 82 acres of proposed development will be within existing past impact areas (i.e., old agriculture fields, quarry areas, etc). Only 38 acres of natural habitat will be disturbed. Approximately 422 of the 670 acres of the Silo Ridge Property, located primarily within the upper slope and ridge line in the western portion of the property, will remain undeveloped.

1.1 Existing Flora Communities

There are eleven ecological communities located within the +/- 670 acre property. Below is a brief description of these communities as described within the *Ecological Communities of New York*¹. Figure 1.1-1, "Vegetative Cover Map," shows the location of the vegetative communities on-site.

¹ Edinger, G.J., D.J. Evans, S. Gebauer, T.G. Howard, D.M. Hunt, and A.M. Olivero (editors). 2002. Ecological Communities of New York State. Second Edition. A revised and expanded edition of Carol Reschke's Ecological Communities of New York State. (Draft for review). New York Natural Heritage Program, New York State Department of Environmental Conservation, Albany, NY.136 pgs.

⁵ U.S. Fish and Wildlife Service. 2001. Bog Turtle (*Clemmys muhlenbergii*), Northern Population, Recovery Plan. Hadley, Massachusetts. 103 pp.

<u>Successional southern hardwood forest</u> - This community is established in the northern and central portions of the property. This community type occupies approximately 15% of the Property. As described by Edinger et al., this community is comprised of a hardwood or mixed forest that occurs on sites that have been cleared for farming, logging or otherwise disturbed. Species found within this community on the property include sugar maple (Acer saccharum), red maple (Acer rubrum), red oak (Quercus rubra), white oak (Quercus alba), tartarian honeysuckle (Lonicera tatarica), multiflora rose (Rosa multiflora), garlic mustard (Alliaria petiolata), rue-anemone (Thalictrum thalictroides), and false Solomon's seal (*Maianthemum racemosum*). The trees in this community varied in size based upon location, but were generally between 10-18 inches in diameter at breast height (dbh). Several large trees (primarily oaks) with dbh as great as 50 inches were observed in the south-central portion of the Property north of Wetland L. A cluster of shagbark hickories (Carya ovata), a common roost tree for various bat species, were noted on the eastern edge of the golf course above the southwest bank sloping to wetland L. This area is noted on Figure 1.1-1.

Beech-maple mesic forest – This community type is a hardwood forest with sugar maple and beech present as codominants. This is a broadly defined community type with several regional and soil influenced variants. These forests occur on moist, well-drained, usually acid soils. This forest community dominates the western portion of the property along the east facing slopes. A small patch of this community is located to the north of the existing clubhouse. This community type occupies approximately 30% of the Property. Vegetation within this community within the property includes sugar maple, paper birch (*Betula papyrifera*), American beech (*Fagus grandifolia*), red oak, red trillium (*Trillium erectum*), Dutchman's breeches (*Dicentra cucullaria*), wild columbine (*Aquilegia canadensis*), and northern maidenhair (*Adiantum pedutum*). The majority of the trees in this forested community had a dbh between 12 and 18 inches.

Stream P (as designated in the Wetland Delineation Report) is a groundwater seep area that is located adjacent to the golf course in the southwestern portion of the property. The intermittent stream starts near the base of the ridge and flows to the east through man-made ditches and culverts through the golf course towards wetland L. The stream only flows during wet periods when the ground water table is high. The upper portion of this stream possesses good habitat primarily for amphibians due to high banks and surrounding shade trees to keep the area cool and damp. Mature forest is located around this seep.

<u>Chestnut oak forest</u> – This community is a hardwood forest that is located on the top of the ridge in the western portion of the Property. It occupies approximately 10% of the Property. These forests are typically well-drained sites in glaciated portions of the Appalachians and on the coastal plains. Dominant vegetation that

characterize this community within the Property includes chestnut oaks (*Quercus montana*), and red and white oaks in the canopy layer. The trees in this forested community were between 12 and 18 inches dbh. The subcanopy layer is dominated by mountain laurel (*Kalmia latifolia*) and low bush blueberry (*Vaccinium angustifolium*).

<u>Shallow emergent marsh</u> – This community consists of a marsh meadow that occurs on mineral soils or deep muck soils that generally are permanently saturated and seasonally flooded. This marsh is better drained than a deep emergent marsh; water depths may range from approximately six inches to three feet during flood stages, but the water level usually drops by mid to late summer and the substrate becomes exposed during an average year.

This community is located in several small areas within the golf course in the south-central portion of the property and within parts of NYSDEC wetland AM-15 on the eastern portion of the property. These areas were saturated or inundated at the time of the observation. This community type occupies less than 5% of the Property. Vegetation found within these wetlands includes broadleaf cattail (*Typha latifolia*), purple loosestrife (*Lythrum salicaria*), skunk cabbage (*Symplocarpus foetidus*) and common duckweed (*Lemna minor*).

Red maple swamp – This community is a hardwood swamp that occurs in poorly drained depressions, usually on inorganic soils. This community is located in several areas within the property including along Cascade Brook, and in the northern and central portions of the property associated with several intermittent streams. It occupies less than 5% of the Property. Saturation and shallow inundation is common in this area. Vegetation found within this community on the property includes red maple, eastern cottonwood (*Populus deltoides*), red osier dogwood (*Cornus sericea*), silky dogwood (*Cornus amomum*), skunk cabbage, and marsh fern (*Thelypteris palustris*). The trees within this community are approximately 6-12 inches dbh.

Shrub swamp – This community is an inland wetland dominated by tall shrubs that occurs along the shores of a lake or river, in a wet depression or valley not associated with lakes, or as a transitional zone between a marsh, fen, or bog and a swamp or upland community. This community is located along the western edge of the NYSDEC wetland on the eastern portion of the site. It occupies less than 5% of the Property. This community was saturated at the time of the observation. Vegetation within this community includes tartarian honeysuckle, silky dogwood, red osier dogwood, marsh fern, and skunk cabbage.

<u>Highbush blueberry bog thicket</u> – This community is an ombrotrophic (rain-fed) or weakly minerotrophic (groundwater-fed) peatland dominated by tall, deciduous,

ericaceous shrubs (shrubs belonging to the Heath family) and peat mosses; the water is usually nutrient-poor and acidic. The community is located near the top of the ridge in the west-central portion of the property. It occupies less than 5% of the Property. Shallow to deep inundation was observed during the site visit. Vegetation within this community includes highbush blueberry (*Vaccinium corymbosum*), mountain laurel, cinnamon fern (*Osmunda cinnamomea*), and sphagnum moss (*Sphagnum* spp.).

Common reed/purple loosestrife marsh – This community occupies much of the NYSDEC wetland as well as a wetland swale located in the northeastern portion of the property. It occupies less than 5% of the Property. This community type is a marsh that usually has been disturbed by draining, filling, etc. which reed grass and purple loosestrife have become dominant. Shallow to deep inundated pockets that exist year round were observed throughout this community type. Vegetation within these wetlands includes common reed (*Phragmites australis*), purple loosestrife, and cattail.

<u>Successional old field</u> – This community is comprised of a meadow dominated by forbs and grasses that occurs on sites that have been cleared and plowed and then abandoned. This community is located in the north and northwestern sections of the property and in the very southern portion of the site. This community occupies approximately 10% of the Property. The vegetation within this community is primarily herbaceous (e.g., 70%) and is approximately 2-3 feet tall. Vegetation within this community includes bluegrass (*Poa* spp.), panicgrass (*Panicum* spp.), red and white clover (*Trifolium pratance*, *T. repens*), and Queen Anne's lace (*Daucus carota*).

<u>Mowed lawn</u> – This community generally occurs as residential, recreational, or commercial land in which the groundcover is dominated by clipped grasses and less than 30 percent cover by trees. Ornamental and/or native shrubs may be present but usually cover less than 50 percent. For this site, the mowed community is the golf course lawns located in the central and northeastern portions of the property. This community occupies approximately 40% of the Property.



Silo Ridge Resort Community

Site Location Map

Town of Amenia, Dutchess County, New York

Source: USGS Topographic Map. 1958 (photorevised 1984). Amenia Quadrangle.

Drawn by: JFT

1 inch equals 2,000 feet

Fig. 1.0-1



Silo Ridge Resort Community

Vegetative Cover Map

Source: NYS Office of Technology 2004 Orthophoto

Town of Amenia, Dutchess County, New York

1 inch equals 1,300 feet

Figure 1.1-1

2.0 **BOG TURTLE PHASE I AND PHASE II**

2.1 **Overview**

Mr. Norbert Quenzer of Bagdon Environmental was retained by TCC to conduct Phase I and II Surveys for the federally-threatened and state-endangered bog turtle (Clemmys muhlenbergii). Mr. Quenzer is recognized by the NYSDEC and USFWS as a qualified bog turtle surveyor. According to the NYSDEC, bog turtles are known to occur in the general vicinity of the Site; however, there are no known records on the Site, or in the immediate surrounding area.

The Phase I (Habitat) Survey was conducted on April 3, 2007 by Mr. Quenzer in an approximately 3-acre area located in the north/northwestern portions of Wetland L (NYSDEC Wetland AM-15). The Survey was conducted as outlined in the United States USFWS's Bog Turtle (Clemmys muhlenbergii), Northern Population, Recovery Plan⁵ and the Guidelines for Bog Turtle Surveys (revised April 2006)⁶. The purpose of the Survey was to determine if suitable bog turtle habitat was present within the survey area.

Suitable bog turtle habitat typically consists of open emergent wetlands that lack a shade-casting canopy such as herbaceous sedge meadows and calcareous fens.7 These habitats are typically seep/spring-fed wetlands that have deep, mucky sediments and are frequently associated with streams.8 Soil types commonly associated with bog turtle habitat include: Palms muck, Carlisle muck, Sun silt loam, and Wayland silt loam.9 Water levels in these habitats vary, ranging from drier areas, to saturated surfaces, to periodically flooded conditions.

As a result of the Phase I survey, suitable habitat (i.e., designated survey area") for bog turtles was identified. Mr. Al Breisch, of the NYSDEC Endangered Species Unit and Dr. Michael Klemens, consultant for the Town of Amenia, were consulted to verify the results of the Phase I Survey and it was determined that a Phase II Survey would be necessary.

2.2 **Field Investigation**

The Phase II survey was also led by Mr. Quenzer with assistance from TCC staff including Mr. David Tompkins, Mr. Steven Finch, Mr. Jason Tourscher, Mr. David

⁶ U.S. Fish and Wildlife Service. 2006. Guidelines for Bog Turtle Surveys. 8 pp.

⁷ U.S. Fish and Wildlife Service. 2001. Bog Turtle (*Clemmys muhlenbergii*), Northern Population, Recovery Plan. Hadley, Massachusetts. 103 pp.

⁸ Ibid.

⁹ Kiviat, Erik and Gretchen Stevens. 2001 Biodiversity Assessment Manual for the Hudson River Estuary Corridor. Hudsonia LTD. Annandale, NY 12504

Griggs, and Mr. Randy Stechert. The Phase II Survey was conducted from late April through early June (see Table 2.2.1). The site was surveyed using standard techniques recommended by the USFWS.^{10,11} These include traversing the site using visual and tactile search methods. The tactile search effort was enhanced by use of small hand-held rakes that helped facilitate searching under tussocks and other vegetation. During the field surveys, general observations of other wildlife species and habitat characteristics were recorded as well as other site characteristics were noted and recorded. The surveys started at approximately 1030 hours and concluded at approximately 1530 hours, with a total of approximately 20 man-hours per field visit. A total of 83.5 search-hours were spent within the "designated survey area". Figure 2.2-1 represents the survey area of the bog turtle study. According to the USFWS's recommendations, the required search time for the Phase II Survey is 48 to 72 person hours. This is based upon a minimum of 4-6 person hours/acre of designated habitat (i.e., 3-acres onsite)/visit with 4 visits minimum. Therefore, the Phase II Survey effort exceeded the requirements set by the USFWS.

Table 2.2.1 Bog Turtle Field Days

Silo Ridge Work Field Days and Activity Sheet			
Dates	Staff	Search Hours (Person Hours)	Work Conducted
4/03/07	NQ	5	Phase I Habitat Assessment
4/24/07	Norbert Quenzer, Randy Stechert, David Tompkins, Steven Finch	6.0 x 4 = 24.0	Phase II Field Study
5/04/07	Norbert Quenzer, Randy Stechert, David Tompkins, Steven Finch	5.5 x 4 = 22	Phase II Field Study
5/10/07	Norbert Quenzer, David Griggs, Steven Finch, Jason Tourscher	5.0 x 4 = 20	Phase II Field Study
6/1/07	Norbert Quenzer, David Tompkins, Steven Finch, Jason Tourscher, Dr. Michael Klemens	3.5 x 5 = 17.5	Phase II Field Study
5, 1, 01	88.5 Total Search Hours (83.5 for Phase II Survey)		

 $^{^{10}}$ U.S. Fish and Wildlife Service. 2001. Bog Turtle (*Clemmys muhlenbergii*), Northern Population, Recovery Plan. Hadley, Massachusetts. 103 pp.

¹¹ U.S. Fish and Wildlife Service. 2006. Guidelines for Bog Turtle Surveys. 8 pp.



Silo Ridge Resort Community

Bog Turtle Surveys

Source: NYS Office of Technology 2004 Orthophoto

Town of Amenia, Dutchess County, New York

1 inch equals 1,250 feet

Fig. 2.2-1

2.3 On-site Conditions

Several different types of wetland habitat make up the long, somewhat crescent-shaped designated survey area located in Wetland L. The western section of the survey area is a red maple forested wetland dominated by an overstory of red maple and tussock sedge in the ground layer. This area contains numerous seeps which keeps this portion of the wetland partly inundated with up to several inches of water. The soils are fairly mucky between the tussock sedges, but these mucky conditions are limited to the western and southern portions of the surveyed areas.

Continuing northeast along the survey area, the wetland transitions to a shrub/scrub habitat type that is dominated by speckled alder and tussock sedge. Portions of this habitat contain emergent marsh habitat dominated by cattail and purple loosestrife. This area is where a perennial stream from the north enters Wetland L (the stream connecting Wetland K to Wetland L).

The northern portion of the survey area consists primarily of a common reed marsh, dominated by common reed, but also containing some floating mat vegetation. This area contains a fair amount of physical disturbance from past human activities. Specifically, the area has been ditched and some adjacent areas have been filled with debris. Recent beaver activity is also present in this area.

Wetland L has also been disturbed by nutrient loading and possible contamination, such as PCB's. Sources of these disturbances include storm water runoff from Route 22, golf course runoff, and contamination from an adjacent Superfund contamination site.

2.4 Findings and Conclusion

The results of the Phase I Survey indicated that an approximately 3-acre crescent-shaped area of suitable bog turtle habitat was located along the northern and western edges of Wetland L. This area consisted of areas of mucky soils, spring-fed rivulets, and open emergent/scrub shrub vegetation. Several calcareous wetlands species such as shrubby cinquefoil (*Potentilla fruiticosa*) and stonewort (*Chara* spp.) were observed within this area; however, there were no other strong calciphites present.

The vegetation outside of the crescent area consists mostly of common reed and purple loosestrife. In addition, the water levels outside of the designated survey area increase significantly. Therefore, these areas were not considered to be suitable bog turtle habitat and they were not searched during the Phase II Survey. Appendix F, "Phase I and II Bog Turtle Survey Report", provides a detailed

description of the findings of the Phase I Survey, as presented by Bagdon Environmental.

As a result of the findings during the Phase I Survey, it was determined that a Phase II Survey would be necessary. The Phase II survey was conducted on four separate days from late April to early June and no bog turtles were observed within the designated survey area. In addition, there are no records of bog turtles on the Site or in the immediate surrounding area. Other species noted during the survey are discussed below. The dominance of invasive species and highly degraded conditions in the surrounding area makes it highly unlikely that bog turtles are present at the Site. Although bog turtles were not observed during the Phase II Survey, there is still a minute chance that they could inhabit the wetland. A complete copy of the Bagdon Environmental Report is included in Appendix F.

3.0 AMPHIBIAN AND REPTILE SURVEY

3.1 Overview

A reptile and amphibian survey was conducted in the vicinity of wetlands/watercourses located throughout the golf course, and along the base and top of the ridge. The focus of the survey was to observe either by sight or sound, reptiles and amphibians associated with the existing golf course. Specific areas included wetland and stream corridors, golf ponds, and upland areas (excluding fairways and greens). Fifteen species of reptiles and amphibians were either observed or recognized by their call or sign within the site. Included in the results are ancillary species noted during the bog turtle surveys.

3.2 Field Investigation

The reptile and amphibian surveys were conducted by TCC staff from early April through late June. The dates of the surveys are presented below.

Table 3.1.1 Reptile and Amphibian Field Days

Dates	Staff	Man Hours
April 3, 2007	Finch, Stechert	12
April 19, 2007 (Night Survey)	Finch, Tourscher	10
April 24, 2007	Quenzer, Stechert, Tompkins, Finch	24
May 4, 2007	Quenzer, Stechert, Tompkins, Finch	22
May 10, 2007	Quenzer, Griggs, Finch, Tourscher	20
May 14, 2007	Finch, Griggs	14

Table 3.1.1 Reptile and Amphibian Field Days (cont.)

Dates	Staff	Man Hours
	Quenzer, Tompkins, Finch,	
June 1, 2007	Tourscher, Klemens, Phd.	17.5
June 21, 2007	Tourscher	8
Tota	Total Man Hours	
Total Site Visits		8

^{*}Total man hours does not include drive time

3.3 Methodology

The project area was randomly traversed along stream corridors, wetlands, ponds, and upland areas (excluding the fairways and greens). Observations were noted by vocal calls, sight, and egg masses. Generally, herptile species were detected and identified by visual encounter, vocalization, egg masses, larvae, and remains. Included in this study are observations that were made during other studies and interviews of golf course personnel. Figure 3.3-1 represents the areas surveyed within the Property.



Silo Ridge Resort Community

Amphibian and Reptile Surveys

Town of Amenia, Dutchess County, New York

Source: NYS Office of Technology 2004 Orthophoto

1 inch equals 1,250 feet

Fig. 3.3-1

3.4 Findings and Conclusion

Fourteen species of reptiles and amphibians were either observed or recognized by their call or sign within the site. All the amphibians and reptiles found within the property are common species found in the northeast. No endangered, threatened, or special concern species were observed within the site.

In addition, to the species listed below, a northern copperhead was reported on the golf course by ground crew on or about June 10, 2007. While this species is known to occur in the area it is not a common species in the golf course area. In addition, because the sighting was not confirmed by trained biologists, we have omitted it from the table, but mention it here for discussion purposes only.

Table 3.3.1 List of Reptiles/Amphibians Identified on the Silo Ridge Study
Area and Habitat Association

Area and Habitat Association			
Common Name	Location of Species Found		
Scientific Name			
American toad	Wetland L, 100-foot buffer area of Wetland L		
Bufo americanus			
Snapping Turtle	Wetland L, Hole 12 Tee Box		
Chelydra serpentina			
Eastern painted turtle	Wetland L, Pond Z		
Chrysemys picta picta			
Northern dusky salamander	Wetland/Stream J		
Desmognathus fuscus			
Gray Tree Frog	100-foot buffer area of Wetland L		
Hyla versicolor			
Northern water snake	Wetland L		
Nerodia sipedon			
Red-spotted newt	Wetland connection between Wetland D and		
Notophthalmus viridescens viridescens	Amenia Brook, Wetland N, Wetland U		
Redback salamander ("red and leadback"	Wetland/Stream J, Stream P		
phase) Plethodon cinereus			
Spring peeper	Wetland L, Wetland U		
Pseudacris crucifer			
Bullfrog	Wetland connection between Wetland D and		
Rana catesbeiana	Amenia Brook, Wetland N		
Green frog	Wetland connection between Wetland D and		
Rana clamitans	Amenia Brook, Wetland L, Wetland N, Wetland U		
Pickerel frog	Stream corridor between Wetland K and Wetland		
Rana palustris	L		
Wood frog	Wetland L, Wetland U		
Rana sylvatica			
Eastern garter snake	Top of Ridge, Wetland L,		
Thamnophis sirtalis sirtalis			

The survey area consists of 11 distinct ecological community types including streams, open waters, and wetlands (red maple swamps, emergent marsh, etc), beech-maple and southern successional hardwood forests, old fields, and mowed lawn areas. Some of these areas, especially adjacent to the existing golf course, show evidence of impact due to mowing, general maintenance, and previous land disturbances. Most of the streams and ponds within the golf course were altered (ditched or dredged) when the golf course was constructed. The ponds lack vegetation around the edges, leaving little or no vegetative cover. Most of the stream within the golf course also contains little or no vegetation. Other natural impacts observed were significant beaver activity within Wetland L.

The species found on-site are common species that can generally be found in a number of habitats, including degraded habitat. Numerous painted turtles were found basking within Wetland L. A large number of green frog, bullfrog tadpoles, along with red spotted newts, were found within the golf course ponds.

One night survey was conducted on April 19, 2007, to search for migrating salamanders. It was speculated that because of the numerous streams and wetlands, along with the upland "islands" within and adjacent to the golf course, there was the potential to observe salamander movement from one area to another. A total of 10 man-hours were spent traversing the golf course looking for amphibians. TCC did not observe any amphibian movement during this survey. Weather leading up to the survey night may have had a large influence on the limited amount of amphibian activity observed on this date. For the most part of early April, temperatures were very cool, averaging just above freezing most nights. The night of the survey was the warmest day/night in April at that point with a high temperature of 62° Fahrenheit and a low of 42°. Salamander migrations may have been more sporadic during the early spring days due to the unusually cool weather.

Daytime surveys of salamander counts also yielded an unexpected low count in both species diversity and individuals. Most of the streams within the study area are fairly small in size and do not possess large substrate or objects within the stream that salamanders would be under, with the exception of Amenia Brook. The streams located within the golf course layout also have been altered due to the past construction of the golf course and any prior activities which include ditching, piping, and removing vegetation from stream banks. A portion of Wetland J (that contains the best substrate) is an intermittent stream. Several northern dusky (*Desmognathus fuscus*) and northern two-lined salamanders (*Eurycea bislineata*) were found within this stream, though the numbers of individuals found were low.

Snake and turtle shells (painted and snapping turtles) were found along an old earthen berm near the southwestern edge of Wetland L along with some open

disturbance area to the north of Wetland L. These areas face the south which provides optimum sun exposure. The berm also contains sparse vegetation and a sandy soil, which makes it ideal for reptiles to lay eggs for incubation. This area is noted on Figure 1.1-1 "Vegetative Cover Map".

Although not observed, NYSDEC special concern species box turtles (*Terrapene carolina*) and wood turtles (*Clemmys insculpta*) may use some of the undisturbed areas within the property. These species are mobile and could be found along stream corridors or upland areas, especially along Amenia Brook, the northern parts of the property (north of Route 44), or along the undisturbed areas along the base of the ridge). Wood turtles have been known to be in the vicinity of the Silo Ridge property within the Amenia Brook corridor, but were not documented during the study. Spotted turtles (*Clemmys guttata*), another NYSDEC species of special concern, could occupy wetlands found on top of the ridge, particularly within Wetland U, which is a blueberry bog thicket.

Based upon the studies conducted at the site, along with numerous other site visits and interviews, no endangered, threatened, or rare federal- and/or state (ETR) species were found within the property. Letters received from USFWS and NYSDEC Natural Heritage Program regarding the presence of known ETR species indicated that bog turtles (Clemmys muhlendergii) and timber rattlesnakes (Crotalus horridus) are known to be within several miles of the site. A Phase II bog turtle study that was conducted between the months of April and May 2007 concluded that no bog turtles were found in over 85 man-hours of searching and that the habitat structure usually associated with bog turtles within the study area of Wetland L was marginal. Searches along the top of the ridge on the western side of the site conducted by Mr. Randy Stechert, a timber rattlesnake expert, concluded that the ridge line contains very little basking habitat for rattlesnakes, and that rattlesnakes most likely do not exist on the ridge (see attached letter in Appendix D). It is TCC's opinion, along with the experts hired to help conduct the Phase II bog turtle and rattlesnake studies, that no rattlesnakes or bog turtles are likely present within the property and that suitable habitat for the species mentioned above is limited and unoccupied.

The proposed impacts to the site due to earth moving and construction activities will temporarily impact the amphibian and reptile populations within the property. However, by providing wetland buffers and vegetated corridors, the remaining areas will continue to provide connectivity between habitats. Virtually none of the wetlands or streams will be impacted by the proposed development, thus most of the species found utilizing these habitats will be unaffected. Some turtle/snake egg nesting areas to the north of Wetland L will be affected by development, but other known areas will be protected within the 100-foot buffer area of Wetland L. Proposed disturbances in the upland areas will impact local terrestrial reptile and

amphibian species. However, based upon the survey findings, the species that would be lost are common species throughout New York and the loss of these species would not pose any significant impact to the overall species population in the area.

4.0 BREEDING BIRD SURVEY

4.1 Overview

To supplement earlier investigations, a breeding bird survey was conducted throughout the property. The focus of the survey was to observe, either by sight or song, birds associated with the existing golf course and proposed impact areas. As a result of this survey, seventy-nine species of birds were either observed or recognized by their call within the site during the survey.

4.2 Field Investigation

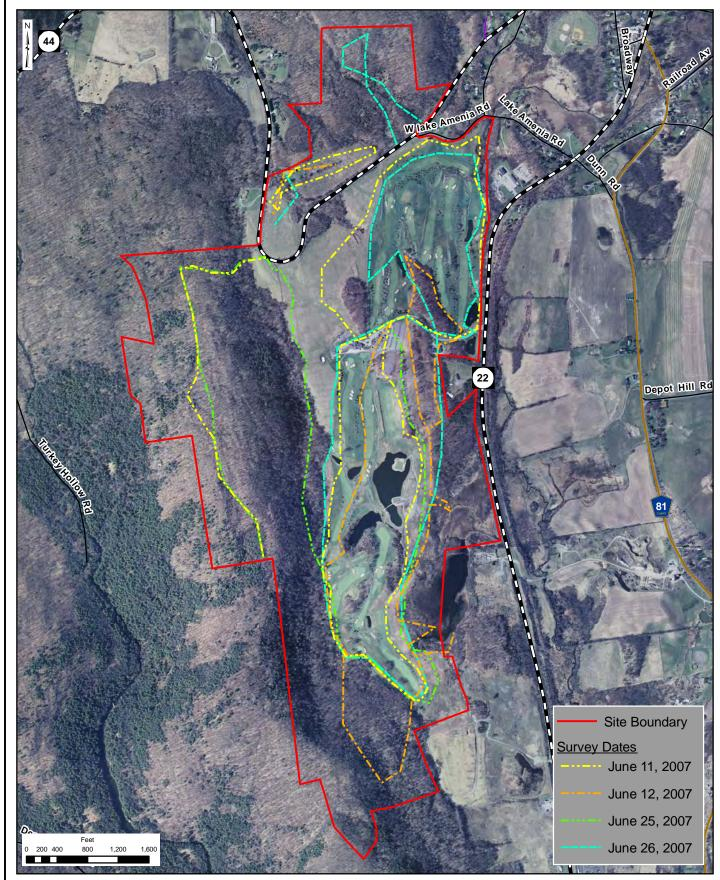
TCC retained Dr. Charles Smith of Cornell University, a renowned ornithologist in New York State, to help conduct and oversee the study. The breeding bird surveys were conducted by Dr. Smith along with TCC staff on June 11, 12, 25, and 26, 2007. Observations of birds have also been documented throughout numerous site visits starting from April of 2005 through May 2007. Table 4.2.1 Breeding Bird Survey Days presented below illustrates the days, man hours, and staff that conducted the field work in 2007.

Table 4.2.1 Breeding Bird Survey Days

Tubic 1001 Breeding Bird Survey Buys			
Silo Ridge Work Field Days and Activity Sheet			
Dates Staff Man Hours			
	Dr. Charles Smith, Steven Finch,		
6/11/07	Jason Tourscher	25.5	
	Dr. Charles Smith, Steven Finch,		
6/12/07	Jason Tourscher	18	
	Dr. Charles Smith, Dave		
6/25/07	Tompkins, Jason Tourscher	22.5	
	Dr. Charles Smith, Jason		
6/26/07	Tourscher	13	
Total Field Days	4		
		*Total man hours does	
Total Man Hours	79.0	not include drive time	

4.3 Methodology

The property has been evaluated using both randomly walked transects (which covered all areas of the site) and random point count methods. Associations between bird species and their corresponding preferred habitat types were also noted during the investigation. At least two biologists conducted four field visits to the property to conduct the breeding bird surveys. Figure 4.3-1 represents the approximate location of the survey locations within the Property.





Silo Ridge Resort Community

Breeding Bird Survey

Town of Amenia, Dutchess County, New York

Source: NYS Office of Technology 2004 Orthophoto

1 inch equals 1,250 feet

Figure 4.3-1

Drawn by: JFT

4.4 Findings and Conclusion

During the 2007 breeding bird survey, seventy-nine bird species were identified within the project boundary. Most of the birds found are species commonly found within the northeast deciduous forests. The birds found in each type of ecological communities within the property are species that are commonly associated with these habitat communities found on-site. The high species count is attributed to the size of the property and the number of community types and transition areas between each community. Appendix B, "Bird Species List" depicts the species that have been observed within the property and Appendix G, "Breeding Bird Survey Report", provides a detailed description of the findings of the Breeding Bird Survey, as presented by Dr. Charles Smith.

No endangered, threatened, or rare (ETR) species were observed within the property. Birds are highly mobile and the anticipated activities within the property should only cause only temporary disturbances to the birds. Most of the proposed open spaces which will include the ridge, some areas along the base of the ridge, open fields in the northern and southern portions of the property, the existing upland "islands", and the wetlands and watercourses within the property will still accommodate most (if not all) of the species currently utilizing the property. These proposed open spaces will still accommodate all of the existing habitat types currently existing within the property.

Two NYSDEC species of Special Concern, which include a Cooper's hawk (*Accipiter cooperii*) and a red-shouldered hawk (*Buteo lineatus*), have been observed within the property in past site visits since April of 2005. The NYSDEC defines species of Special Concern as any native species for which a welfare concern or risk of endangerment has been documented in New York State. Although these species are documented by NYSDEC, there is no special NYSDEC protection given to these species. These two species were not observed during the breeding bird surveys and most likely do not have nests within the Property. It should also be noted that these two species are not tolerant of human activity; however, following the completion of construction, these species are likely to return to the Property.

Based on the results of the breeding bird survey, species utilizing the golf course and surrounding area are fairly common in New York State, as such the proposed development will not have significant impacts to the majority of bird species on the property. Birds are highly mobile and will disperse from areas of proposed impacts during construction. No ETR species were found, thus it is likely that no ETR species will be affected by the construction activities. As a general recommendation to promote the recruitment of additional species, it is suggested that additional wildlife management opportunities, such as specific planting, construction of nest boxes, etc., be introduced into the site design, if desired.

5.0 BOTANICAL SURVEY

5.1 Overview

A botanical survey was conducted on a portion of forested area between the western edge of the existing golf course and the base of the steep ridge, with the proposed disturbance area as the primary survey area. This survey was conducted because the Town of Amenia Planning Board had recommended a review of the vegetative communities within this area and they had requested a list of species observed during the survey. There was a concern that this area, primarily a maple-beech community formed on calcareous rocks along the base of the ridge, may support rare plants.

5.2 Field Investigation

TCC biologists conducted surveys along the base of the ridge on May 15, 2007 and June, 20, 2007 within the area of proposed development. Additional plants were also recorded during the months of May and June of 2007 during other survey studies within the area. A total of 127 species were found during the surveys.

5.3 Methodology

The study area was randomly traversed, documenting all species within the study area. Plant species are identified in the field to genus and species name, whenever possible. Plants species that are not able to be identified in the field are either photographed or a sample of that plant is brought back to the office for further analysis. Also documented in the field are the overall community types, which include overall changes in habitat type, vegetative density, growth, and signs of disturbances. Figure 5.3-1 depicts the study area.



Silo Ridge Resort Community

Botanical Survey

Town of Amenia, Dutchess County, New York

Source: NYS Office of Technology 2004 Orthophoto

1 inch equals 1,250 feet

Fig. 5.3-1

5.4 Findings and Conclusions

A total of 127 plant species have been identified within the botanical survey area (243 total species documented on the entire Property). In Appendix C, a Botanical Plant Species List is presented identifying the species that were observed within the botanical study area during 2007 field visits. Most of the plants found are species commonly found within the northeast region with similar environmental conditions.

The botanical study area is forested with undulating topography from north to south along the base of the ridge. Soil appears to be very shallow and well drained as there are numerous boulders and areas of exposed bedrock on the surface. The topography dramatically increases in elevation to the west of the study area. Some areas to the west of the project area contain rock outcrops and cliff over 30-feet high. The area adjacent to the east of the study area is the existing golf course.

The northern portion of the study area is primarily a mature successional hardwood forested community with red maple swamp communities associated with Wetland/Stream J. This area is dominated by sugar maples (*Acer saccharum*), red maples (*Acer rubrum*), and gray birch (*Betula populifolia*). The trees range in size from approximately 10 to 24 inches in diameter at breast height (dbh) with occasional larger trees. The understory is dominated by spicebush (*Lindera benzoin*) and tatarian honeysuckle (*Lonicera tatarica*). The ground layer consists of garlic mustard (*Alliaria petiolata*), field pansy (*Viola bicolor*), and Christmas fern (*Polystichum acrostichoides*). This mixed community type is common in New York State. This portion of the study area does not show recent human activities, except immediately adjacent to the golf course where multiflora rose and blackberry (*Rubus* sp.) dominate.

The central portion of the study area contains more undulating topography. The community type within this section is a mature beech-maple mesic forest. This area is dominated primarily of sugar maples along with American beech (*Fagus grandifolia*), black cherry (*Prunus serotina*), and hophornbeam (*Ostrya virginiana*). The trees range in size from approximately 10 to 24 inches dbh with occasional larger trees. The understory is dominated by tatarian honeysuckle. The ground story consists primarily of garlic mustard and Christmas fern. Evidence of old stone walls was found in this area, suggesting that this area may have at one time been farmed or used for grazing.

The southern portion of the study area is a young beech-maple/successional forest community that transitions into an older successional forest at the southern end of the property. The area is dominated by sugar maples, with a mixture of beech and oaks. The trees range in size from approximately 10 to 18 inches dbh with occasional larger trees. There are patches of forested area where trees are 8-12 inches in dbh. The understory is patchy containing honeysuckle and multiflora rose. The ground story is dominated garlic mustard. The forest in this section of the study area appears to have been impacted by old logging practices, primarily selective cutting. Old logging roads are also in this area and connect directly to the golf course. It appears that people still use these old logging roads for ATV use.

No federally or state endangered or threatened plant species have been identified within the project area to date. Two plant species found within the study area, bloodroot (*Sanguinaria canadensis*) and red trillium (*Trillium erectum*) are listed by the NYSDEC, under the NYSDEC Protected Plant List, as species of exploitably vulnerable native plants. The NYSDEC defines these species of exploitably vulnerable native plants as "likely to become threatened in the near future throughout all or a significant portion of their ranges within the state if casual factors continue unchecked." Also included in this list are native ferns excluding Christmas ferns (*Polystichum acrostichoides*) listed in Table 5.4.1. The NYSDEC relies upon the property owners on the protection of these plants.

The east facing slope of the ridge is forested and contains a number of calcareous rock outcrops. These rock outcrops contain plants that are typically found only within calcareous conditions. Some of these plants observed include walking fern (Asplenium rhizophyllum), maidenhair spleenwort (Asplenium trichomanes), lyreleaved rockcress (Arabis lyrata), and wild columbine (Aquilegia canadensis). Walking fern is sparse within this region of New York and is listed, like most of the ferns of New York, as exploitably vulnerable. Because the proposed development is primarily along the base of the ridge, away from the rock outcrops, it is TCC's opinion that the proposed development will have little adverse effects to the calcareous species growing on the slope. Most of these species can also be found in other portions of the property or in adjacent properties.

6.0 OTHER FINDINGS

Mammalian species were also noted during various field visits. A total of 20 mammal species have been identified on the property. Table 4.3.2 below represents all mammals that have been found during all field visits.

Appendix B, "Floral Species List", presents a complete list of flora species within the Silo Ridge property. A total of 243 species have been documented within the property. A full botanical survey was not conducted on the entire Property. It is not anticipated that the proposed construction will have adverse effects on the overall vegetative species within the site.

Table 6.0.1 Mammalian Species Observed

Scientific Name	Common Name	Habitat
Canis latrans	Coyote (calls, scat)	BMF
Castor canadensis	Beaver (lodge, tree cut)	EM/SS
Eptesicus fuscus	Big brown bat	SSHF
Glaucomys sabrinus	Northern Flying Squirrel	SSHF
Lasiurus borealis	Red bat	SSHF
Marmota monax	Woodchuck	ML
Mephitis mephitis*	Striped skunk (egg predation)	OF
Microtus pennsylvanicus*	Meadow vole	OF
Myotis lucifugus	Little brown bat	SSHF
Napaeozapus insignis*	Woodland jumping mouse	SSHF
Odocoileus virginiana	White-tailed deer	BMF, SSHF
Ondatra zibethica*	Muskrat	P
Peromyscus leucopus*	White-footed mouse	OF
Peromyscus maniculatus*	Deer mouse	SSFH
Pipistrellus subflavus	Eastern Pipstrel	SSHF
Procyon lotor	Raccoon (tracks)	RM
Sciurus carolinensis	Eastern gray squirrel	BMF, SSHF
Sylvilagus floridanus	Eastern cottontail	SSHF
Tamias striatus	Eastern chipmunk	BMF
Ursus americanus	Black bear (scat)	BMF
Beech-Maple-mesic forest: BMF Pond: P *Additional species observed during 2	T T	vn: ML Old field: OF aal southern hardwood forest: SSHF

All species found within the property are common throughout New York State. The proposed construction areas should pose little harm to the intermediate and larger mammals as they are highly mobile. The smaller mammals, primarily mice, may be susceptible to the construction activities, although most of the open field areas where they are found will be left as open space.

7.0 CONCLUSIONS

During spring of 2007, TCC on behalf of Higher Ground Country Club Management Company, conducted various ecological surveys at the project site to provide additional documentation that was requested by the Town of Amenia Planning Board. This work was conducted by TCC staff, which was supplemented by various experts in their respective field of study. This Supplementary Ecological Report presents the findings of those studies and concludes the following:

 While the Silo Ridge Golf Course in located in a diverse, rich ecological system, the project area does not provide significant habitat for any endangered or threatened species. The Property does provide habitat for a multitude of common species routinely found in the surrounding area at abundant population levels.

- Various historical land use activities, both onsite and offsite have significantly altered the landscape. This has resulted in a distinctly disturbed habitat type in some areas of the Property. This has decreased the habitat suitability of the Property for some species.
- Areas surrounding the gold course, especially to the west, provide vast undisturbed forested habitat that support a large variety of forest dwelling species. No development is proposed in this area.
- Wetland L, a large wetland complex on the east end of the Property, which contains open water, emergent zones and forested wetland fringes, has been significantly altered by historical land use activities which have resulted in degradation of habitat quality, degradation of water quality and colonization by invasive species. This area has been determined to not contain bog turtles and to represent poor quality habitat for bog turtles.

Overall, the studies conducted in 2007, support TCC's earlier position (based on the Habitat Assessment Report) that the proposed redevelopment of the Silo Ridge golf course will not have an adverse impact on ecological resources both at the Property and in the surrounding area, especially if construction controls are in place to protect water quality, prevent erosion and sedimentation, and control invasion of exotic species. Disturbance to local population levels for many species will be temporarily experienced during construction. However, following construction and the complete re-vegetation and restoration of the golf course, significant habitat will remain in the area.

Appendix A: Resumes



DAVID TOMPKINS, CWB, PWS

Director of Ecological and Wetland Services / Senior Scientist

Education

Master of Science, Wildlife Ecology, West Virginia University, 1981 Bachelor of Arts, Environmental Science and Geography, State University of New York, Plattsburg, 1979

Professional Registration

Certified Wildlife Biologist -- The Wildlife Society Professional Wetland Scientist -- Soc. of Wetland Scientists Certified Subsurface Evaluator – NJ Dept. of Envir. Protection

Professional Experience

Mr. Tompkins has 25 years of experience conducting and managing biological and environmental investigations and providing wetland consulting services. His work has included environmental impact statements. hazardous waste remediation projects, delineations, permitting and mitigation, hazardous waste sampling analyses, biological monitoring, endangered species studies and permitting for hazardous waste and commercial development projects. He is well versed in regulatory permitting, regulatory negotiations, and Mr. Tompkins' experience also includes compensatory mitigation. projects targeted at the mitigation of impacts from surface mining, deep quarry mining, and development impacts on both aquatic and terrestrial natural ecosystems. He has worked in over 15 different states, including extensive work in New York, New Jersey, and Pennsylvania. Ecological evaluations have include field surveys, species identification and habitat assessments, vegetative cover mapping, ecosystem evaluation, assessment of impact recreational identification hunting/fishing. activities. and contaminant migration pathways to both wildlife and human food chains. Mr. Tompkins has developed biota sampling and monitoring plans for various USEPA and NYSDEC Superfund sites undergoing remediation. Additionally, he conducted numerous ecological surveys to identify resident and migratory wildlife species, including fish surveys and macro-invertebrate benthic sampling. Results of several of these studies have been presented at regional conferences. Many of these projects have included wetland and stream restoration and mitigation projects.

Recent development projects have included the assessment of impacts to various ETR species. Species of concern have included various vascular plants, eastern timber rattlesnakes, cricket frogs, Indiana bats, turtles (bog, Blanding's, spotted, box, and wood), short eared owls, northern harriers, and various migratory passerine birds. Specific tasks have included nesting evaluations, population studies, live capture and radio telemetry, habitat assessments, and habitat management.

Representative Projects

Hazardous Site Investigation

Stream Assessments, Syracuse, Watertown, German Flats, Chazy, NY

Using either the Hilsenhoff Biotic Index or The Rapid Bioassessment Protocols established by USEPA and various state agencies, stream assessments were conducted at a variety of sites in support of ongoing remedial investigation being conducted under the NYSDEC Superfund program. These assessments included benthic sampling for macroinvertebrates (including taxonomic enumeration), fish surveys seining and electro-shocking), and habitat assessments to determine the level of impairment on a given stream from both anthropogenic sources and site contamination. Several of these studies focused on the bioaccumulation of contaminants in the food chain. In some cases, stream remediation and subsequent restoration was required and implemented. Two specific studies included the impacts of site contaminants on the reproductive potential of mink and on piscivorous birds.

<u>Lockheed Martin Corporation, Remedial Investigation, Syracuse, New York</u>

Mr. Tompkins has provided technical planning and strategy support for an ongoing site investigation and ecological risk assessment. Site contaminants included both metals and organics. Specific tasks have included site investigation, habitat assessments, receptor evaluation, toxicity evaluations, and evaluations of proposed remedial techniques. Negotiations with State and County regulators, as well as peer review, have been a key component of this project.

Kin Buc Lanfill, Edison, New Jersey

This Federal superfund site was contaminated with PCBs and organic contaminants. Project work for this site include ecological assessments, wetland delineations, biota sampling, and ecological risk assessment. Following remediation of an approximately 3 acre estuarine marsh, Mr. Tompkins co-authored and implemented a Biological Monitoring Plan



designed to evaluate the effectiveness of the remediation, that included fish and benthic organisms.

Wetland Delineation and Permitting

Moore Project, WCI/Spectrum, East Fishkill, NY

Assisted project team with the delineation and assessment of on-site wetlands, development of permit documents and mitigation plans. Project activities included extensive negotiations with USCOE for permit issuance.

The Marketplace, Wilder Balter Partners, Newburgh, NY

Project included the delineation of wetlands on a 108-acre parcel and the subsequent obtainment of a jurisdictional determination (JD). As part of the JD negotiations, approximately 4 acres were determined to be isolated pursuant to the SWANC decision.

Site Development and Permitting, Stone Industries, Ramapo, NY

As project manager and senior biologist, Mr. Tompkins provided environmental and engineering services in support of a mining permit application for an approximate 500-acre site in Ramapo, New York. Prepared various environmental impact analyses for traffic, noise, visual, ecology, archaeology and hydrogeology.

Wetland Mitigation and Mitigation Monitoring

<u>Mitigation Monitoring, Beekman Country Club, Town of</u> <u>Beekman, NY</u>

Currently managing project which involves the bi-monthly monitoring of a 1.85 acre wetland mitigation site. Project involves monitoring the reestablishment of hydrophic species, hydrology and the recolonization by wildlife species. An assessment is also performed on the impact of herbivores. A monitoring report is prepared and submitted for the USCOE annually.

<u>Wetland Mitigation Monitoring, Woodbury Premium Outlets, Woodbury, NY</u>

Successfully conducted and managed a 5 year program designed to document the successful establishment of a wetland community in an off-site mitigation site. The project included vegetation monitoring, hydrologic monitoring, and documentation of wildlife utilization. Annual reports were submitted to the USCOE and after 5 years the bond for the monitoring was released.

<u>Dutchess County Airport Landfill, Landfill Board of Trustees,</u> <u>Wappinger, NY</u>

Remediation efforts at this site required the delineation of wetlands and ecological resources to minimize and compensate for impacts. Subsequently, a wetland delineation was performed, permitting



documents were prepared for submittal to the USCOE and Town, which included the preparation of approximately 2 acres of compensatory wetland to be established after remediation was completed.

Habitat/Biodiversity Evaluation

<u>Bat Mist Netting, Fish Electro-Shocking, Benthic Macro-invertebrate</u> Survey, Turtle Trapping, Surface Water Sampling, Pine Plains, NY

Designed and conducted multi-phased approach at assessing baseline ecological conditions on a 2000 acre site. Specific attention was given to ETR species. Over 125 turtle trap nights resulted in over 70 individuals captured comprised of 4 species, electro-shocking identified breeding trout population, mist netting identified 4 species of resident bats, benthic and surface water sampling documented water quality conditions and impairment due to land use activities. Results were incorporated into EIS submission.

Indiana Bat Evaluations, Various Clients, Hudson Valley, NY

Supervised and performed numerous habitat evaluations for Indiana Bats focused on identifying roost and maternity trees for nesting females. Activities have also included mist netting and radio tracking. Project work is routinely reviewed by USFWS and NYSDEC staff. Also performed exit counts and roost tree identification using radio telemetry as part of Hudson Valley monitoring program.

Eastern Timber Rattlesnakes Population Study Rockland County, NY

Conducted a 4 year study identifying population levels, den and basking area locations using live capture and radio telemetry techniques. Also performed den surveys, and overall evaluation of habitat composition, structure, and suitability and potential impacts from development projects for specific dens and area wide populations. The results were used to map individual snake movements over a proposed site and determine levels of impact, determine home range sizes, and habitat preferences. Over 120 rattlesnakes were captured and eight were implanted with radio transmitters and followed for one year. Site data was used to determine home range movements and population dynamics to assess potential impacts.

General Wildlife Survey, Various Clients, New York and New Jersey

Routinely evaluate sites for identification of natural resources (wildlife and plant species) and evaluate impacts from proposed development projects. This evaluation includes site visits, historical data source review, interpolation from existing habitat conditions and known reference site conditions and species assemblages. Commonly, this work includes specific focus on migratory songbirds and reptiles and amphibians.



<u>Timber Rattlesnake Assessment, Putnam Valley Planning Board,</u> Putnam Valley, NY

As part of Town Consultant responsibilities, an assessment of historical records and existing habitat was conducted to determine if a proposed subdivision had potential for impacts to remnant timber rattlesnake populations.

Technical Advice and Training

Environmental Compliance, US Postal Service, Six Districts

Mr. Tompkins developed an environmental compliance guidebook for postmasters in six districts of the US Postal Service, including: New York, New Jersey, Maryland, Puerto Rico, and Virgin Islands. Coordinated and managed the training for the implementation of the guidebook.

Town of Wawayanda, Town Planning Board, Orange County, NY

As consultants to the Town Planning Board, all applications presented to the Planning Board were screened for wetland and ecological impacts. Either directly or by supervising staff, all wetland lines were field verified, and evaluated for permitting needs and possible mitigation. Where applicable, applicants were forwarded to NYSDEC or USCOE for permitting review. Impacts to resident wildlife was also assessed and discussed with project applicants.

Training

OSHA 40-Hour Hazardous Waste Operations

OSHA 8-Hour Supervisor

Endangered and Threatened Species of New Jersey, Cook College, NJ 2003

Freshwater Wetlands Construction Techniques, Cook College, NJ, 1993

Hydric Soils, Rutgers University, NJ, 1992

Wetland Evaluation Technique (WET II), Wetland Training Institute, MD, 1991

Professional Organizations

Association of State Wetland Managers SETAC -- North Atlantic Chapter Society of Wetland Scientists National Registry of Environmental Professionals The Wildlife Society

PUBLICATIONS AND PRESENTATIONS

Tompkins, D.B., Rattlesnake Populations in the Ramapo Mountains of Southeastern New York State. New York Chapter of the Wildlife Society, Owego, NY, Feb 23, 2007.



- Tompkins, D.B., Rapid Bioassessment Protocols: What are they? Do they work? Should we use them? New York State Wetlands Forum Annual Conference, Liverpool, NY 2002.
- Sorell, T.L. and D. B. Tompkins. A Tiered Approach to Selecting Remedial Strategies for an Urbanized Watershed with Multiple Stressors. Society of Environmental Toxicology and Chemistry, Newport, Rhode Island, April 2000.
- Sorell, T.L. and D.B. Tompkins. Evaluation of Ecological Risk in an Estuarine Marsh Post Remediation: Comparison of Field-Collected and Laboratory-Based Sediment to Tissue Bioaccumulation. Society of Environmental Toxicology and Chemistry, North Atlantic Chapter, Newport, Rhode Island, April 1996.
- Tompkins, D.B. Monitoring the Re-Establishment of Biotic Communities in a Disturbed Wetland. American Communities Working for Wetlands Conference, Washington D.C., May 1997.
- Tompkins, D.B., J.A. Gilbert, and D. M. Lebek. Development of a Material Consolidation and Waste Elimination Plan (MCWEP) for the USPS. Mid-Atlantic Industrial and Hazardous Waste Conference. Buffalo, New York. July 1996.
- Tompkins, D. B. and T.L.Sorell. Evaluation of Ecological Risk in an Estuarine Marsh Post Remediation: Evaluation of Multiple Environmental Endpoints. Society of Environmental Toxicology and Chemistry, North Atlantic Chapter, Newport, Rhode Island, April 1996.
- Tompkins, D.B., and Sorell, T.L., Development of a Biota Monitoring Program to Assess Effectiveness of Sediment Remediation. Society of Environmental Toxicology and Chemistry, North Atlantic Chapter, Plymouth Massachusetts. July1995.
- Tompkins, D.B., Wetlands: Current status and trends. Sullivan County Community College, Fallsburgh, New York. October 1990.
- Tompkins, D.B., Natural Revegetation of Abandoned Surface Mines in Northern West Virginia. M.S. Thesis, West Virginia University, Morgantown, West Virginia. pp.99, 1981.
- Tompkins, D.B., and Woehr, J.R. Influence of Habitat on the Movements and Densities of Snowshoe Hares. Transactions of the Northeast Wildlife Society, Providence, Rhode Island pp.169-175, 1979.





JASON TOURSCHER

Wetland Scientist/Biologist

Education

Master of Science, Biology, Shippensburg University, 2005

Bachelor of Science, Biology/Ecology and Environmental Biology, Shippensburg University, 2003

Professional Experience

Mr. Tourscher has over 5 years of experience conducting ecological assessments and natural resource inventories. This work has included habitat evaluations, biodiversity assessments, endangered species surveys, wetland delineations, mitigation projects, water quality monitoring, and radio telemetry monitoring of wildlife. This work has primarily been conducted throughout Pennsylvania and eastern New York.

Mr. Tourscher's area of expertise is with projects focusing on the enumeration of plant and wildlife species. He has worked on a variety of projects that have focused on state-listed wildlife and plant species. Moreover, Mr. Tourscher has conducted surveys for species such as: short-eared owls, northern harriers, marsh wrens, yellow-bellied flycatchers, Blanding's turtles, northern cricket frogs, water shrews, least shrews, timber rattlesnakes, Allegheny woodrats, and a majority of the more common wildlife and plant species of the area. These studies have incorporated techniques such as point count surveys, turtle trapping, radio telemetry, pitfall surveys, frog call surveys, and visual encounter surveys.

Representative Projects

Endangered Species Surveys, Habitat Assessment, and Water Quality Sampling, Hamlet on the Hudson, Town of Coxsackie, New York

Conducted surveys for northern harriers and short-eared owls on a project site that was approximately 500 acres in size. Point count and visual surveys were conducted to determine the presence or absence of these species. Additionally, a habitat assessment was conducted within the boundaries of the project site to identify vegetative communities, and plant and wildlife species present at the project site.



<u>Groundwater Monitoring and Water Quality Sampling, Landmark-Carvel Development, Towns of Milan and Pine Plains, New York</u>

Conducted bi-monthly groundwater monitoring of 15 monitoring wells. Water depth was measured and imputed into a database. Water quality sampling was conducted in the lake and streams within the project site. Ecological surveys including benthic sampling for macroinvertebrates and turtle trapping were conducted within the project site.

<u>Habitat Assessment, Breeding Bird Surveys, and Timber</u> <u>Rattlesnake Surveys, Woodstone Lakes Development, Town of</u> Bethel, New York

Conducted a habitat assessment on a project site that was approximately 4,550 acres in size. Ecological resources within the site were cataloged and identified by visual and auditory surveys. For each vegetative plant community, descriptive measures such as species composition/dominance, size class, height, etc. were determined.

Endangered Species Surveys, National Grid, Albany area, New

<u>York</u> Conducted endangered species surveys along utility right of ways (ROWs) in several counties surrounding the Albany area. Surveys consisted of transecting ROWs and mapping populations of blue lupine (*Lupinus perennis*), and any associated Karner blue butterflies (*Lycaeides Melissa smauelis*) or frosted elfins (*Callophrys irus*) using GPS technology.

<u>Wetland Delineation and Habitat Assessment, Amedore-Troy</u> <u>Condominiums, City of Troy, New York</u>

Conducted a habitat assessment and wetland delineation on a project site that was approximately 38 acres in size. Visual observations were used to identify plant and wildlife species. Additionally, vegetative communities were identified and mapped. The wetlands were delineated by using the three-parameter approach as described in the 1987, US Army Corps of Engineers' Wetland Delineation Manual.

<u>Mitigation Monitoring, Beekman Country Club, Town of</u> Beekman, New York

Conducted bi-monthly monitoring of an approximately 1.85 acre mitigation site. Vegetation within the entire mitigation site was identified, enumerated, and compared to the mitigation planting plan. Additionally, recruitment species were identified and enumerated. Percent cover was determined for each vegetative community, and wildlife within the mitigation site and surrounding area was identified. Groundwater levels were monitored in three monitoring wells. A monitoring report was written and submitted for the client.



Habitat Assessment and Benthic Macro-invertebrate Sampling, LCP Chemicals Superfund Site, City of Linden, New Jersey

Conducted a habitat assessment at a Superfund project site that was approximately 26 acres in size and at an approximately one acre reference site. Plant and wildlife species were identified. Freshwater and brackish vegetative communities were mapped. Sampling of macro-invertebrate species including *Uca* spp. and *Fundulus* spp. was conducted.

<u>Endangered Species Inventories, Bradford, Columbia, and Montour Counties, Pennsylvania</u>

Conducted surveys to determine the presence of state-listed species throughout multiple counties in Pennsylvania. Visual observations were used to identify vegetative communities and plant species. Point count surveys were used to detect avian species, while Sherman, pitfall, and snap traps were used to detect small mammal species. Mist netting was employed to trap bat species.

Academic Research, Mount Cydonia Ponds Natural Area, Michaux State Forest, Franklin County, New York

Conducted quadrat sampling of upland vegetation surrounding seasonal ponds. The density and composition of vegetation within the quadrats was determined. Vegetative communities surrounding the seasonal ponds were identified. Data analysis was conducted to identify any significant differences between the vegetation surrounding the seasonal ponds.

Training

OSHA 40-Hour Hazardous Waste Operations

Professional Organizations

Ecological Society of America Society of Wetland Scientist





STEVEN FINCH

Wetland Scientist/Biologist

Education

Bachelor of Technology, Wildlife Management, SUNY Cobleskill, 2000

Professional Experience

Mr. Finch has over 6 years of experience providing ecological consulting services to private and governmental clients. His experience includes ecological investigations, endangered, threatened, and rare species investigations, bat surveys, turtle trapping, wildlife management, wetland delineations and mitigations, and water quality sampling.

Recent development projects have included the assessment of impacts to ETR species. Species of concern have included vascular plants, northern cricket frogs, Indiana bats, turtles (bog, Blanding's, spotted, box, and wood), and migratory birds. Specific tasks have included nesting evaluations, mist-netting, and habitat assessments. He has also conducted numerous ecological surveys to identify resident and migratory wildlife species, including fish surveys (electoshocking) and benthic sampling in streams, lakes, and rivers.

Mr. Finch has participated in numerous ornithology studies over the years. Studies have ranged from waterfowl and game birds, to migratory shorebirds and song birds. Studies have included population counts, collar identification, species inventorying, and mist netting

Ecological Projects

LCP Chemicals Superfund Site – City of Linden, Union County, New Jersey – Ecological study of two tributaries along the Arthur Kill including inventorying vegetation, birds, mammals, reptiles and amphibians. Specialized studies involved collecting mummichugs (killifish) using minnow traps and seines and hermit crabs for sampling of heavy metals and organics.

Thylan-Berg Property – Town of Esopus, Ulster County, New York – Ecological study including studies on potential endangered, threatened, and rare species on a 50-acre parcel inventorying vegetation, birds, mammals, reptiles and amphibians. Conducted State threatened Davis' sedge surveys.



Titusville Sewer Trunk Line – City of Titusville, Dutchess County, New York – Conducted study on the State Endangered eastern narrowleaf sedge survey along proposed sewer corridor. Prepared a habitat conservation plan for the town for protection of the sedge during construction.

Hudson Heritage Ecological Study – City of Poughkeepsie, Dutchess County, New York – Ecological study including studies on potential endangered, threatened, and rare species on a 158-acre parcel inventorying vegetation, birds, mammals, reptiles and amphibians.

Silo Ridge Ecological Study – Village of Amenia, Dutchess County, New York – Ecological and wetland study including studies on potential endangered, threatened, and rare species on a 628-acre parcel inventorying vegetation, birds, mammals, reptiles and amphibians.

Vikings Industries Ecological Study – Town of New Paltz, Ulster County, New York – Ecological study including studies on potential endangered, threatened, and rare species on a 40-acre parcel inventorying vegetation, birds, mammals, reptiles and amphibians.

Migratory Bird Studies – U.S. Fish and Wildlife Service, Rainwater Basin District, Kearney, Nebraska – Conducted collar identification on geese. Estimated population counts of waterfowl and sandhill cranes on multiple waterfowl management areas throughout south-central Nebraska. Conducted whooping crane surveys by sight and sound. Conducted shorebird surveys on several management areas.

Hamlet on the Hudson - Northern Harrier and Short-eared Owl Study – Town of Coxsackie, Greene County, New York – Northern harrier and short-eared owl study on an approximately 500-acre parcel and the surrounding area. The study includes point counts of raptors using sight and sound. Owl surveys conducted by sight, callbacks, and spotlighting.

Lake Carvel – Town of Pine Plains/Milan, Dutchess County, New York – Ecological studies including Blanding's turtle trapping using round nets and Indiana bat surveys using mist nets. Conducted fish inventory of streams using electroshocking technique. Conducted stream and lake water quality, macroinvertebrate, and phytoplankton sampling.

Esopus Lake Property, Town of Esopus, Ulster County, New York – Ecological study on a 361-acre site on northern cricket frogs using sight and sound and Indiana bats using mist nets.

Bobwhite Quail and Songbird Studies – Georgia University, Waynesboro, Georgia – Bobwhite Quail Initiative Program: Conducted count studies by sight and sound of Bobwhite quail coveys and songbirds on over 20 farmland locations in eastern Georgia.



Training

29 CFR 1910.120 - 40 Hour HAZWOPER Training, Gansevoort, NY

Stream Restoration Using Natural Channel Design, Georgia Center for Continuing Education, Athens, Georgia

Applying for Jurisdictional Determinations through the USACE, Goshen, New York



NORBERT QUENZER JR.

EDUCATION

B.S., Forest Biology-Wildlife, 1979, State University of New York, College of Environmental Science and Forestry, Syracuse, NY.

A.S., Forest Management, 1977, Columbia-Greene Community College, Hudson, NY.

EMPLOYMENT HISTORY

<u>Vice President/Senior Ecologist</u> - Bagdon Environmental, Delmar, New York. January 1986 to present.

Mr. Quenzer is responsible for managing and conducting ecological and wetland studies at Bagdon Environmental. Duties include state and federal wetland delineation; mitigation and restoration plan development; permit application preparation; client/regulatory liaison; and expert testimony. As Senior Ecologist, Mr. Quenzer conducts and supervises ecological evaluations; wildlife/vegetation inventory and analysis; endangered species surveys; and habitat evaluations. Mr. Quenzer has been principal investigator and supervisor of hundreds of wetland and ecological projects during his tenure at Bagdon Environmental.

<u>Interpretive Naturalist</u> - New York State Department of Environmental Conservation, Albany, New York. 1985.

Developed and presented educational programs on the ecological, cultural and historic attributes of the New York State Forest Preserve.

<u>Environmental Biologist</u> - Jason M. Cortell and Associates, Inc., Gladstone, New Jersey. 1982 to 1985.

Primary responsibilities were wetland assessment and wildlife/vegetation inventory and analysis. Additional duties included: aquatic vegetation surveys, macroinvertebrate analysis, electrofishing, field monitoring and analysis of water quality, air quality, noise and meteorological data.

<u>Wildlife Research Assistant</u> - Cornell University, Department of Natural Resources, Highland, New York. 1980 to 1981.

Organized and directed field studies for pine vole (*Microtus pinetorum*) control project in Hudson Valley apple orchards.

Norbert Quenzer Jr. Page 2

PROFESSIONAL MEMBERSHIPS

Association of State Wetland Managers
Ecological Society of America
New York State Wetlands Forum - Chair (1994-1996) and Founding Member
Society of Wetland Scientists – Professional Certification Standards Committee
The Wildlife Society

PROFESSIONAL CERTIFICATION AND TRAINING

Certified Professional Wetland Scientist, Society of Wetland Scientists Certified Ecologist, Ecological Society of America Certified Wildlife Biologist, The Wildlife Society Certified Habitat Evaluation Procedures, U.S. Fish and Wildlife Service Federal Wetland Identification and Delineation Techniques

PROFESSIONAL LICENSES

New York State Department of Environmental Conservation

- Scientific Collectors License #LCP01-183
- Endangered Species amendment for Bog Turtles (Clemmys muhlenbergii) in Dutchess, Orange, Putnam and Westchester Counties

Charles R. Smith, Ph.D. crs6@cornell.edu Biographical Summary

Charles R. ("Charlie") Smith is a naturalist, educator, and conservationist employed by Cornell University as a Senior Research Associate for the Department of Natural Resources and as a Senior Lecturer (summers only) for Cornell's Adult University. From August 2003 until July 2004, he served as Interim Director of Natural Areas for Cornell Plantations, the arboretum, botanical garden and natural areas of the University. He also holds an Adjunct Associate Professorship in the Biodiversity, Conservation, and Policy Program, Department of Biological Sciences, State University of New York at Albany. He received his Ph.D. in wildlife ecology from Cornell University and holds a B.S. (*cum laude*) for studies in botany, zoology, geology, physical geography, and meteorology from East Tennessee State University. Dr. Smith has more than 40 years of experience in teaching, research, and conservation related to plants, terrestrial vertebrates, butterflies, and odonates of eastern North America, including first-hand familiarity at the genus or species level with more than 85% of the vertebrate fauna of eastern North America, nearly 1000 species of vascular plants, and more than 120 species of North American and Caribbean butterflies.

At Cornell, he works with graduate students in avian ecology and science-based conservation and teaches undergraduate courses in field biology, conservation of birds, and characterization of ecoregions. Charlie has been active in research and conservation related to the birds of New York State and the Northeast for nearly 25 years. Since 1992, he has coordinated the New York State Gap Analysis Project at Cornell and manages a broadly based research program in avian conservation and ecology, currently exploring applications of satellite imagery for describing relationships of birds to landscape patterns across large land areas. Since 1992, he has managed more than \$2.8 million in research grants and contracts, and directed more than 25 projects to successful completion. He is author of more than 100 technical and popular papers and book chapters relating to birds and other organisms. He contributed several species accounts and two chapters on conservation and bird habitats to the revision of *Birds of New York State*, published by Cornell University Press in 1998. Currently he is co-authoring a chapter and writing several species accounts for the *Second Atlas of Breeding Birds in New York State*, to be published by Cornell University Press in 2008. In 2005 he was invited to become Co-regional Editor for New York State for the Annual Counts of the North American Butterfly Association, published each year.

From 1977 through 1991, Dr. Smith worked for the Cornell Laboratory of Ornithology in a variety of capacities, including Acting Director, Director of Education and Information Services, and Director of Special Projects. He has served as chairman of the Northeast Working Group of the Neotropical Migratory Bird Conservation Program ("Partners in Flight"), twice as president of the New York Chapter of The Wildlife Society, and as president of the Federation of New York State Bird Clubs. He has been an advisor and collaborator on bird conservation and management issues for the U.S. Environmental Protection Agency, U.S. Geological Survey/Biological Resources Division, U.S. Fish and Wildlife Service, U.S. Forest Service, and to the Commissioners of the New York State Department of Environmental Conservation and the New York State Office of Parks, Recreation, and Historic Preservation. His studies of birds have taken him to more than 30 states and to Africa, Canada, England, Mexico, Costa Rica, Panama, Puerto Rico, Trinidad, and Ecuador (Galapagos Islands).

Charlie has been a member of the Tennessee Ornithological Society since 1963 (currently a Life Member) and the Wilson Ornithological Society (currently a Life Member) and American Ornithologists' Union since 1966. In 1994, he was named an Elective Member of the American Ornithologists' Union (the oldest professional ornithological society in the Western Hemisphere), an honor traditionally extended to less than 10% of the members of the Union, in recognition of their service to professional ornithology. In 2000, Charlie received 2 Certificates of Achievement from Patuxent Wildlife Research Center (USGS/Biological Resources Division), in recognition of 20 years of contributions and completion of more than 50 NY surveys as part of the North American Breeding Bird Survey (BBS); he has been coordinator of the BBS in NY since 1986. Over the past ten years, four Cornell students whom Charlie has helped to mentor have obtained graduate degrees from Oxford University in England; two of those students were Rhodes Scholars. His

hobbies include cooking,	, wines; studying odonates	, butterflies, ar	nd vascular plants,	and nature photography.

Resume, C.R. Smith Page 3 of 18

Résumé Charles R. Smith, Ph.D.

crs6@cornell. edu

Department of Natural Resources, Cornell University, Ithaca, NY 14853-3001

607-255-3219

CURRENT POSITIONS AND RESPONSIBILITIES:

Senior Research Associate, Department of Natural Resources, Cornell University, January 1992-present; responsibilities include teaching 3 undergraduate courses (Introductory Field Biology, Conservation of Birds, Ecoregions: Ecology and Conservation), advising undergraduate majors in Natural Resources, and advising graduate students engaged in master's and doctoral research projects in avian ecology and management; research responsibilities include conceptualization, coordination, budgeting, and administration of a variety of projects involving the New York State Department of Environmental Conservation, the U.S. Environmental Protection Agency, the U.S. Forest Service, and the U.S. Department of the Interior (Coordinator for NY Gap Analysis Project); a goal of these projects is to collect and interpret information relating to the distributions, abundances, and conservation of the birds and other terrestrial vertebrates of New York State, as part of a broadly based, integrated, interdisciplinary, landscape-scale program in avian conservation and ecology.

Interim Director, Cornell Plantations Natural Areas, May 2006 - present; responsibilities included setting priorities, determining management objectives, and directing a staff 4-6 employees and interns involved in management and conservation of more than 4000 acres of natural preserves, distributed among nearly 50 sites, ranging in size from 3 to 300+ acres; Cornell's natural areas are maintained in support of the University's education and research activities.

Senior Lecturer, Cornell's Adult University, Cornell University, January 1992 - present; responsibilities include conceptualizing and leading experiential, life-long learning activities for adults, including travel outside the United States and to locations within the United States and on the Cornell Campus; focus is upon natural history subjects, including plants, butterflies, and birds and the ecological principles and conservation challenges and opportunities they represent.

Adjunct Associate Professor, Department of Biological Sciences, State University of New York at Albany, April 2002 - present; responsibilities include providing lectures and seminars and serving on graduate student advisory committees.

PAST POSITIONS AND RESPONSIBILITIES:

Interim Director, Cornell Plantations Natural Areas, August 2003-July 2004; responsibilities included setting priorities, determining management objectives, and directing a staff 4-6 employees and interns involved in management and conservation of more than 4000 acres of natural preserves, distributed among nearly 50 sites, ranging in size from 3 to 300+ acres; Cornell's natural areas are maintained in support of the University's education and research activities.

Director, Arnot Teaching and Research Forest, June 1995 - December 1999; responsible for developing management objectives, goals, priorities, and annual budgets for a 4,075-acre working forest, producing timber and maple products and providing research, extension, and education opportunities for the Department of Natural Resources and Cornell University.

Adjunct Associate Professor, Wildlife Science, Department of Natural Resources, Cornell University, July 1988 - December 1991.

Senior Extension Associate and Director of Special Projects, Cornell Laboratory of Ornithology, January 1987 - December 1991; left this position to accept an opportunity for increased teaching and research responsibilities in a Cornell academic department (Natural Resources).

Technical Editor, *The Living Bird Quarterly*, a popularly written, serial publication of the Laboratory of Ornithology, October 1981 - December 1991.

Assistant Professor, Wildlife Science (courtesy appointment), Department of Natural Resources, Cornell University, 1979 - 1988; promoted from this position to Adjunct Associate Professor.

Resume, C.R. Smith Page 4 of 18

Acting Executive Director, Cornell Laboratory of Ornithology, December 1979 - June 1981; responsibilities included all aspects of budgetary and personnel management, and program planning, development, and implementation for the Laboratory; coordination of activities with other departments of the University and with State and Federal agencies and private organizations; during that period the Laboratory included a staff of 25 people (including 2 PhDs), with an annual operating budget of nearly \$500,000.

Extension Associate and Director for Education and Information Services, Cornell Laboratory of Ornithology. 1977-1987; a full-time administrative position with no research or undergraduate teaching responsibilities; major responsibilities included coordination of a weekly public lecture series and a weekly radio program and supervision of a correspondence course, "Seminars in Ornithology"; extension responsibilities included answering questions received by mail and telephone about birds, speaking to visitors' groups about the Laboratory, its facilities, and programs, and teaching one-week, non-credit summer courses in field ornithology for adult audiences; responsible for managing a staff of 8 people and an annual operating budget (FY 1985/86) of nearly \$400,000 (from a staff of I and an annual budget of nearly \$40,000 in FY 1977/78); moved from this position to have more time for teaching and research.

Lecturer, Department of Natural Resources, Cornell University, 1976 - 1977; responsibilities included teaching and advising undergraduates; developed and taught a sophomore level introductory field biology course, not previously taught in the Department; lectured for an introductory ecology course, "Ecological Basis for Conservation," with an undergraduate enrollment of 500 students, and 10 graduate teaching assistants assigned to the course.

ADVISORY CAPACITIES TO STATE, FEDERAL, AND NONGOVERNMENTAL ORGANIZATIONS:

Member, *Ad Hoc* Advisory Committee on Pasture Management, January 2006 - present, for USDA/Forest Service, Finger Lakes National Forest.

Member, Preserve Management Committee, Finger Lakes Land Trust, 2005 - present.

Member, Technical Advisory Subcommittee, 2003/2004 Grassland Reserve Program, for USDA/Natural Resources Conservation Service, November 2003-present.

Member, Peer Review Panel for North American Breeding Bird Survey, USGS/Biological Resources Division, 1999 - February 2000.

Scientific Advisor, New York State Breeding Bird Atlas Steering Committee (a cooperative project of the Federation of New York State Bird Clubs, the New York State Department of Environmental Conservation, and Department of Natural Resources, Cornell University), 1998 -present.

Scientific Advisor to the National Audubon Society as a member of the NY Important Bird Areas Technical Advisory Committee, April 1996 - 1998.

Scientific Advisor to the Northeastern Forest Experiment Station, U.S. Forest Service, as a member of the Ecology Committee for the Northeast Decision Model (NED, an ecosystem-based model for forest management), May 1994 - present.

Scientific Advisor to Region 5, U.S. Fish and Wildlife Service, Migratory Bird Planning Team for the Conte National Wildlife Refuge, May 1994 - present.

Scientific Advisor to The Nature Conservancy as a member of the Lake Ontario Migratory Bird Study Advisory Committee, May 1993 - June 1995.

Scientific Advisor on bird conservation to the Commissioner of the New York State Office of Parks, Recreation and Historic Preservation as a member, and Chair, of the Birdlife Advisory Committee, July 1987 - November 1994.

Scientific Advisor to the Commissioner of the New York State Department of Environmental Conservation as a member of the Freshwater Wetlands Advisory Committee, May 1988 - November 1994.

Scientific Advisor to the Commissioner of the New York State Department of Environmental Conservation and to the U.S. Fish and Wildlife Service as a member of the Advisory Committee for the Northern Montezuma Wetlands Complex of the North American Waterfowl Management Plan, January 1989 - November 1994.

Resume, C.R. Smith Page 5 of 18

Scientific Advisor on Nongame and Endangered Species Management to the Commissioner of the New York State Department of Environmental Conservation, as a member of the Return A Gift To Wildlife Advisory Committee, September 1984 - September 1993.

HONORS AND AWARDS:

5 original photographs chosen to illustrate article, "Out There – Finger Lakes National Forest," Forest Magazine, Fall 2002, pp. 25-28.

2 Certificates of Achievement from Patuxent Wildlife Research Center (USGS/Biological Resources Division), one in recognition of 20 years of contributions and a second for successful completion of 50 NY surveys as part of the North American Breeding Bird Survey, January 2000.

Selected as an Elective Member of the American Ornithologists' Union, an honor bestowed in recognition of outstanding contributions to professional ornithology, June 1994.

Recognition for Best Professional Paper Presentation at Annual Meeting of the New York Chapter of The Wildlife Society, January 1996.

Listed in Who's Who in Science and Engineering, 2nd edition, 1994/95.

COMMITTEE SERVICE FOR CORNELL:

Seminar Committee, Department of Natural Resources, 2005 - 2007

Teaching and Curriculum Committee, Department of Natural Resources, 1998 - 2002.

Graduate Admissions Committee, Graduate Field of Natural Resources, 1999 - 2001.

Cornell Plantations Natural Areas Committee, 1985 - present.

Curriculum Committee, College of Agriculture and Life Sciences, Cornell University, 2000 - 2002 (alternate member, representing the Department of Natural Resources)

OUTREACH, EXTENSION, AND PUBLIC SERVICE ACTIVITIES:

Chair, Conservation Affairs Committee, NY Chapter-The Wildlife Society, 2007- present.

Past-president, New York Chapter, The Wildlife Society, 2006-2007.

Co-regional Editor for New York State, North American Butterfly Association Annual Counts, 2005 -present.

President, New York Chapter, The Wildlife Society, 2004-2006.

President-elect, New York Chapter, The Wildlife Society, 2003-2004.

Member, Conservation Advisory Board, Town of Dryden, NY, November 2000 - present (third term).

Scientific Advisor, New York State Breeding Bird Atlas Steering Committee (a cooperative project of the NYS Ornithological Association, the New York State Department of Environmental Conservation, and Department of Natural Resources, Cornell University), 1998 -present.

Member, National Research Working Group of the Neotropical Migratory Bird Conservation Program, "Partners in Flight--Aves de Las Americas," 1991 - present.

Statewide Coordinator, New York State Breeding Bird Surveys (sponsored by USGS/Biological Resources Division Patuxent Wildlife Research Center), November 1986 - present.

Member, Executive Committee, Federation of New York State Bird Clubs, 1977 - 1998.

Faculty Fellow and Advisor to Ecology House, a Cornell Cooperative Living Unit, 1992 - 1996.

Member, Editorial Advisory Board, *The Migrant* (journal of the Tennessee Ornithological Society), September 1992 -December 1995.

Member, Board of Trustees, Central/Western New York Chapter, The Nature Conservancy, 1992 - 1995.

Resume, C.R. Smith Page 6 of 18

Member, Editorial Advisory Board, Wilson Bulletin (scientific journal of the Wilson Ornithological Society), 1992-1995.

Chairman, Northeastern Working Group of the Neotropical Migratory Bird Conservation Program, "Partners in Flight--Aves de Las Americas," 1992 - 1993.

President, New York Chapter, The Wildlife Society, 1992 - 1994.

Member and Chair of Research Subgroup of the Northeastern Working Group of the Neotropical Migratory Bird Conservation Program, "Partners in Flight," 1991 - 1992.

President-elect of New York Chapter, The Wildlife Society, 1991 - 1992.

Secretary, New York State Avian Records Committee of the Federation of New York State Bird Clubs, 1978 - 1981.

Associate Chairman, New York State Breeding Bird Atlas Steering Committee (a cooperative project of the Federation of New York State Bird Clubs, the New York State Department of Environmental Conservation, and the Cornell Laboratory of Ornithology), 1979 - 1988.

President, Federation of New York State Bird Clubs, September 1983 - October 1985.

Member, Board of Trustees, Central New York Chapter, The Nature Conservancy, October 1983 - October 1986.

Member, Editorial Advisory Committee for The Atlas of Breeding Birds in New York State, 1985 - 1988.

Chairman, North American Ornithological Atlas Committee (NORAC, April 1986 - June 1990.

Delegate to the International Council for Bird Preservation--United States Section, representing the Laboratory of Ornithology, 1981 - 1991.

SPECIAL SKILLS:

More than 40 years of experience in identification, research, teaching, and conservation related to plants ana terrestrial vertebrates of eastern North America, including first-hand familiarity, based on personal field experience, at the genus or species level, with nearly 85% of the vertebrate fauna of NY and eastern North America, nearly 20% of the 3000 species of NY vascular plants, and more than 50% of 110 or so species of NY butterflies; working knowledge of APL computer language; applied statistics and experimental design; photography and photographic darkroom techniques; field identification of vascular plants and vertebrates of eastern North America; experience in collecting, preserving, and curating vertebrate museum materials; have applied APL to develop interactive programs for analysis and simulation of animal population dynamics, primarily through the use of Leslie matrices; Federally licensed to use mist nets to capture and band birds; familiar with use of the Global Positioning System (GPS) and applications of IBM-compatible microcomputers in word processing, spreadsheets, statistical analysis and management of data, digital image processing, and geographic information systems (GIS).

PROFESSIONAL AFFILIATIONS:

American Ornithologists' Union (since 1966; Elective Member, 1994; Member Research Awards Committee, 1993 - 2000; Chair, Publicity Committee, 1994 - 1996)

Finger Lakes Native Plant Society (since 2002)

New York State Ornithological Association (since 1977)

North American Butterfly Association (since 1995)

Tennessee Ornithological Society (since 1963; Life Member)

The Lepidopterists' Society (since 2000)

The Wildlife Society (since 1979; member ad hoc Committee on Minority Affairs, 1995)

Wilson Ornithological Society (since 1966; Life Member; Chair, Audit Committee, 1993)

TECHNICAL, EXTENSION, AND POPULAR PUBLICATIONS:

Smith, C.R. In press. Acadian Flycatcher. In Second Atlas of the Breeding Birds of New York State. Cornell University Press, Ithaca, NY (scheduled for publication September 2008).

Smith, C.R. In press. Bobolink. In Second Atlas of the Breeding Birds of New York State. Cornell University

Resume, C.R. Smith Page 7 of 18

Press, Ithaca, NY (scheduled for publication September 2008).

Smith, C.R. In press. Carolina Wren. In Second Atlas of the Breeding Birds of New York State. Cornell University Press, Ithaca, NY (scheduled for publication September 2008).

Smith, C.R. In press. Clay-colored Sparrow. In Second Atlas of the Breeding Birds of New York State. Cornell University Press, Ithaca, NY (scheduled for publication September 2008).

Smith, C.R. In press. Dark-eyed Junco. In Second Atlas of the Breeding Birds of New York State. Cornell University Press, Ithaca, NY (scheduled for publication September 2008).

Smith, C.R. In press. Eastern Meadowlark. In Second Atlas of the Breeding Birds of New York State. Cornell University Press, Ithaca, NY (scheduled for publication September 2008).

Smith, C.R. In press. Eastern Screech-Owl. In Second Atlas of the Breeding Birds of New York State. Cornell University Press, Ithaca, NY (scheduled for publication September 2008).

Smith, C.R. In press. Grasshopper Sparrow. In Second Atlas of the Breeding Birds of New York State. Cornell University Press, Ithaca, NY (scheduled for publication September 2008).

Smith, C.R. In press. Horned Lark. In Second Atlas of the Breeding Birds of New York State. Cornell University Press, Ithaca, NY (scheduled for publication September 2008).

Smith, C.R. In press. Prairie Warbler. In Second Atlas of the Breeding Birds of New York State. Cornell University Press, Ithaca, NY (scheduled for publication September 2008).

Smith, C.R. In press. Vesper Sparrow. In Second Atlas of the Breeding Birds of New York State. Cornell University Press, Ithaca, NY (scheduled for publication September 2008).

Smith, C.R. In press. Worm-eating Warbler. In Second Atlas of the Breeding Birds of New York State. Cornell University Press, Ithaca, NY (scheduled for publication September 2008).

Smith, C.R. and P.L. Marks. In press. Land-use Changes and Breeding Birds. In Second Atlas of the Breeding Birds of New York State. Cornell University Press, Ithaca, NY (scheduled for publication September 2008).

Smith, C.R. In press. Wilson's Snipe in Late June in Cumberland County, Tennessee. The Migrant (peer-reviewed journal of the Tennessee Ornithological Society).

Smith, C.R. 2007. Book review: Guide to the Plant Communities of the Central Finger Lakes Region. Cornell Plantations Magazine 62(1): 24-25.

Howe, R.W., R.R. Regal, J. Hanowski, G.J. Niemi, N.P. Danz, and C.R. Smith. In press. An index of biotic condition based on bird assemblages in Great Lakes coastal wetlands. Journal of Great Lakes Research.

Price, S.J., R.W. Howe, J. Hanowski, R.R. Regal, G.J. Niemi, and C.R. Smith. In press. Are anurans of Great Lakes coastal wetlands reliable ecological indicators of environmental condition? Journal of Great Lakes Research.

Brown, D.O., K. Moss, C.R. Smith, F. R. Wesley, and N. Ostman. 2006. Sapsucker Woods and the Mundy Wildflower Garden (High-Definition DVD). Cornell Lab of Ornithology and Cornell Plantations, Ithaca, NY.

Smith, C.R. 2006. Attracting Wild Birds with Food and Water – Keeping It Simple and Safe. Cornell CyberTower Study Room, http://cybertower.cornell.edu/.

Smith, C.R. 2006. Successful Use of Artificial Nesting Structure by Dark-eyed Junco with Comments on Junco Summer Distribution in New York. Kingbird (peer-reviewed journal of the New York State Ornithological Association) 56(2): 122-125.

Resume, C.R. Smith Page 8 of 18

Smith, C.R. and C. Wolpert. 2006. Region 19: New York, p. 81-85. In 2005 Report NABA Butterfly Counts. North American Butterfly Association, , Morristown, NJ. 102 pp.

Smith, C.R. 2006. Finger Lakes National Forest, NY Butterfly Count. 2005 Report NABA Butterfly Counts, p. 82. North American Butterfly Association, Morristown, NJ. 102 pp.

Smith, C.R. 2006. Tooley Pond, NY Butterfly Count. 2005. Report NABA Butterfly Counts, p. 84. North American Butterfly Association, Morristown, NJ. 102 pp.

Smith, S.D., W.A. Brown, C.R. Smith, and M.E. Richmond. 2005. Habitat Vulnerability Assessment in the Hudson River Valley. Gap Analysis Bulletin, No. 13, 37-40.

Smith, C.R. 2005. Birds. p. 180. In P. Eisenstadt (ed), The Encyclopedia of New York State, Syracuse University Press.

Smith, C.R. 2005. Bird Watching. pp. 181-182. In P. Eisenstadt (ed), The Encyclopedia of New York State, Syracuse University Press.

Smith, C.R. 2005. Finger Lakes National Forest, NY Butterfly Count. 2004 Report NABA Butterfly Counts, p. 80. North American Butterfly Association, Morristown, NJ. 96 pp.

Smith, C.R. 2004. Finger Lakes National Forest, NY Butterfly Count. 2003 Report NABA Butterfly Counts, p. 80. North American Butterfly Association, Morristown, NJ. 100 pp.

Bissen, S., J. Gerbasi, D. Karig, E. McClenahan, I. Miller, N. Munkenbeck, B. Osadchey, C. Schutt, and C. Smith (in alphabetical order). 2003. Open Space Inventory of the Town of Dryden, Tompkins, County, NY. www.dryden.ny.us/OSI.htm

Smith, C.R. 2003. In Memorian – Sally Hoyt Spofford, 1914-2003. Kingbird 53(2): 123.

Smith, C.R. 2003. Finger Lakes National Forest, NY Butterfly Count. 2002 Report NABA Butterfly Counts, p. 79. North American Butterfly Association, Morristown, NJ. 100 pp.

Keller, J.K., M.E. Richmond, and C.R. Smith. 2002. An Explanation of Patterns of Breeding Bird Species Richness and Density Following Clearcutting in Northeastern U.S.A. Forests. Forest Ecology and Management 174(1-3): 541-564.

Smith, C.R. and M.E. Richmond. 2002. Birds of New York State. New York State Biodiversity Clearinghouse, New York State Biodiversity Project and New York State Biodiversity Institute. http://www.nybiodiversity.org/.

Smith, C.R. 2002. Finger Lakes National Forest, NY Butterfly Count. 2001 Report NABA Butterfly Counts, p. 83. North American Butterfly Association, Morristown, NJ. 100 pp.

Smith, C.R. 2002. Tooley Pond, NY Butterfly Count. 2001 Report NABA Butterfly Counts, p. 85. North American Butterfly Association, Morristown, NJ. 100 pp.

Smith, C.R., S.D. DeGloria, M.E. Richmond, S.K. Gregory, M. Laba, S.D. Smith, J.L. Braden, E.H. Fegraus, E.A. Hill, D.E. Ogurcak, and J.T. Weber. 2001. A Gap Analysis of New York NY-GAP. Final Report and Data. U.S. Geological Survey, Biological Resources Division, National Gap Analysis Office, Moscow, ID. 2-disc CD set (issued October 2001).

Smith, C.R. 2001. Finger Lakes National Forest, NY Butterfly Count. 2000 Report NABA Butterfly Counts, p. 72. North American Butterfly Association, Morristown, NJ. 90 pp.

Smith, C.R. 2001. Tooley Pond, NY Butterfly Count. 2000 Report NABA Butterfly Counts, p. 74. North American Butterfly Association, Morristown, NJ. 90 pp.

Resume, C.R. Smith Page 9 of 18

Smith, C.R., S.D. DeGloria, M.E. Richmond, S.K. Gregory, M. Laba, S.D. Smith, J. L. Braden, W.P. Brown, E.A. Hill. 2001. An Application of Gap Analysis Procedures to Facilitate Planning for Biodiversity Conservation in the Hudson River Valley, Final Report, Part 1: Gap Analysis of the Hudson River Valley and Part 2: Atlas of Predicted Ranges for Terrestrial Vertebrates in the Hudson River Valley. New York Cooperative Fish and Wildlife Research Unit, Department of Natural Resources, Cornell University, Ithaca, NY.

- Smith, C.R., S.D. DeGloria, M.E. Richmond, S.K. Gregory, M. Laba, S.D. Smith, J.L. Braden, E.H. Fegraus, E.A. Hill, D.E. Ogurcak, and J.T. Weber. 2001. The New York Gap Analysis Project Final Report. New York Cooperative Fish and Wildlife Research Unit, Cornell University, Ithaca, NY.
- Mitchell, L.R., C.R. Smith, and R.A. Malecki. 2000. Ecology of Grassland Breeding Birds in the Northeastern United States A Literature Review with Recommendations for Management. NY Cooperative Fish and Wildlife Research Unit, Department of Natural Resources, Cornell University, Ithaca, NY. 69 pp.
- Underwood, T. and C.R. Smith. 2000. New record of Brown-headed Cowbird egg burial in Blue-headed Vireo Nest. Kingbird 50(2): 139-143.
- Smith, C.R. 2000. Finger Lakes National Forest, NY Butterfly Count. NABA Fourth of July Butterfly Counts 1999 Report, p. 65. North American Butterfly Association, Morristown, NJ. 82 pp.
- O'Connor, R.J., E. Dunn, D.H. Johnson, S.L. Jones, D. Petit, K. Pollock, C.R. Smith, J.L. Trapp, E.Welling. 2000. A Programmatic Review of the North American Breeding Bird Survey: Report of a Peer Review Panel. 39 pp. http://www.pwrc.usgs.gov/bbs/bbsreview/bbsfinal.pdf.
- Smith, C.R. 1999. Applications of New York GAP Data. Gap Analysis Bulletin, No. 8, p. 57. U.S. Department of the Interior, U.S. Geological Survey, Biological Resources Division. 82 pp.
- Smith, C.R. 1999. Finger Lakes National Forest, NY Butterfly Count. NABA Fourth of July Butterfly Counts 1998 Report, p.58. North American Butterfly Association, Morristown, NJ. 74 pp.
- Hochachka, W. M., T. E. Martin, V. Artman, C. R. Smith, S. J. Hejl, D. E. Andersen, D. Curson, L. Petit, N. Mathews, T. Donovan, E. E. Klaas, P.B. Wood, J. C. Manolis, K. P. McFarland, J. V. Nichols, J. C. Bednarz, D.M. Evans, J. P. Duguay, S. Gather, J. Tewksbury. K. L. Purcell, J. Faaborg, C. B. Goguen, C. Rimmer, R. Dettmers, M. Knutson, J. A. Collazo, L. Gainer, D. Whitehead, and G. Geupel. 1999. Scale dependence in the effects of forest coverage on parasitization by brown-headed cowbirds. Studies in Avian Biology No. 18: 80-88.
- Smith, C.R. and A.M. Byrne. 1999. An Annotated Checklist for Birds of Cornell Plantations. Cornell University. Ithaca, NY. 28 pp.
- Brown, S.C. and C.R. Smith. 1998. Breeding Season Bird Use of Recently Restored Versus Natural Wetlands in New York. Journal of Wildlife Management 62(4): 1480-1491.
- Smith, C.R. 1998. Finger Lakes National Forest Butterfly Count. NABA Fourth of July Butterfly Counts 1997 Report, p.54. North American Butterfly Association, Morristown, NJ. 70 pp.
- Smith, C.R. 1998. The Role of the Federation in Conservation of New York Birds: The Past Twenty Years, pp. 42-55, in E. Levine (ed), *Bull's Birds of New York State*. Cornell University Press, Ithaca, NY. 622 pp.
- Smith, C.R. and S.K. Gregory. 1998. Bird Habitats in New York State, pp. 29-41, in E. Levine (ed), *Bull's Birds of New York State*. Cornell University Press, Ithaca, NY. 622 pp.
- Smith, C.R. 1998. Species accounts for Upland Sandpiper, American Crow, Horned Lark, Vesper Sparrow, Savannah Sparrow, Grasshopper Sparrow, Henslow's Sparrow, and Red-winged Blackbird, in E. Levine (ed), *Bull's Birds of New York State*. Cornell University Press, Ithaca, NY. 622 pp.
- Smith C.R. 1997. Book Review: The Summer Atlas of North American Birds. Prairie Naturalist 29(1): 69-70.

Resume, C.R. Smith Page 10 of 18

Smith, C.R. 1997. Use of Public Grazing Lands by Henslow's Sparrow, Grasshopper Sparrow, and Associated Grassland Species in Central New York State, pp.171-186, in P.D.Vickery and P.W. Dunwiddie (eds), Grasslands of North America: Ecology and Conservation of Native and Agricultural Landscapes. Massachusetts Audubon Society, Lincoln, MA. 297 pp.

Smith, C.R. 1997. Book Review: Sparrows and Buntings - A Guide to the Sparrows and Buntings of North America and the World. Wilson Bulletin 109(2): 355-357.

Moen, A.N., C.R. Smith, C. Krueger, and B. Bedford. 1996. Integrating Courses: Making the Commitment and Transition, pp. 181-189, in J.C. Finley and K.C. Steiner (eds.), Proceedings First Biennial Conference on University Education in Natural Resources, Pennsylvania State University.

Curtis, P.D., C.R. Smith, and W.E. Evans. 1995. Techniques for Reducing Bird Use at Nanticoke Landfill near E.A. Link Airport, Broome County, New York. Proceedings Eastern Wildlife Damage Control Conference 6: 67-68.

DeGloria, S.D. and C.R. Smith. 1995. Mapping and Visualizing Biodiversity in New York State. 15-min VHS videotape. Produced in cooperation with the Center for Theory and Simulation in Science and Engineering (National Supercomputing Facility), Cornell University, Ithaca, NY.

Oglesby, R.T. and C.R. Smith. 1995. Climate Change in the Northeast, in E.T. LaRoe, G.S. Farris, C.E. Puckett, P.D. Doran, and M.J. Mac, eds. Our Living Resources: A Report to the Nation on the Distribution, Abundance, and Health of U.S. Plants, Animals, and Ecosystems. U.S. Department of the Interior, National Biological Service, Washington, DC. 530 pp.

Kelling, S. and C. Smith. 1994. Region 3--Finger Lakes. Kingbird 44(2): 124-129.

Smith, C.R. 1994. Contributions of the Federation of New York State Bird Clubs to Bird Conservation in New York State: The Past Fifteen Years. Kingbird 44(3): 170-179.

Smith, C.R. 1994. Adirondack Birds: Models for Biological Diversity, pp. 17-20, in Looking for Answers: An Exploration of Biodiversity in the Adirondack Park. Association for the Protection of the Adirondacks, Schenectady, NY. 40 pp.

Smith, C.R. and C.K. Melin. 1994. Region 3--Finger Lakes. Kingbird 44(I): 42-47.

Smith, C.R., D.M. Pence, and R.J. O'Connor. 1993. Status of Neotropical Migratory Birds in the Northeast: A Preliminary Assessment, pp. 172-188, in D.M. Finch and P.W. Stangel (eds.), Status and Management of Neotropical Migratory Birds. Gen. Tech. Rep. RM-229. U.S. Department of Agriculture, Forest Service, Rocky Mountain Forest and Range Experiment Station, Fort Collins, CO. 422 pp.

McIlroy, D. W. and C.R. Smith. 1993. Birding in the Cayuga Lake Basin. Cornell Laboratory of Ornithology, Ithaca, NY. 116pp.

Smith, C.R. and C.K. Melin. 1993. Region 3 -- Finger Lakes. Kingbird 43(4): 318-320.

Smith, C.R. and C.K. Melin. 1993. Region 3 -- Finger Lakes. Kingbird 43(3): 224-227.

Smith, C.R. and C.K. Melin. 1993. Region 3 -- Finger Lakes. Kingbird 43(2): 127-129.

Smith, C.R. and C.K. Melin. 1993. Region 3 -- Finger Lakes. Kingbird 43(1): 46-50.

Smith, C.R. 1992. Henslow's Sparrow, in Schneider, K.J. and D.M. Pence (eds.). Migratory Nongame Birds of Management Concern in the Northeast. U.S. Fish and Wildlife Service, Region 5. Newton Comer, MA. 400 pp.

Litwin, T.S. and C.R. Smith. 1992. Factors Influencing the Decline of Neotropical Migrants in a Northeastern Forest Fragment: Isolation, Fragmentation, or Mosaic Effects? In: J.M. Hagan and D. Johnston (eds.). The Ecology and Conservation of Neotropical Migrant Landbirds. Smithsonian Institution Press, Washington, DC. 576 pp.

Resume, C.R. Smith Page 11 of 18

McIlroy, D.W. and C.R. Smith. 1992. Birds of the Cayuga Lake Basin New York Annotated Check-list. 2 pp.

Smith, D.J. and C.R. Smith. 1992. Henslow's Sparrow and Grasshopper Sparrow: A Comparison of Habitat Use on Finger Lakes National Forest, New York. Bird Observer 20(4): 187-194.

Smith, C.R. 1992. Building Partnerships for Bird Conservation: Some Examples from New York State, in D.M. Finch (ed.). Proceedings Second Annual Meeting, Neotropical Migratory Bird Conservation Program, Madison, Wisconsin, 21-23 October 1991. U.S. Forest Service, Forest Products Laboratory, Madison, WI, pp. 71-74. Melin, C.K. and C.R. Smith. 1992. Region 3 -- Finger Lakes. Kingbird 42(4): 241-243.

Melin, C.K. and C.R. Smith. 1992. Region 3 -- Finger Lakes. Kingbird 42(3): 164-168.

Melin, C.K. and C.R. Smith. 1992. Region 3 -- Finger Lakes. Kingbird 42(2): 97-100.

Melin, C.K. and C.R. Smith. 1992. Region 3 -- Finger Lakes. The Kingbird 42(1): 33-36.

Altre, J.A., C.R. Smith, and D.J. Decker. 1991. Barred Owl (*Strix varia*). New York's Wildlife Resources Series #32. Cornell Cooperative Extension, Department of Natural Resources, Cornell University, Ithaca. 6 pp.

Altre, J.A., C.R. Smith, and D.J. Decker. 1991. Red-tailed Hawk (*Buteo jamaicensis*). New York's Wildlife Resources Series #33. Cornell Cooperative Extension, Department of Natural Resources, Cornell University, Ithaca. 6 pp.

Altre, J.A., C.R. Smith, and D.J. Decker. 1991. Eastern Screech-Owl (*Otus asio*). New York's Wildlife Resources Series #34. Cornell Cooperative Extension, Department of Natural Resources, Cornell University, Ithaca. 7 pp.

Altre, J.A., C.R. Smith, and D.J. Decker. 1991. American Kestrel (*Falco sparverius*). New York's Wildlife Resources Series #, 35. Cornell Cooperative Extension, Department of Natural Resources, Cornell University, Ithaca. 8 pp.

Altre, J.A., C.R. Smith, and D.J. Decker. 1991. Peregrine Falcon (*Falco peregrinus*). New York's Wildlife Resources Series #36. Cornell Cooperative Extension, Department of Natural Resources, Cornell University, Ithaca. 9 pp.

Altre, J.A., C.R. Smith, and D.J. Decker. 1991. Great Horned Owl (Bubo virginianus). New York's Wildlife Resources Series #, 37. Cornell Cooperative Extension, Department of Natural Resources, Cornell University, Ithaca. 6 pp.

Decker, D.J., M.E. Krasny, G.R. Goff, C.R. Smith, and D.W. Gross. (eds.). 1991. *Challenges in the Conservation of Biological Resources*. Westview Press, Boulder, CO. 402 pp.

Decker, D.J., M.E. Krasny, G.R. Goff, C.R. Smith, and D.W. Gross. 1991, Preface, pp. xxi-xxiii, in Decker, D.J., M.E. Krasny, G.R. Goff, C.R. Smith, and D.W. Gross. (eds.). 1991. *Challenges in the Conservation of Biological Resources*. Westview Press, Boulder, CO.

Gross, D.W. and C.R. Smith. 1991. Section IV, Case Studies in Conservation of Biological Resources: Putting Theory and Tools to Work, Introduction. In: Decker, D.J., M.E. Krasny, G.R. Goff, C.R. Smith, and D.W. Gross. (eds.). 1991. Challenges in the Conservation of Biological Resources. Westview Press, Boulder, CO, pp. 181-182.

Smith, C.R. 1991. Chapter 29, Challenges in the Conservation of Biological Resources--An Epilogue, pp. 367-376. In: Decker, D.J., M.E. Krasny, G.R. Goff, C.R. Smith, and D.W. Gross. (eds.). *Challenges in the Conservation of Biological Resources*. Westview Press, Boulder, CO.

Decker, D.J. and C.R. Smith. 1991. Notes on New York's Wildlife: Cooper's Hawk (*Accipiter cooperii*). Sportsman 20(1): 98.

Resume, C.R. Smith Page 12 of 18

Decker, D.J. and C.R. Smith. 1991. Notes on New York's Wildlife: Peregrine Falcon (*Falco peregrinus*). Sportsman 19(8): 100.

Decker, D.J. and C.R. Smith. 1991. Notes on New York's Wildlife: Snowy Owl (*Nyctia scandiaca*). New York Sportsman 19(7): 122.

Decker, D.J. and C.R. Smith. 1991. Notes on New York's Wildlife: American Kestrel (*Falco sparverius*). New York Sportsman 19(6): 98.

Melin, C.K. and C.R. Smith. 1991. Region 3 -- Finger Lakes. Kingbird 41(2): 10 8-110. Melin, C.K. and C.R. South. 1991. Region 3 -- Finger Lakes. Kingbird 41(4): 263-265.

Melin, C.K. and C.R. Smith. 1991. Region 3 -- Finger Lakes. Kingbird 41(3): 185-188.

Melin, C.K. and C.R. Smith. 1991. Region 3 -- Finger Lakes. Kingbird 41(2): 108-110.

Smith, C.R. 1991. Partners in Conservation. The Living Bird Quarterly 10(2): 16-20.

Smith, C.R. 1991. Status of Henslow's Sparrow in the Northeastern United States. Eastern Heritage Task Force, The Nature Conservancy, Boston, MA. 25 pp.

Smith, C.R. (ed.) 1990. *Handbook for Atlasing American Breeding Birds*. Vermont Institute of Natural Science, Woodstock, VT. 70 pp. (Spanish translation available for use in Central and South America).

Smith, C.R. 1990. Two robins oceans apart. World and I, July, pp. 306-311.

Smith, C.R. 1990. Relationship of Landscape Patterns to Summer and Winter Bird Species Diversity in New York State. Final Project Report, National Fish and Wildlife Foundation. 75 pp.

Smith, C.R. and D.J. Smith. 1990. Summer Bird Species Diversity and Use of Pastures by Summer Birds of the Finger Lakes National Forest. Final Project Report, PO No. 40-1681-9-0470, U.S. Forest Service. 55 pp.

Decker, D.J. and C.R. Smith. 1990. Notes on New York's Wildlife: Barred Owl (Strix *varia*). New York Sportsman 19(5): 98.

Decker, D.J. and C.R. Smith. 1990. Notes on New York's Wildlife: Eastern Screech-Owl (*Otus asio*). New York Sportsman 19(4): 138.

Decker, D.J. and C.R. Smith. 1990. Notes on New York's Wildlife: Red-tailed Hawk (*Buteo jamaicensis*). New York Sportsman 19(3): 170.

Decker, D.J. and C.R. South. 1990. Notes on New York's Wildlife: Great Homed Owl (*Bubo virginianus*). New York Sportsman 19(2): 106.

Smith, C.R., M. Fiorella, and S.D. DeGloria. 1989. Integrated geoprocessing for analysis of species diversity and landscape patterns. Abstract. Proceedings 5th New York State GIS Conference Buffalo, NY.

Smith, C.R. 1989. Space--the final frontier for bird study. Birdscope 3(1): 6-8.

South, C.R. 1989. An Analysis of New York State Breeding Bird Surveys 1966-1985. Final Project Report, Contract No. C001667, New York State Department of Environmental Conservation. 70 pp.

Smith, C.R. 1988. Book Review--The Atlas of Wintering Birds in Britain and Ireland. Wilson Bulletin 100(3): 525-527.

Smith, C.R. 1988. American Goldfinch; pp. 496-497, in R.F. Andrle and J.R. Carroll (eds.). The Atlas of Breeding Birds in New York State. Cornell University Press, 551 pp.

Resume, C.R. Smith Page 13 of 18

Smith, C.R. 1988. Scarlet Tanager, pp. 426-427, in R.F. Andrle and J.R. Carroll (eds.). The Atlas of Breeding Birds in New York State. Cornell University Press, 551 pp.

Smith, C.R. 1988. Mourning Warbler, pp. 414-415, in R.F. Andrle and J.R. Carroll (eds.). The Atlas of Breeding Birds in New York State. Cornell University Press, 551 pp.

Smith, C.R. 1988. Yellow-throated Vireo, pp. 346-347, in: R.F. Andrle and J.R. Carroll (eds.). The Atlas of Breeding Birds in New York State. Cornell University Press, 551 pp.

Butcher, G.S. and C.R. Smith. 1986. Breeding bird atlases add zip to summer birding. American Birds 39(7): 419-428.

Silverman, B., C. Smith, R. Miller, W. Sabin, and D. Decker. 1986. Eastern Bluebird (*Sialia sialis*). New York's Wildlife Resources, No. 26, 14 pp.

Smith, C.R. 1986. Concluding remarks with a view to the future, pp. 109-113, in S.M. Sutcliffe, R.E. Bonney, Jr. and J.D. Lowe (eds.). Proceedings of the Second Northeastern Breeding Bird Atlas Conference, 192 pp.

Sutcliffe, S.M. and C.R. Smith. 1986. Book Review--The Atlas of Breeding Birds of Vermont. American Birds 39(7): 546-548.

Smith, C.R. 1985. A changing of the editorial guard. Kingbird 35(4): 252.

Smith, C.R. 1984. Birds of the Cornell Campus--changes after sixty-five years. The Cornell Plantations 40(2): 46-48.

Keller, J.K. and C.R. Smith. 1983. Birds in a patchwork landscape. Living Bird Quarterly 2(4): 20-23.

Smith, C.R. 1982. Thoughts on adequate coverage, random sampling, auxiliary data collection, and data analysis, pp. 80-89, in S.B. Laughlin (ed.). Proceedings of the Northeastern Breeding Bird Atlas Conference, 112 pp.

Smith, C.R. 1982. Seeds and shrubs: two strategies for feeding birds. Living Bird Quarterly 1(2): 12-13.

Smith, C.R. 1982. New strategies for feeding birds. New York Times. vol. 132, no. 45,497, Sunday, 14 November 1982, Sect. H, pp. 34 and 36.

Smith, C.R. and D.A. McCrimmon, Jr. 1979. The changing seasons. American Birds 33(5): 749-75 1.

Smith, C.R. 1979. A statement of the position of the Federation of New York State Bird Clubs on the management of nongame species in New York State. The Kingbird 29(1): 5-7.

Smith, C.R. 1979. Role of the amateur ornithologist in nongame programs. Proceedings of Second Northeast Nongame Working Group Conference, pp. 72-81.

Smith, C.R. 1978. The Laboratory of Ornithology at Cornell University, pp. 31-32, in D. A. McCrimmon, Jr. and A. Sprunt IV (eds.) The Amateur and North American Ornithology, Proceedings of a Conference, 80 pp.

Tate, J. and C.R. Smith. 1974. Late spring along the Blue Ridge Parkway - 1973. The Chat 38(4): 83-87.

Smith, C.R. and J.W. Coffey. 1974. Harris' Sparrow in December in Washington County. The Raven 45(31: 42-43.

Smith, C.R., J. Giles, M.E. Richmond, J. Nagel, and D.W. Yambert. 1974. The mammals of northeastern Tennessee. Journal of the Tennessee Academy of Science 49(3): 88-94.

Smith, C.R. and M.E. Richmond. 1972. Factors influencing pellet egestion and gastric pH in the bam owl. Wilson Bulletin 84(2): 179-186.

Resume, C.R. Smith Page 14 of 18

Smith, C.R. and R.W. Pearman. 1971. A survey of the pteridophytes of northeastern Tennessee. Castanea 36(3): 181-191.

Smith, C.R. 1969. Loggerhead Shrike nesting in Carter County. The Migrant 40(4): 86.

Smith, C.R. 1967. A brief preliminary study of nesting Red-winged Blackbirds. The Migrant 38(2): 25-29.

Smith, C.R. 1966-70. Quarterly contributions to "The Season," first as a regional correspondent and later as editor for the section. In each issue of The Migrant 37(4) to 41(3), published four times yearly.

PROPOSALS CURRENTLY UNDER REVIEW:

2003-2005, New York State Department of Environmental Conservation, "Breeding Bird Atlas and Habitat Fragmentation Studies for the Hudson River Valley," \$300,000 (Co-PI with M. Richmond).

2003-2005, New York State Department of Environmental Conservation, "Establishing a Basis for Conservation by Enhancing Outreach to Communities through Natural History Education," \$185,000 (Co-PI with G.Goff, K. Sullivan, L. Buck, S. Smith, and M. Richmond.).

2003-2006, National Science Foundation, "Research Experiences for Undergraduates Site: Bermudez National Park, Dominican Republic," \$300,000 (Collaborator, not Co-PI, with T. Fahey, who is PI for the proposal).

GRANTS AND CONTRACTS IN PROGRESS OR COMPLETED:

2003-2006, New York State Department of Environmental Conservation, "Wildlife Resource Monitoring," \$75,000 (Co-PI with M. Richmond).

2003-2006, U.S. Geological Survey, Biological Resources Division, "Improving Resolution and Accuracy of Vegetation Classification to Refine Habitat Characteristics Associated with Distributions and Abundances of Breeding Birds," \$150,000 (Principle Investigator)

2001-2005, U.S. Environmental Protection Agency, in cooperation with University of Minnesota - Duluth (Natural Resources Research Institute) and University of Wisconsin - Green Bay, "Development of Environmental Indicators of Condition, Integrity and Sustainability in the Great Lakes Basin," \$185,000 (Principle Investigator)

2001-2003. Hudson River Foundation, "Using Socioeconomic Variables to Quantify Habitat Vulnerability," \$244,920 (Co-PI with S. Smith, W. Brown, and M. Richmond).

2001-2003, New York State Department of Environmental Conservation, "Effects of Habitat Fragmentation on the Breeding Birds of the Hudson River Valley," \$60,000 (Co-PI with M. Richmond).

1999-2002, New York State Department of Environmental Conservation, "Breeding Bird Atlas for the Hudson River Valley," \$176,927 (Co-PI with M. Richmond).

1998-2000, U.S. Forest Service, "Monitoring Grassland Birds on Finger Lakes National Forest," \$15,000 (Principle Investigator).

1997-2001, U.S. Department of Agriculture, "Technology Applications for Wildlife Ecology and Information Management," \$25,000 (Hatch - Co-PI with A. Moen, P. Curtis, and M. Richmond)).

1996-2000, New York State Department of Environmental Conservation, "An Application of Gap Analysis Procedures to Facilitate Planning for Biodiversity Conservation in the Hudson River Valley," \$750,000 (Co-PI with S. DeGloria and M. Richmond).

1997-1998, New York State Department of Environmental Conservation, "Use of Geographic Information Systems for the New York Important Bird Areas Project," \$24,000 (Co-PI with M. Richmond).

1996-1998, University of Minnesota-Duluth and Great Lakes Protection Fund, "Forest Bird Biodiversity: Indicators

Resume, C.R. Smith Page 15 of 18

of Environmental Condition and Change in the Great Lakes Watershed," \$30,000 (Principle Investigator).

1996/97, U.S. Forest Service, "Monitoring Grassland Birds on Finger Lakes National Forest," \$3000 (Principle Investigator).

1996/97, College of Agriculture and Life Sciences, Cornell University, "Development of Instructional Materials for Introducing Global Positioning System (GPS) Concepts and Applications to Undergraduates," \$12,000. Co-PI with S. DeGloria (Soils, Crops and Atmospheric Sciences) and T. Whitlow (Floriculture and Ornamental Horticulture).

1995-1997, USGS/National Biological Service, "Application of Gap Analysis in Planning for Conservation of Biodiversity in New York State - Phase II," \$187,000 (Co-PI with S. DeGloria and M. Richmond).

1992-96, U.S. Fish and Wildlife Service and USGS/Biological Resources Division, "Application of Gap Analysis in Planning for Conservation of Biodiversity in New York State," \$595,000 (Co-PI with S. DeGloria and M. Richmond).

1992-95, U.S. Fish and Wildlife Service and National Biological Service, "Biodiversity Monitoring: Breeding Productivity and Habitat of Nongame Birds in New York State," \$95,000 (Co-PI with M. Richmond).

1992-95, U.S. Department of Agriculture Hatch Project, "Distributions of the Breeding Birds of New York State in Relation to Landscape Patterns and Agricultural Land Use," \$20,000 (Principle Investigator)

1992/93, U.S. Forest Service, "Species Diversity and Habitat Associations for the Breeding Birds of the Finger Lakes National Forest (continued)," \$15,000 (Principle Investigator).

1991-93, Broome County, New York, "An Assessment of Bird Hazards to Aircraft and Potential Mitigation Measures for Edwin A. Link Field and the Nanticoke Sanitary landfill, Broome County, New York," \$51,385 (Co-PI with Paul Curtis).

1990/91, U.S. Forest Service, "Species Diversity and Habitat Associations for the Breeding Birds of the Finger Lakes National Forest (continued)," \$11,995 (Principle Investigator).

1990/91, New York State Department of Environmental Conservation and U.S. Fish and Wildlife Service, "An Evaluation of Piping Plover (*Charadrius melodus*) Nest Success, Habitat Selection, and Management Needs on Long Island, NY," \$32,083 (Principle Investigator).

1989/90, U.S. Forest Service, "Species Diversity and Habitat Associations for the Breeding Birds of the Finger Lakes National Forest," \$6,000 (Principle Investigator).

1988/89, National Fish and Wildlife Foundation, "Relationship of Landscape Patterns to Summer and Species Diversity in New York State," \$30,000 (Principle Investigator).

1988/89, New York State Department of Environmental Conservation and U.S. Fish and Wildlife Service, "An Evaluation of Piping Plover (*Charadrius melodus*) Nest Success, Habitat Selection, and Management Needs on Long Island, NY," \$18,105 (Principle Investigator).

1988/91, U.S. Department of Agriculture Hatch Project, "Distributions of the Breeding Birds of New York State in Relation to Landscape Patterns and Agricultural Land Use." \$12,000 (Principle Investigator).

1987/88, New York State Department of Environmental Conservation, "Population Trends Analysis of the Breeding Birds of New York State," \$22,000 (Principle Investigator).

1987/88, New York State Department of Environmental Conservation, "Breeding Bird Atlas Publication Project Extension," \$24,000 (Principle Investigator).

1986/87, New York State Department of Environmental Conservation, "Breeding, Bird Atlas Publication Project," \$72,500 (Principle Investigator).

Resume, C.R. Smith Page 16 of 18

1985/86, New York State Department of Environmental Conservation, "Breeding Bird Atlas Publication Project," \$67,000 (Principle Investigator).

1984/85, New York State Department of Environmental Conservation, "Breeding Bird Atlas Field Surveys," \$15,000 (Principle Investigator).

1983/84, New York State Department of Environmental Conservation, "Breeding Bird Atlas Field Surveys," \$10,000 (Principle Investigator).

MEMBER OF THE FOLLOWING GRADUATE STUDENT ADVISORY COMMITTEES:

Cecelia Moore (Chair, Richard Fischer), Graduated-1979, Field of Science and Environmental Education, M.S. Thesis Title: "Comparison of Three Breeding Bird Census Methods in Two Successional Habitats."

Michael P. Hamilton (Chair, James P. Lassoie), Graduated-1983, Field of Natural Resources, Ph.D. Thesis Title: "A Floristic Basis for the Management of Rare Plants and Their Communities in the San Jacinto Mountains, California."

Deanna K. Dawson (Chair, Tom Gavin), Graduated-1984, Field of Natural Resources, M.S. Thesis Title: "Factors Affecting the Distribution of Ovenbirds (*Seiurus aurocapillus*) in 'Forest Islands' in Central New York."

Karl Von Berg (Chair, James P. Lassoie), Graduated-1984, Field of Natural Resources, M.S. Thesis Title: "Wildlife Cavity Trees and Avian Foraging Trees in a Hardwood Forest: Their Characteristics and Economic Impact on Timber Production."

Anita M. Gabalski (Chair, Richard Fischer), Graduated-1986, Field of Science and Environmental Education, Thesis Title: "New York State Parks and Historic Sites Avifaunal Study."

Thomas S. Litwin (Chair, Richard Fischer), Graduated- 1986, Field of Science and Environmental Education, Ph.D. Thesis Title: "Factors Affecting Avian Diversity in a Northeastern Woodlot."

Mark S. Lindberg (Chair, Richard Malecki), Graduated-1991, Field of Natural Resources, M.S. Thesis Topic: "Ecology of a Non-migratory Population of the Canada Goose (*Branta canadensis*) in Northwestern Pennsylvania."

Robert Houston (Chair, Richard Malecki), Graduated-1992, Field of Natural Resources, M.S. Thesis Topic: "Nesting Biology of Dabbling Ducks (Tribe Anatini) in Bottomland Hardwoods in Western New York."

Kenneth Kudrak (Chair, Naomi Altman), Graduated-1992, Field of Statistics and Biometry, M.S. Thesis Topic: "Mathematical Modeling of Habitat Use by Piping Plover on Long Island During the Breeding Season."

Heather Robertson (Chair, Robert Cook), Graduated-1992, Field of Ecology and Evolutionary Biology, Ph.D. Thesis Topic: "A Life History Approach to the Study of Plant Species Rarity: *Gentianopsis crinita* in New York State."

Jeffrey V. Wells (Chair, Aaron Moen), Graduated-1992, Field of Natural Resources. M. S. Thesis Topic: "Feasibility and Usefulness of Reanalysis of an Historic Ruffed Grouse (*Bonasa umbellus*) Database."

Hsiao-Wei Yuan (Chair, Tom Gavin), Graduated-1993, Field of Natural Resources, Ph.D. Thesis Topic: "Demography, Dispersal, and Population Structure of Common Terns (*Sterna hirundo*) at Oneida Lake, New York."

Andrew Weik (Chair, Richard Malecki), Graduated-1994, Field of Natural Resources, M.S. Thesis Topic: "Survival and habitat Use of Mallard Broods in Western New York."

Stephen Brown (Chair, Barbara Bedford), Graduated-1995, Field of Natural Resources, Ph.D. Thesis Topic: "Wetland Restoration: Factors Controlling Plant Community Response and Avifaunal Habitat Value."

Sara R. Morris (Chair, Milo Richmond), Graduated-1993, Field of Zoology, M.S. Thesis Topic: "Patterns of Stopover by Migratory Passerines on Appledore Island, Maine: An Analysis of Banding Records from 1983-199 1.

Resume, C.R. Smith Page 17 of 18

Saphida Wairimu (Chair, Milo Richmond), Graduated-1996, Field of Natural Resources, Ph.D. Thesis Topic: "Utilizing Geographic Information Systems (GIS) in the Development of White-tailed Deer Management Models."

Jeffrey V. Wells (Chair, Milo Richmond), Graduated-1996, Field of Ecology and Evolutionary Biology, Ph.D. Thesis Topic: "Dispersal, Site Fidelity, and Mortality Rates in Isolated Populations of Grassland Birds."

Sara R. Morris (Chair, Milo Richmond), Graduated-1996, Field of Zoology, Ph.D. Thesis Topic: "The Migration and Stopover Ecology of Neotropical Migrants on Appledore Island, Maine."

Rachel Mazur (Chair, Brian Underwood, SUNY-ESF), Graduated -1996, Field of Environmental and Forest Biology, SUNY/CESF, MS Thesis Topic: "Implications of Field Management for Henslow's Sparrow Habitat at Saratoga National Historical Park, New York."

Steven F. Kahl (Chair, Guy Baldassarre, SUNY-ESF), Graduated - 1998, Field of Environmental and Forest Biology, SUNY?CESF, MPS. Thesis Topic: "Human Use and Wildlife of the El Dorado Nature Preserve, a Natural Area on Eastern Lake Ontario."

Scott Boomer (Chair, Aaron Moen), Graduated - 1998, Field of Natural Resources, M.S. Thesis Topic: "Modeling Ruffed Grouse Population Dynamics with a Reconstruction Approach."

Laura Mitchell, (Chair, Richard Malecki), Graduated - 2000, Field of Natural Resources, M.S. Thesis topic: "Use of Prescribed Fire for Management of Old Fields in the Northeast."

Heather Moore, (Co-chairs, Charles Smith and Milo Richmond), Graduated - 2000, Field of Natural Resources, M.S. Thesis topic: "Nesting Biology and Population Ecology of Yellow Wagtails at Cape Romanzof, Alaska."

Socheata Lor, (Chair, Richard Malecki), Graduated 2000, Field of Natural Resources, M.S. Thesis topic: "Population Status and Breeding Biology of Marsh Birds in Western New York."

Scott Boomer (Chair, Aaron Moen), Graduated 2001, Field of Natural Resources, Ph.D. Thesis topic: "Reconstruction of Wild Turkey Populations from Harvest Information."

Brian Beachy, SUNY/Albany (Biodiversity, Conservation, and Policy Program), Graduated 2002, M.S. Thesis topic: "Effects of Invasive Woody Plants on Avian Diversity in the Albany Pine Bush."

Amielle Dewan, SUNY/Albany (Biodiversity, Conservation, and Policy Program), Graduated 2002, M.S. Thesis topic: "The Ecological Effects of Carnivore Loss on Small Mammals and Seed Predation in the Albany Pine Bush."

Ximena Garcia (Chair, David Pimentel), Graduated 2006, Field of Natural Resources, MPS Thesis Topic: "Ecological Services and Economic Benefits of Shade-grown Coffee."

CURRENT MEMBER OF THE FOLLOWING GRADUATE STUDENT ADVISORY COMMITTEES:

Amielle DeWan, (Chair, Milo Richmond), Field of Natural Resources, Ph.D. Thesis Topic: Hudson River Estuary Wildlife Monitoring.

Melissa C. Peterson (Chair, George R. Robinson), SUNY/Albany, M.S. (Biodiversity, Conservation, and Policy Program). Thesis Topic: "Twenty-year Trends in Avian Biodiversity in the Hudson River Valley Ecozone."

Benjamin Zuckerberg (Chair, William Porter), SUNY/CESF, Ph.D. Thesis Topic: "Long-term Changes in the Distributions of Breeding Birds in Response to Regional Reforestation and Climate Change in New York State."

Caroline B. Spellman (Chair, C.R. Smith), Field of Natural Resources, Ph.D. Thesis Topic: "An Evaluation of Piping Plover (*Charadrius melodus*) Nest Success, Habitat Selection, and Management Needs on Long Island, NY" (currently on extended leave for medical reasons).

REFEREE AND REVIEWER FOR THE FOLLOWING PUBLISHERS OR PUBLICATIONS:

Colonial Waterbirds

Resume, C.R. Smith Page 18 of 18

Conservation Biology

Ecological Applications

Ecology
Journal of Wildlife Management
North American Bird Bander
The Kingbird (journal of the New York State Ornithological Association)
Wilson Bulletin
Cornell University Press, Ithaca, NY
University of Tennessee Press, Knoxville, TN
University of Wisconsin Press, Madison, WI

EDUCATION:

Cornell University, Ithaca, New York Doctor of Philosophy, Thesis title: "Comparative Aggressive Behavior of the Pine Vole (*Pitymys pinetorum*) and the Meadow Vole (*Microtus pennsylvanicus*): An Information Theoretic Study with Reference to the Ecological Correlates of Microtine Sociobiology"

East Tennessee State University, Johnson City, Tennessee Bachelor of Science, *cum laude*, Major: Botany and Zoology Minor: General Sciences (physical geography, meteorology, geology, photography). Graduated with 3.5 QPA on 4.0 scale, 16 in a class of 389.

RICHARD RANDALL STECHERT

Herpetologist

Education

Ridgewood High School, Ridgewood, NJ, Graduated 1970

Employment

1999-2000 - Contract with ERS Consultants, Inc. to survey potential bog turtle (*Clemmys muhlenbergii*) habitat ca. 0.5 miles north of a known site in Orange County, New York.

1998-2000 - Annual contract with Emcon/It/The Chazen Companies (through David Tompkins, Project Manager) to survey rattlesnake dens and surrounding basking habitat, and radio track rattlesnakes on private and public land in southern Rockland County, New York.

1994-2000 - Annual Contracts with USMA Natural Resource Branch West Point, New York; NYSDEC Endangered Species Unit; and Natural Heritage Program to provide a general herpetological survey of southern New York, radio track spotted turtles (*Clemmys guttata*) and wood turtles (*Clemmys insculpta*) and research timber rattlesnakes habitat, population movements through mark/recapture and radiotelemetry, and demographics.

1995 - Second year of 3-year contract with Natural Resources Branch, United States Military Academy, West Point, New York for mark/recapture and radio telemetry study of timber rattlesnakes (*Crotalus horridus*) from West Point Border Line den, Brooks Hollow den, and Crows Nest den to determine critical habitat, home range parameters, population size estimates, causes of attrition and recovery program for West Point Border Line rattlesnake population.

Annual contract (1981 to present) with New York State Department of Environmental Conservation (NYSDEC), Delmar, New York to determine rattlesnake den locations, critical habitat, population size estimates, and threats to individual populations.

Contract with New York Natural Heritage Program (Nature Conservancy), Latham, New York to conduct field surveys for timber rattlesnakes and other endangered and threatened species in western New York, and the Lake George-Lake Champlain Valley in northeastern New York.

Contract with New Jersey Department of Environmental Protection to identify and update timber rattlesnake den locations and population size estimates in northern New Jersey.

October 31, 1995 - Courtroom consultation for The Chazen Companies, Montgomery, New York, and subsequent letters on the possible impact of a proposed mining operation to a population of timber rattlesnakes located on the Fishkill Ridge in Dutchess County, New York. Field surveys scheduled for spring of 1996

Contract with New Jersey Department of Environmental Protection to determine timber rattlesnake den locations in Picatinny Arsenal, Hibernia, New Jersey.

June 26, 1994 - Field survey of Central Hudson pipeline project in Orange County, New York for Phenix Environmental, Inc., and development of mitigation plan for rattlesnakes encountered and habitat restoration.

1993 - Contract with USMA, West Point, New York to determine den locations, critical habitat, and causes of attrition on West Point Military Reservation.

Annual contract (1981 to 1993) with Dr. William S. Brown, Associated Professor of Biology, Skidmore College, Saratoga, New York to provide lab and field assistance and instruct Dr. Brown in locating den sites, transient rocks, and summer basking habitat for rattlesnake populations in the Lake George region.

1989 to 1992 - Contract with LMS Environmental Engineers, Pearl River, New Jersey to determine den locations, summer ranges, and population size estimates of rattlesnake populations in Sterling Forest, New York.

1992 - Contract with New York Natural Heritage Program (Nature Conservancy), Latham, New York to conduct field surveys for timber rattlesnakes and other endangered and threatened species in the Mongaup River Wildlife Management Area.

August 18, 1992 - Field survey for Bob Zappalorti, Herpetological Associates, Forked River, New Jersey of the Sterling Forest, New Jersey rattlesnake den and summer basking habitat.

1992 - Contract with the New York State Museum, Albany, New York to conduct field surveys for timber rattlesnakes, bog turtles, and general reptile and amphibian populations on West Point Military Reservation.

May 8, 1991 - Field survey for Steve Hill, developer, Glen Spey, New York of the glen Spey and Rock Hill rattlesnake dens.

May 7, 1991 - Field survey for Bob Zappalorti, Herpetological Associates of the Sterling Forest, New Jersey rattlesnake den.

April 18, May 2, 1991 - Field surveys for Bob Zappalorti, Herpetological Associates of the Mt. Rushmore rattlesnake den sites in Highland Mills, New York.

October 8,1990 - Field survey for Steve Hill, Glen Spey, New York of the Glen Spey and Rock Hill rattlesnake dens.

1990, 1991 - Contract with Bob Zappalorti, Herpetological Associates, for Phenix Environmental to conduct field surveys along the Iroquois Gas Pipeline on West Mt. and near Dogtail Corners, New York, and Candlewood Lake, Connecticut.

1990 - Contract with Bob Zappalorti, Herpetological Associates, for Phenix Environmental to conduct rattlesnake surveys near the proposed Jug End development in South Egremont, Massachusetts.

1988 - Contract with Bagdon Environmental Associates, Delmar, New York to conduct a survey of the Cat Rocks rattlesnake den near Amenia, New York.

1987 - Contract with NYSDEC, Delmar, New York to survey historic northern cricket frog (*Acris crepitans*) sites to determine if populations are extirpated or extant and potential threats to extant populations.

June 10, 1987 - Consultation with Carmel McGill and Raymond Heimbuch, Clarke and Rapuano, Inc., New York, New York on the potential impact of the proposed Mt. Rushmore development to the Schunemunk Mt. Rattlesnake dens in Highland Mills, New York.

1986 - Contract with NYSDEC, Delmar, New York to survey historic bog turtle (*Clemmys muhlenbergi*) sites to ascertain which populations are still extant and potential threats to those populations.

September 15, 1985 - Field survey for New York Power Authority, March, New York along proposed transmission lines near Harvard, New York to determine possible existence of timber rattlesnake populations in the area.

August 31, 1983 - Survey for the Nature Conservancy, Eastern New York Chapter, near Cooperstown, New York to determine possible existence of timber rattlesnakes on property for sale.

Special Licenses

Annual licenses from New York State DEC, New Jersey DEP, Sterling Forest Corporation and Palisades Interstate Park Commission to conduct Endangered and Threatened Species research in New York and New Jersey.

Community Service

Volunteer for NYSDEC Endangered Species Unit and NJDEP Endangered and Non-game Species Program when not working under contract.

Volunteer field surveys done for Georgia Gopher Tortoise Council, Georgia Nature Conservancy, South Carolina Wildlife and Marine Resources, Arizona-Sonora Desert Museum.

Appendix B: Bird Species List List of Birds Identified on the Silo Ridge Study Area during the Breeding Bird Survey

	Di eeuing b	niu Sui vey				
Common Name	Location					
Scientific Name	6/11/2007	6/12/2007	6/25/2007	6/26/2007		
Cooper's Hawk ^{1,3}						
Accipiter striatus						
Red-winged Blackbird	Wetland L	Wetland L	Old field	Golf course		
Agelaius phoeniceus	(throughout)	(throughout)	Old Hold	don course		
Wood Duck	(cm o agrio ac)	Wetland L				
Aix sponsa		(southcentral)				
Mallard		Wetland L				
Anas platyrhynchos		(southwestern)				
Ruby-throated		·				
Hummingbird		Golf course				
Archilochus colubris		(Old Field)				
Great Blue Heron ³						
Ardea herodias						
Tufted Titmouse	Golf course (SSF),	SFF north of	Golf course	D 0.11		
Baeolophus bicolor	Ridge (COF)	Wetland L	(SSF)	Base of ridge		
Cedar Waxwing	Golf course	Golf course	, ,	G 10		
Bombycilla cedrorum	(Mowed lawn)	(Mowed lawn)		Golf course, house		
Canada Goose ⁴		,				
Branta canadensis	Wetland L					
Great Horned Owl ³				Golf course		
Bubo virginianus				(feather)		
Red-tail Hawk	Base of ridge	Base of ridge	Base of	Base of ridge		
Bueto jamaicensis	(north end)	(north end)	ridge	(north end)		
		,	(north end)	, ,		
Red-shouldered Hawk ^{1,3}						
Buteo lineatus						
Green Heron	Golf course	Golf course		Wetland L		
Butorides virescens	(Wetland N)	(Wetland L)				
House Finch	Golf course	Golf course	Golf course	Golf course		
Capodacus mexicanus	(Club house)					
Northern Cardinal	Base of ridge	House	Ridge	House		
Cardinalis cardinalis						
American Goldfinch	Golf course	Golf course	Old field	Golf course		
Carduelis tristis	(Mowed lawn)	(Mowed lawn)				
Purple Finch			Base of			
Carpodacus purpureus			ridge			
Turkey Vulture ⁴	Golf course	Golf course	Golf course	Golf course		
Cathartes aura	(Mowed lawn)					
Veery	Ridge	Ridge	Ridge	SSHF, Base of		
Catharus fuscescens	_			ridge		
Hermit Thrush	Ridge		Ridge			
Catharus guttatus	(HH)					
Belted Kingfisher		Wetland L		Amenia Creek		
Ceryle alcyon		(southwestern)		corridor		

Common Name		Location	<u> </u>	
Scientific Name	6/11/2007	6/12/2007	6/25/2007	6/26/2007
Chimney Swift				Old silos on north
Chaetura pelagica				end of golf course
Killdeer (and 2 eggs in	Golf course	Golf course	Golf course	Golf course
nest)	(Mowed lawn)	(Mowed lawn)	(Mowed	(Mowed lawn)
Charadrius vociferous	,		lawn)	
Northern Flicker	Base of ridge	Base of ridge	Ridge	Golf course, base
Colaptes auratus				of ridge
Eastern Wood-Pewee	Base of ridge	Ridge	Ridge	SSHF, golf course
Contopus virens		111450	Image	upland "islands",
Contopus virens				WWTP
Rock Pigeon	Golf course	Golf Course	Golf course	Golf course
Columba livia	(Silo's)	don course	don course	(flyover)
Black Vulture ^{3,4}	(SHe s)			(Hyover)
Coragyps atratus				
American Crow	Golf course	Golf course	Old field	Base of ridge,
Corvus brachyrhynchos	Gon course	Gon course	Old Held	SSHF
· ·			Tri-14	
Common Raven			Field	Field
Corvus corax	0.10			
Fish Crow ³	Golf course			
Corvus ossifragus	1 1 1 1 1 1 1 1 1 1 1 1 1 1 1 1 1 1 1 1	- 0.1	6116.11	G 10
Blue Jay	Wooded "island"	Base of ridge	Old field,	Golf course
Cyanocitta cristata	north of clubhouse		golf course	
Prairie Warbler ²	Golf course	Golf course	Shrubland	Golf course, house
Dendroica discolor	(Shrubland),	(Shrubland),		
	Old Field	Old Field		
Palm Warbler ³				
Dendroica palmarum				
Chestnut-sided Warbler	Golf course	Golf course		Base of ridge,
Dendroica pensylvanica	(Shrubland)	(Shrubland)		house, WWTP
Yellow Warbler	Golf course	Golf course		Golf course
Dendroica petechia	(OF, SSF)	(OF, SSHF)		
Pileated Woodpecker	Base of ridge		Base of	Base of ridge
Dryocopus pileatus	(SSF)		ridge	
Gray Catbird	Golf course	Golf course	Ridge, base	Golf course, base
Dumetella carolinensis	(Shrubland)	(Shrubland)	of ridge	of ridge,
Least Flycatcher	Golf course	Golf course	Golf course	SSF, Golf course
Empidonax minimus	(SSF-islands)	(SSF-islands)	(SSHF-	islands
			islands)	
Willow Flycatcher ²		Wetland L		
Empidonax traillii		(Northern)		
Common Yellowthroat	Wetland L	Wetland L	Wetland L	Base of ridge
Geothlypis trichas				
Worm-eating Warbler ²			Ridge	
Helmitheros vermivorus				
Barn Swallow	Golf course			
Hirundo rustica				
Wood Thrush ²	Golf course (SSF),	Golf course (SSF),	Ridge	Base of ridge,
Hylocichla mustelina	Ridge (BM, COF)	Ridge (BM, COF)		WWTP
Baltimore Oriole	Golf Course	Golf Course	Golf course	House
Icterus galbula	(ML, SSF)	(ML, SSF)		

Common Name		Location		
Scientific Name	6/11/2007	6/12/2007	6/25/2007	6/26/2007
Orchard Oriole		Golf course	Base of	Base of ridge
Icterus spurius		(ML-trees)	ridge	
Red-bellied Woodpecker	Base of ridge	(, , , , , , , , , , , , , , , , , , ,	Base of	
Melanerpes carolinus			ridge	
Wild Turkey				SSHF
Meleagris gallopavo				
Swamp Sparrow	Wetland L	Wetland L	Old field	Wetland L
Melospiza georgiana	(throughout)	(throughout)		
Song Sparrow	Golf course (ML),	Golf course (ML),	Old field	Golf course, base
Melospiza melodia	SOF	SOF		of ridge, house
Common Merganser ⁴	Golf course			
Mergus merganser	(parking area)			
Northern Mockingbird	Golf course			COLLE
Mimus polyglottus	(Mowed lawn)			SSHF
Black-and-White Warbler	Top of ridge	TC: -	Top of	Top of ridge,
Mniotilta varia	(COF)	Top of ridge	ridge	house, WWTP
Brown-headed Cowbird	Golf course	Golf course	014 6-14	Golf course,
Molothrus ater	(Mowed lawn)	(Mowed lawn)	Old field	WWTP
Great crested Flycatcher	Top of ridge	Top of ridge	Ridge	
Myiarchus crinitus	(COF)	. 0		
House Sparrow	Golf course	Golf course	Golf course	Golf course
Passer domesticus	(Club house)			
Indigo Bunting	Golf course (OF), OF	Golf course (OF),	Field	SSHF, House
Passerina cyanea	(N of Rt. 44)	OF (N of Rt. 44)		
Black-capped Chickadee	Golf course	Golf course	Ridge	Golf course
Poecile atricapilla	(Shrubland)	(Shrubland)		(Shrubland)
Rose-breasted Grosbeak	Forest near	Tree line north of	Ridge	House, SSF
Pheucticus ludovicianus	maintenance building	Wetland L		
Downy Woodpecker	Upland "island"	Ridge	Ridge	Stream, WWTP
Picoides pubescens	between holes 4 and			
	5			
Hairy Woodpecker			Ridge	
Picoides villosus				
Eastern Towhee	Base of ridge	Ridge	Ridge	Base of ridge, SSF
Pipilio erythrophthalmus				
Scarlet Tanager	Base of ridge	Tree line north of	Ridge	Base of ridge,
Piranga olivacea	2.10	Wetland L		House, WWTP
Blue-gray Gnatcatcher	Golf course	Golf course (SSF)		
Polioptila caerulea	(SSF)			
Common Grackle	Golf course	Golf course	Golf course	Golf course
Quiscalus quiscula	(Mowed lawn)	(Mowed lawn)		
Virginia Rail ³				
Rallus limicola	G 10	G 10		G 10
Bank Swallow	Golf course	Golf course		Golf course
Riparia riparia	(Mowed lawn)	(Mowed lawn)	G 16	G 10
Eastern Phoebe	Base of ridge	Golf course	Golf course	Golf course,
Sayornis phoebe		C 10		House
American Woodcock ²		Golf course		
Scolopax minor		(SSF)		

Common Name	Location			
Scientific Name	6/11/2007	6/12/2007	6/25/2007	6/26/2007
Ovenbird	Base of ridge, top of	Base of ridge	Ridge	House, WWTP
Seiurus aurocapillus	ridge	O		·
American Redstart	Woods south of	Woods south of	Ridge, Base	SSHF, Base of
Setophaga ruticilla	Wetland L	Wetland L	of ridge	ridge, WWTP
Eastern Bluebird	Golf course	Golf course		Golf course
Sialia sialis	(ML-trees)			
White-breasted Nuthatch		Ridge	Ridge	Ridge
Sitta carolinensis				
Yellow-bellied Sapsucker	Ridge	Ridge	Ridge	House, WWTP
Sphyrapicus varius				
Chipping Sparrow	Golf course	Golf course	Golf course	Golf course (SSF),
Spizella passerina	(SSF)	(SSF)	(SSF), Old	Old field, Base of
			field, Base	ridge
			of ridge	
Field Sparrow	Golf course (OF), OF	Golf course (OF),	Old field	SSF, House
Spizella pusilla	(N of Rt. 44)	OF (N of Rt. 44)		
European Starling	Golf course	Golf course	Golf course	Golf course
Sturnus vulgaris	(Mowed lawn)	(Mowed lawn)	(Mowed	(Mowed lawn)
			lawn)	
Tree Swallow	Golf course	Golf course (ML),		Golf course
Tachycineta bicolor	(Mowed lawn)	Wetland L		
Carolina Wren				Forest area south
Thryothorus ludovicianus				of Wetland L
Brown Thrasher				Golf course
Toxostoma rufum				
House Wren	Residential lot	Residential lot		House
Troglodytes aedon	(Bird house)	(Bird house)		- 10
American Robin	Golf course	Golf course	Ridge	Golf course
Turdus migratorius	2 0 11 10	G 10	0110 11	G 10
Eastern Kingbird	Base of ridge, golf	Golf course	Old field	Golf course
Tyrannus tyrannus	course	**	D. I	
Blue-winged Warbler ²	House	House	Ridge	
Vermivora pinus	G 16	Q 10	D. I.	COLIE II
Yellow-throated Vireo	Golf course	Golf course	Ridge	SSHF, House
Vireo flavifrons	(SSF)	C-lf .	Calf	C-lf .
Warbling Vireo	Golf course	Golf course	Golf course	Golf course
Vireo gilvus	(SSF)	(SSF)	(SSF)	(SSF)
Red-eyed Vireo	Ridge	Ridge	Ridge	SSF, Base of
Vireo olivaceus				ridge, golf course
Mouming Days	Clubbours galf	Troo line mouth of	Didaa	"islands", WWTP
Mourning Dove	Clubhouse, golf	Tree line north of Wetland L	Ridge	Golf course, Stream
Zenaida macroura	course		l	

Source: DeGraaf, RM, and M. Yamasaki. 2001. New England Wildlife: Habitat, Natural History, and Distribution. University Press of New England, Hanover, NH. 482 pgs.

¹ Denotes species is listed on the NYSDEC Species of Special Concerns list
² Denotes species is listed on the Adubon Watch List (note: all species observed at the site are listed as Category Yellow species)
³ Denotes species observed during additional ecological studies conducted by The Chazen Companies, but not during the Survey

⁴ Denotes species was observed flying over

Appendix C: Flora Species Lists List of Identified Flora of Silo Ridge Botanical Survey

entific Name	Common Name
Tr	rees
Acer pensylvanicum	Striped maple
Acer rubrum	Red maple
Acer saccharum	Sugar maple
$Ail anthus\ altissima$	Tree of Heaven
Betula lenta	Sweet birch
Betula pendula	European birch
$Betula\ populifolia$	Gray birch
$Carpinus\ caroliniana$	Ironwood
Carya glabra	Pignut hickory
Carya ovata	Shagbark hickory
Carya tomentosa	Mockernut hickory
$Catalpa\ speciosa$	Catalpa
Fagus grandifolia	American beech
Fraxinus americana	White ash
$Juglans\ nigra$	Black walnut
Juniperus virginiana	Eastern red cedar
Liriodendron tulipifera	Tulip tree
Ostrya virginiana	Hophornbeam
Populus tremuloides	Quaking aspen
$Pinus\ strobus$	White pine
Prunus serotina	Black cherry
Quercus alba	White oak
Quercus rubra	Red oak
Quercus velutina	Black oak
Robinia pseudoacacia	Black locust
Sassafras albidum	Sassafras
Tilia americana	Basswood
Tsuga canadensis	Eastern hemlock
Ulmus americana	American elm
Ulmus rubra	Slippery elm
	rubs
Alnus incana	Speckled alder
Berberis thunbergii Betula lenta	Japanese barberry Sweet birch
Cornus alternifolia	Alternate-leaved dogwood
Cornus amomum	Silky dogwood
Cornus racemosa	Gray dogwood
Hamamelis virginiana	Witch-hazel
Lindera benzoin	Spicebush Totorion honovovelle
Lonicera tatarica	Tatarian honeysuckle Multiflora rose
Rosa multiflora	~
Rosa palustris	Swamp rose
Rubus occidentalis	Black raspberry
Rubus spp.	Blackberry
Staphylea trifolia	American bladdernut

Shrubs (cont.)			
Vaccinium angustifolium	Lowbush blueberry		
Viburnum acerifolium	Mapleleaf viburnum		
Viburnum dentatum	Northern arrowwood		
Не	erbs		
Actaea pachypoda	White baneberry		
Asclepias exaltata	Poke milkweed		
Aquilegia canadensis	Red columbine		
Allium ascalonicum	Wild onion		
Alliaria petiolata	Garlic mustard		
Anemone quinquefolia	Wood anemone		
Arabis lyrata	Lyre-leaved rock cress		
Aralia nudicaulis	Wild sarsaparilla		
Arctium minus	Lesser burdock		
Arisaema triphyllum	Jack-in-the-pulpit		
Asarum canadense	Wild ginger		
Cardamine dyphylla	Toothwort		
Chelidonium majus	Celandine		
Cryptotaenia canadensis	Honewort		
$Desmodium\ glutinosum$	Pointed-leaved tick trefoil		
Eri geron annuus	Daisy fleabane		
Erythronium americanum	Trout lily		
Eupatorium rugosum	White snakeroot		
Eurybia divaricata	White wood aster		
$Fragaria\ vesca$	Wood strawberry		
Galium aparine	Cleavers		
$Galium\ asprellum$	Rough bedstraw		
Galium boreale	Northern bedstraw		
Geranium maculatum	Wild geranium		
Geranium robertianum	Herb Robert		
Geum canadense	White avens		
Hepatica nobilis	Roundlobe hepatica		
Impatiens capensis	Jewelweed		
Maianthemum canadense	Canada mayflower		
Mitella diphylla	Miterwort		
Monotropa uniflora	Indian pipe		
Osmorhiza claytoni	Sweet cicely		
Oxalis stricta	Yellow wood sorrel		
Penstemon digitalis	White beardstongue		
Polygonatum biflorum	Smooth Solomon's seal		
Polygonum pensylvanicum	Pinkweed		
Potenilla simplex	Common cinquefoil		
Prenanthes alba	White lettuce		
Sanguinaria canadensis	Bloodroot		
Sisyrinchium atlanticum	Blue-eyed grass		
Solidago canadensis	Canada goldenrod		
Smilacina racemosa	False solomon's seal		
Symplocarpus foetidus	Skunk cabbage		
Thalictrum dioicum	Early meadow rue		
Thalictrum polygamum	Tall meadow rue		
Thalictrum thalictroides	Rue anemone		

Herbs (cont.)			
Tiarella cordifolia	Heart-leaf foamflower		
Tovara virginiana	Virginia knotweed		
Trientalis borealis	Starflower		
Trillium erectum	Red trillium		
Tussilago farfara	Coltsfoot		
Uvularia perfoliata	Bellwort		
Viola bicolor	Field pansy		
Viola macloskeyi	Small white violet		
Viola pensylvanica	Smooth yellow violet		
Viola sororia	Common blue violet		
Fe			
Adiantum pedatum	Northern maidenhair fern		
Asplenium platyneuron	Ebony spleenwort		
Asplenium rhizophyllum	Walking fern		
Asplenium trichomanes	Maidenhair spleenwort		
Athyrium filix-femina	Lady fern		
Botrychium virginianum	Rattlesnake fern		
Dennstaedtia punctilobus	Eastern hayscented fern		
Dryopteris carthusiana	Spinulose woodfern		
Dryopteris intermedia	Evergreen woodfern		
Dryopteris marginalis	Marginal woodfern		
Onoclea sensibilis	Sensitive fern		
Osmunda cinnamomea	Cinnamon fern		
Osmunda claytoniana	Interrupted fern		
Phegopteris hexagonoptera	Broad beechfern		
Polypodium virginianum	Rock polypody		
Polystichum acrostichoides	Christmas fern		
Thelypteris noveboracensis	New York fern		
Woodsia obtuse	Bluntlobe cliff fern		
Vii	nes		
$Amphicarpa\ bracteata$	Hog peanut		
Celastrus orbiculatus	Asiatic bittersweet		
Parthenocissus quinquuefolia	Virginia creeper		
Toxicodendron radicans	Poison ivy		
Vitis aestivalis	Summer grape		
Grasses, Sedges, and Rushes			
Carex pensylvanica	Pennsylvania sedge		
Juncus tenuis	Poverty rush		
Scientific and common names are from Newcomb, Lawrence. 1977. Newcomb's Wildflower Guide. Little, Brown and Company. Boston.			

Scientific Name	Common Name	Habitat			
	Trees				
Acer palmatum	Japanese maple	ML (golf course)			
Acer rubrum	Red maple	RMS			
Acer saccharum	Sugar maple	SSHF			
Ailanthus altissima	Tree-of-heaven	SSHF			
Betula alleghaniensis	Yellow birch	RMS, SSHF			
Betula lenta	Sweet birch	SSHF			
Betula papyrifera	Paper birch	SSHF			
Betula pendula	European white birch	SSHF			
Betula populifolia	Gray birch	SSHF			
Carpinus caroliniana	Ironwood	SSHF			
Carya cordiformis	Bitternut hickory	SSHF			
Carya glabra	Pignut hickory	SSHF			
Carya ovata	Shagbark hickory	SSHF			
Carya tomentosa	Mockernut hickory	COF			
Castanea dentata	American chestnut	COF			
Catalpa speciosa	Northern catalpa	SSHF			
Fagus grandifolia	American beech	SSHF			
Fraxinus americana	White ash	SSHF			
Fraxinus pennsylvanica	Green ash	RMS			
Juglans nigra	Black walnut	SSHF			
Juniperus virginiana	Eastern red cedar	OF, SSHF			
Liriodendron tulipifera	Tuliptree	SSHF			
Monarda fistulosa	Wild bergamot	OF			
Ostrya virginiana	Eastern hop-hornbeam	SSHF			
Picea pungens	Blue spruce	ML (golf course)			
Pinus strobus	White pine	SSHF			
Pinus sylvestris	Scots pine	ML (golf course)			
Populus deltoides	Eastern cottonwood	RMS, SSHF			
Populus tremuloides	Quaking aspen	SSHF			
Prunus serotina	Black cherry	SSHF			
Quercus alba	White oak	SSHF, COF			
Quercus palustris	Pin oak	RMS, SSHF			
Quercus prinus	Chestnut oak	COF			
Quercus rubra	Red oak	SSHF, COF			
Quercus velutina	Black oak	SSHF			
Robinia pseudoacacia	Black locust	ML (golf course), SSHF			
Sassafras albidum	Sassafras	SSHF			
Tilia americana	Basswood	SSHF			
Tsuga canadensis	Eastern hemlock	COF, SSHF			
Ulmus americana	American elm	RMS, SSHF			
Ulmus rubra	Slippery elm	RMS, SSHF			

Scientific and common names and wetland indicator categories are from Reed (1988) and Tiner et al. (1995). Newcomb, Lawrence. 1977. Newcomb's Wildflower Guide. Little, Brown and Company. Boston.

Ecological Communities:

List of Flora Observed at the Silo Ridge Property					
Scientific Name	Common Name	Habitat			
	Shrubs				
Acer pensylvanicum	Striped maple	COF, SSHF			
Alnus incana	Speckled alder	RMS, SEM			
Amelanchier arborea	Common serviceberry	SSHF			
Berberis thunbergii	Japanese barberry	SSHF			
Cornus alternifolia	Alternate-leaved dogwood	SSHF			
Cornus amomum	Silky dogwood	SEM			
Cornus racemosa	Gray dogwood	SSHF			
Elaeagnus umbellata	Autumn olive	OF			
Hamamelis virginiana	American witchhazel	SSHF			
Kalmia latifolia	Mountain laurel	COF			
Ligustrum vulgare	Privet	SSHF			
Lindera benzoin	Spicebush	RMF			
Lonicera tatarica	Tartarian honeysuckle	SSHF, RMF			
Morus rubra	Red mulberry	ML (Golf course), SSHF			
Rhamnus cathartica	Common buckthorn	SSHF			
Rhus glabra	Smooth sumac	OF			
Rhus typhina	Staghorn sumac	OF			
Rosa blanda	Smooth rose	SSHF			
Rosa multiflora	Multiflora rose	SSHF, OF			
Rosa palustris	Swamp rose	REM, SSHF			
Rubus allegheniensis	Allegheny blackberry	SSHF, OF			
Rubus occidentalis	Black raspberry	SSHF, OF			
Sambucus nigra	Common elderberry	SSHF			
Staphylea trifolia	American bladdernut	SSHF			
Vaccinium angustifolium	Lowbush blueberry	SSHF, COF			
Vaccinium vacillans	Late low blueberry	COF			
Viburnum acerifolium	Mapleleaf viburnum	SSHF			
Viburnum dentatum	Northern arrowwood	RMF			
Viburnum recognitum	Southern arrowwood	RMF			
	Herbs				
Achillea millefolium	Common yarrow	OF			
Actaea pachypoda	White baneberry	SSHF			
Alliaria petiolata	Garlic mustard	SSHF			
Allium ascalonicum	Wild onion	OF, SSHF			
Ambrosia artemisiifolia	Common ragweed	OF			
Anaphalis margaritacea	Pearly everlasting	COF			
Anemone quinquefolia	Wood anemone	RMS			
Apocynum androsaemifolium	Spreading dogbane	OF			
Aquilegia canadensis	Wild columbine	SSHF			
Arabis glabra	Tower mustard	OF			
Arabis lyrata	Lyre-leaved rock cress	SSHF			
Aralia nudicaulis	Wild sarsaparilla	COF, SSHF			
2 1 12 1	1 11 11	1 (1000) 1 (100)			

Scientific and common names and wetland indicator categories are from Reed (1988) and Tiner et al. (1995). Newcomb, Lawrence. 1977. Newcomb's Wildflower Guide. Little, Brown and Company. Boston.

Ecological Communities:

Scientific Name	Common Name	Habitat	
	Herbs (cont.)		
Arctium minus	Lesser burdock	SSHF	
Arisaema triphyllum	Jack-in-the-pulpit	SSHF	
Asarum canadense	Wild ginger	SSHF	
Asclepias syriaca	Common milkweed	OF	
Berteroa incana	Hoary alyssum	OF	
Bidens frondosa	Devil's beggartick	OF	
Capsella bursa-pastoris	Shepherd's purse	OF	
Cardamine dyphylla	Toothwort	SSHF	
Centaurea sp.	Knapweed	OF	
Chelidonium majus	Celandine	SSHF	
Cichorium intybus	Chicory	OF	
Cirsium arvense	Canada thistle	OF, SSHF	
Cirsium vulgare	Bull thistle	OF	
Comptonia peregrina	Sweet fern	COF	
Coreopsis lanceolata	Lance-leaved coreopsis	ML (golf course)	
Cryptotaenia canadensis	Honewort	SSHF	
Desmodium glutinosum	Pointed-leaved tick trefoil	SSHF	
Dianthus armeria	Deptford pink	OF	
Dianthus deltoides	Maiden pink	OF	
Erigeron philadelphicus	Common fleabane	OF	
Erythronium americanum	Trout lily	SSHF	
Eupatorium perfoliatum	Boneset	SEM	
Eupatorium rugosum	White snakeroot	SSHF	
Euphorbia cyparissias	Cypress spurge	COF, OF	
Eurybia divaricata	White wood aster	SSHF	
Fragaria vesca	Wood strawberry	SSHF	
Galium aparine	Cleavers	SSHF	
Galium boreale	Northern bedstraw	SSHF	
Galium asprellum	Rough bedstraw	SSHF	
Galium mollugo	Wild madder	OF	
Gaultheria procumbens	Eastern teaberry	COF	
Geranium maculatum	Wild geranium	SSHF	
Geranium robertianum	Herb Robert	SSHF	
Geum canadense	White avens	SSHF	
Hepatica nobilis	Roundlobe hepatica	SSHF	
Hesperis matronalis	Dame's violet	OF	
Hieracium aurantiacum	Orange hawkweed	OF	
Hieracium flagellare	Large mouse ear	OF	
Hieracium pretense	Field hawkweed	OF	
Hieracium venosum	Rattlesnake Weed	COF	
Hieracium vulgatum	Common hawkweed	OF	
Scientific and common names and watland indicators entergying are from Read (1988) and Tinov et al. (1995)			

Scientific and common names and wetland indicator categories are from Reed (1988) and Tiner et al. (1995). Newcomb, Lawrence. 1977. Newcomb's Wildflower Guide. Little, Brown and Company. Boston.

Ecological Communities:

List of Flora Observed at the Silo Ridge Property				
Scientific Name	Common Name	Habitat		
	Herbs (cont.)			
Hypericum perforatum	Common St. Johnswort	OF		
Hypoxis hirsuta	Yellow stargrass	COF		
Impatiens capensis	Jewelweed	RMS, SEM		
Iris versicolor	Harlequin blueflag	HBB		
Lathyrus pratensis	Yellow vetchling	OF		
Leonurus cardiaca	Motherwort	OF		
Lepidium campestre	Field peppergrass	OF		
Lespedeza virginica	Slender bush clover	OF		
Leucanthemum vulgare	Oxeye daisy	OF		
Lobelia spicata	Spike lobelia	OF		
Lotus corniculatus	Birdsfoot trefoil	OF		
Lupinus polyphyllus	Garden lupine	ML (golf course)		
Lycopus americanus	American water horehound	SEM		
Lysimachia quadrifolia	Whorled loosestrife	OF		
Lythrum salicaria	Purple loosestrife	SEM		
Maianthemum canadense	Canada mayflower	SSHF		
Melampyrum lineare	Cowwheat	COF		
Melilothus alba	White sweet clover	OF		
Melilotus officinalis	Yellow sweet clover	OF		
Mentha arvensis	Wild Mint	OF		
Mitchella repens	Partridge berry	COF		
Mitella diphylla	Miterwort	SSHF		
Monotropa uniflora	Indian pipe	SSHF		
Myosotis scorpioides	True forget-me-not	COF		
Myosotis verna	Spring forget-me-not	COF		
Osmorhiza claytoni	Sweet cicely	SSHF		
Oxalis stricta	Common yellow oxalis	SSHF		
Pedicularis canadensis	Wood betony	RMS		
Penstemon digitalis	White beardstongue	SEM		
Phytolacca americana	American pokeweed	OF		
Plantago lanceolata	English plantain	OF		
Plantago major	Broadleaf plantain	OF		
Polygonatum biflorum	True Solomon's seal	SSHF		
Polygonum pensylvanicum	Pinkweed	SSHF		
Potenilla recta	Sulphur cinquefoil	SSHF		
Potenilla simplex	Common cinquefoil	OF, SSHF		
Prenanthes alba	White lettuce	SSHF		
Pyrola elliptica	Shinleaf	SSHF		
Ranunculus acris	Tall buttercup	OF		
Rudbeckia serotina	Black-eyed Susan	RMS, SEM		
Rumex crispus	Curly dock	OF		
Rumex obtusifolius	Bitter dock	OF		
C. L. 100 1		1 (1000) 1 Times1 (1005)		

Scientific and common names and wetland indicator categories are from Reed (1988) and Tiner et al. (1995). Newcomb, Lawrence. 1977. Newcomb's Wildflower Guide. Little, Brown and Company. Boston.

Ecological Communities:

List of Fior	a Observed at the Silo Ri	luge Froperty	
Scientific Name	Common Name	Habitat	
	Herbs (cont.)		
Sanguinaria canadensis	Bloodroot	SSHF	
Silene latifolia	Bladder campion	OF	
Sisyrinchium angustifolium	Stout blue-eyed grass	OF	
Sisyrinchium montanum	Common blue-eyed grass	OF	
Solidago canadensis	Canada goldenrod	OF	
Solidago sp.	Golden-rod	OF	
Sonchus oleraceus	Common sowthistle	OF	
Smilacina racemosa	False Solomon's seal	SSHF	
Symplocarpus foetidus	Skunk cabbage	RMS, SEM	
Tanacetum vulgare	Tansy	SSHF	
Taraxacum officinale	Common dandelion	OF	
Thalictrum dioicum	Early meadow rue	SSHF	
Thalictrum polygamum	Tall meadow rue	SSHF	
Thalictrum thalictroides	Rue anemone	SSHF	
Tiarella cordifolia	Heart-leaf foamflower	SSHF	
Tovara virginiana	Virginia knotweed	SSHF	
Trientalis borealis	Starflower	SSHF	
Trifolium agrarium	Hop clover	OF	
Trifolium pretense	Red clover	OF	
Trifolium procumbens	Low hop clover	OF	
Trifolium repens	White clover	OF	
Trillium erectum	Red trillium	SSHF	
Tussilago farfara	Coltsfoot	OF	
Uvularia perfoliata	Bellwort	COF, SSHF	
Verbascum blattaria	Moth mullein	OF	
Verbascum thapsus	Common mullein	OF	
Vicia cracca	Cow vetch	OF	
Viola bicolor	Field pansy	SSHF	
Viola macloskeyi	Small white violet	SSHF	
Viola pensylvanica	Smooth yellow violet	SSHF	
Viola sororia	Common blue violet	SSHF	
Ferns			
Adiantum pedatum	Northern maidenhair	SSHF	
Asplenium platyneuron	Ebony spleenwort	SSHF	
Asplenium rhizophyllum	Walking fern	SSHF	
Asplenium trichomanes	Maidenhair spleenwort	SSHF	
Athyrium filix-femina	Lady fern	SSHF	
Botrychium virginianum	Rattlesnake fern	SSHF	
Dennstaedtia punctilobus	Eastern hayscented fern	COF, SSHF	
Dryopteris carthusiana	Spinulose woodfern	SSHF	
Dryopteris intermedia	Evergreen woodfern	SSHF	
Dryopteris marginalis	Marginal woodfern	SSHF	
0: ::0: 1	1 1: 1:	1(1000) 1777	

Scientific and common names and wetland indicator categories are from Reed (1988) and Tiner et al. (1995). Newcomb, Lawrence. 1977. Newcomb's Wildflower Guide. Little, Brown and Company. Boston.

Ecological Communities:

List of Fior	a Observed at the Silo Rid	ge i roperty
Scientific Name	Common Name	Habitat
	Ferns (cont.)	
Phegopteris hexagonoptera	Broad beechfern	SSHF
Polypodium virginianum	Rock polypody	COF, SSHF
Polystichum acrostichoides	Christmas fern	SSHF
Pteridium aquilinum	Bracken fern	COF
Onoclea sensibilis	Sensitive fern	RMS, SEM
Osmunda cinnamomea	Cinnamon fern	RMS, SEM
Osmunda claytoniana	Interrupted fern	SSHF
Osmunda regalis	Royal fern	RMS
Thelypteris noveboracensis	New York fern	SSHF
Woodsia obtusa	Bluntlobe cliff fern	SSHF
	Vines	
Amphicarpaea bracteata	Hog peanut	SSHF
Celastrus orbiculatus	Asiatic bittersweet	OF, SSHF
Celastrus scandens	Climbing bittersweet	SSHF
Echinocystis lobata	Wild cucumber	SSHF
Ipomoea purpurea	Common morning glory	OF
Lathyrus latifolius	Everlasting pea	OF
Parthenocissus quinquefolia	Virginia creeper	SSHF
Toxicodendron radicans	Poison ivy	OF
Vitis aestivalis	Summer grape	OF, SSHF
Vitis labrusca	Fox grape	OF
7 - 1 - 1 - 1 - 1 - 1 - 1 - 1 - 1 - 1 -	Grasses and Sedges	
Carex crinita	Fringed sedge	SEM
Carex echinata	Star sedge	SEM
Carex laevivaginata	Smoothsheath sedge	SEM
Carex lurida	Lurid sedge	SEM
Carex pensylvanica	Pennsylvania sedge	SSHF
Carex stricta	Tussock sedge	RMS, SEM
Carex vulpinoidea	Fox sedge	SEM
Dactylis glomerata	Orchardgrass	OF
Juncus effusus	Soft rush	SEM
Juncus tenuis	Poverty rush	SSHF
Microstegium vimeneum	Nepalese browntop	SSHF
Phargmites australis	Common reed	SEM
Phleum pratense	Timothy	OF
Schizachyrium scoparium	Little bluestem	OF
Scirpus atrovirens	Green bulrush	SEM
Scirpus cyperinus	Woolgrass	SEM
Setaria pumila	Yellow foxtail	OF
	land indicator actoroxics are from Pood	I.

Scientific and common names and wetland indicator categories are from Reed (1988) and Tiner et al. (1995). Newcomb, Lawrence. 1977. Newcomb's Wildflower Guide. Little, Brown and Company. Boston.

Ecological Communities:

Appendix D: Correspondence

Randy Stechert Herptological Consultant 30 School Street Narrowsburg, NY 12764 845-252-3517

May 30, 2007

Mr. George Fenn, Chairman Town of Amenia Town Hall 366 Mechanic Street Amenia, NY 12501

Re: Evaluation of Timber Rattlesnakes (Crotalus horridus) habitat at the Silo Ridge Resort.

Dear Mr. Fenn:

By way of introduction, I am a professional herpetologist who has worked as an independent contractor and as a timber rattlesnake consultant for the NYSDEC Endangered Species Unit (ESU) since 1981. I have also performed in a similar capacity for a number of environmental engineering companies, including the Chazen Companies, under the direction of David Tompkins, Senior Director of Environmental and Ecological services.

On April 20, 2005, Dave Tompkins and I initiated the Phase I timber rattlesnake habitat assessment component of the Silo Ridge biodiversity survey by driving back into the deeply shaded ravine known as Deep Hollow – Turkey Hollow. As described in my timber rattlesnake survey protocol guidelines submitted to the New York Natural Heritage Program (NYHER, Stechert, 2005), the initial phase of the surveys consist of identifying potential denning habitat by aspect (e.g. from 95 degrees east – southeast around the southern arc to 270 degrees due west, with rare exceptions) on topographic maps, looking for exposed rock within these directional parameters, and interviewing full-time local residents that have lived in the area for more than ten years. Based on our conversations with local residents, none of the interviewed residents had any anecdotal rattlesnake reports, despite the presence of an interesting southwest-facing exposed ledge system ca. 0.6 mi. (1km) north of the road and ca. 1.0 mi. west-southwest of the project site on Amenia Preserve property. Additional interviews with Silo Ridge employees failed to disclose any rattlesnake reports during the approximate 30 year existence of the resort. In contrast, most of

the local residents were aware of the Murphy Den (DU-6, NYSDEC database) located on the east side of the ridge east of Rt. 22 and Powerhouse Rd., ca. 1.3 mi. from Silo Ridge, and separated by bisecting roads and residential development.

At the request of Dave Tompkins, I re-visited the Silo Ridge Resort on April 2, 2007, for the purpose of re-evaluating the potential for timber rattlesnake basking and denning habitat on the ridge immediately west of the golf course. After checking the stream and seeps at the base of the ridge for salamander presence and breeding activity, Steve Finch from The Chazen Companies and I ascended the steep east slope to the rim. Immediately west of the rim and north of a small highbush blueberry – dominated wetland is a small rocky spur that provides a limited amount of exposed potential basking and denning habitat, but the proximity of the spur to the golf course (within 500 m distance) and the absence of reported rattlesnake sightings from local residents, Amenia Reserve members, Silo Ridge groundskeepers, and golfers, contraindicates the potential presence of this species. However, the aforementioned wetland does support a breeding population of wood frogs, spring peepers, eastern newts, and probably spotted turtles, as observed by Steve Finch (pers. comm.) during his surveys conducted in 2006.

A peripheral critique of Dr. Eric Kiviat's letter to the Amenia Town Planning Board warrents a further explanation regarding timber rattlesnake phenology and spatial distribution. Interestingly, Dr. Kiviat states "with regard to the timber rattlesnake, habitat changes on the steep slopes (see above) could improve or create potential den and basking habitat for this species." While Dr, Kiviat has had admirable success with restoring or creating habitat for the state-listed threatened turtle, habitat requirements for the threatened timber rattlesnake, specifically the den sites, are considerably more difficult to emulate; e.g. internal hibernaculum temperature gradients (>35° F [Stechert, unpub. data]), sufficient moisture to prevent dessication, aspect aiding the winter thermal regime, etc. Currently, only two edificarian (i.e. man-made) timber rattlesnake dens have been verified as successful, one in central North Carolina, and one in northeast Virginia (Z. Orr, W.H. Martin, pers. comm...), both in regions with much shallower frost lines. As for Dr. Kiviat's statement that "snakes are generally cryptic in their appearance and behavior, and a low density snake population can go undetected by local resident and biologists", some small fossorial species such as worm snakes, ringneck snakes, and red-bellied snakes may indeed go unnoticed by locals, but numerous other species. e.g. garter snakes, water snakes, milk snakes, black racers, black rat snakes, copperheads, and particularly timber rattlesnakes, are often favored topics of conversation between farmers, builders, loggers, quarry workers, and hunters. Due to the fact that current rattlesnake populations in New York have been in continual existence for several hundred to several thousand years, it is unlikely that even a low density population of this wide-ranging seasonally migratory high profile species could remain undetected even in rural areas. In over forty years of personal research involving intensive field studies throughout New York State, northern New Jersey,

N:\1\10400-10500\10454.00 silo Ridge\Ecological\Randy Stechert.doc

Mr. George Fenn, Chairman May 30, 2007 Page 3

and northeast Pennsylvania, I have frequently found previously unknown den sites, but rarely found an unknown rattlesnake population. In my opinion, the proposed expansion of the Silo Ridge Resort does not represent a threat to the nearest population of this particular species.

Sincerely,

Randy Stechert

Herpetological Consultant

cc: Dave Tompkins, The Chazen Companies

Appendix E: Photographs



Photo #1
Northeast portion of Wetland L within the bog turtle survey area.



Photo #2 Bog turtle survey area within Wetland L.



Photo #3
Garter Snake found in the western portion of Wetland L.



Photo #4 Snapping turtle within Wetland L.



Photo #5
Eastern painted turtle found in Wetland L.



Photo #6
A male and female American toad with egg mass.



Photo #7 Red spotted newt in Wetland N.



Photo #8
Amenia Brook corridor in the northeastern portion of the property.

Appendix F: Phase II Bog Turtle Assessment Report

Phase 1 & 2 Bog Turtle Surveys Silo Ridge Country Club - Portions of Wetland "L" Town of Amenia, Dutchess County, New York

Prepared for:

The Chazen Companies 356 Meadow Avenue Newburgh, New York

Contact: David B. Tompkins
Director/Senior Scientist

Prepared by:

Bagdon Environmental 25 Delaware Avenue Delmar, New York 12054 (518) 439-8588

Contact: Norbert Quenzer Jr. www.bagdonenvironmental.com

July 2007

Phase 1 & 2 Bog Turtle Surveys Silo Ridge Country Club – Portions of Wetland "L" Town of Amenia, Dutchess County, New York

Table of Contents

1.0 Introduction	1
2.0 Evaluation and Search Methods	1
2.1 Phase 1 Habitat Evaluation Methodology	1
2.2 Resource Review	2
2.3 Agency Contacts	2
2.4 Phase 2 Search Protocol and Methodology	
2.5 Phase 2 Search Personnel	
3.0 Bog Turtle Status and Habitat Requirements	
4.0 Site Description	
5.0 Summary of Findings and Conclusions	
6.0 References	

Tables

Table 1 – Search Dates, Surveyors, Search Times and Total Search Hours

Table 2 - Weather Conditions (Air/Water/Substrate Temp, Cloud Cover and Wind Speed)

Appendices

Appendix A – Bog Turtle Fact Sheets (NYSDEC & USFWS)

Appendix B – USFWS Bog Turtle Survey Revisions (Dated April 2006)

Appendix C – List of Observed Plant and Wildlife Species

Appendix D – Site Photographs

Appendix E – Qualifications, NYSDEC Scientific Collectors License, and Endangered Species Amendment for Bog Turtles

<u>Figures</u>

Figure 1 – Site Location and Topography

Figure 2 – Aerial Photograph with Phase 2 Search Area

Figure 3 – Site Map with Photo Locations

1.0 Introduction

Bagdon Environmental was retained by The Chazen Companies to conduct Phase 1 and Phase 2 Surveys for the State listed *Endangered* and Federally listed *Threatened* bog turtle (*Clemmys muhlenbergii*) on Wetland "L" of the Silo Ridge Country Club site. The site is located in the Town of Amenia, Dutchess County, New York, as shown on the attached location map (Figure 1).

A Phase I habitat assessment of the site was conducted on April 3, 2007 pursuant to the "Bog Turtle (*Clemmys muhlenbergii*), Northern Population, Recovery Plan" (dated May 15, 2001) and revisions dated April 2006 (attached as Appendix B). The purpose of the habitat assessment was to determine the suitability of the habitat onsite to support bog turtles.

The conditions of the site and vicinity are described in this report, relative to the quality of existing habitat and known occurrences of bog turtles in the area. The Phase I survey results were discussed with the New York State Department of Environmental Conservation (NYSDEC) Endangered Species Unit and Dr. Michael Klemens, consultant for the Town of Amenia and author of the "Recovery Plan" referenced above prepared for the U. S. Fish and Wildlife Service (USFWS). The results of the Phase 1 survey indicated that a relatively small area of the wetland (approximately 3 acres) was potentially suitable for bog turtles necessitating a Phase 2 survey.

2.0 Evaluation and Search Methods

2.1 Phase 1 Habitat Evaluation Methodology

The identification and evaluation of potential bog turtle habitat on the site was based on specific physical, biological and chemical characteristics described in the USFWS Recovery Plan and Section 3 of this report. In general, wetlands that are contiguous to or near known occupied sites should be evaluated thoroughly to determine bog turtle presence and potential use. A field survey conducted by a qualified biologist is required for a thorough site evaluation. The key components of bog turtle habitat are suitable hydrology, soils and vegetation. Habitat assessments should focus on emergent and mixed emergent/scrub-shrub wetlands due to the propensity of bog turtles to utilize open canopy wetlands in the spring. Adjacent forested wetlands are also evaluated if they contain suitable soils and hydrology.

In conducting this assessment, a Bagdon Environmental biologist traversed the site wetlands to determine if suitable bog turtle habitat conditions were present. Vegetation cover types and plant species composition were documented along with observed soil and hydrological conditions.

Silo Ridge - Bog Turtle Phase 1 and Phase 2 Report

2.2 Resource Review

Resources reviewed prior to conducting the fieldwork (in addition to resources listed in the Reference Section) include the following:

- New York Natural Heritage Program (NYNHP) records of rare wildlife, plants, and significant habitats in the vicinity of the site.
- Site map and topographic survey (1"=100').
- Aerial photo (2004 True Color Digital ortho-corrected)
- National Wetland Inventory maps
- Dutchess County Soil Survey
- NYSDEC Freshwater Wetland maps
- U.S.G.S. topographic map
- Endangered, Threatened, and Special Concern Species of NYS (ECL Section 11-0535)
- Federal Endangered and Threatened Wildlife and Plants (50 CFR 17.11 and 17.12).

2.3 Agency Contacts

The following people were contacted to discuss the potential for bog turtles to occur onsite:

- Alvin A. Breisch, NYSDEC Senior Wildlife Biologist (Endangered Species Unit Reptile and Amphibian Specialist)
- Dr. Michael Klemens consultant for the Town of Amenia and author of the USFWS Recovery Plan.

Bagdon Environmental met with Alvin Breisch of the NYSDEC Endangered Species Unit on April 13, 2007 to discuss the known records of bog turtles in the area and to review Phase I site assessment of the site. Site conditions were discussed in detail including approximately 40 site photos, aerial photographs and topographic maps. The approximate limits of the Phase 2 survey were discussed during this meeting and also by telephone with Dr. Klemens.

2.4 Phase 2 Search Protocol and Methodology

The following search protocol was utilized for completing the bog turtle surveys in the designated survey area identified in the Phase I bog turtle assessment:

- Conduct searches on at least four (4) separate site visits within the period of April 15 to June 15. Surveys conducted in May will be done at least three days apart.
- Each site visit will entail four (4) biologists searching (random and transect search) over a 1-day period with an average search effort of 18 person hours/day (4 days) for a total search effort of approximately 72 person hours. (Note: Required search time is 48 to 72 person hours, based upon a minimum of 4-6 person hours/acre of designated habitat/visit with 4 visits minimum.)

BAGDON Environmental July 200

- Searches will be conducted under favorable weather conditions (air temperature >55° F to maintain the validity of the survey effort. Surveys may be done when it is sunny or cloudy. Surveys can be conducted during and after light rain, provided air temperatures are>65° F.
- Surveys will be conducted within the period of one hour after sunrise and one hour prior to sunset.
- Searches will be supervised by Senior Ecologist Norbert Quenzer, possessor of a NYSDEC Scientific Collector License for bog turtles.
- The site contains approximately 3.0± acres of emergent and mixed emergent scrubshrub wetland along with suitable forested wetland that constitutes potential bog turtle habitat for nesting and thermoregulation. Based on the Phase I bog turtle assessment, most of the project wetlands do not constitute suitable habitat. Therefore, most of the search effort will focus on the areas of the site identified as potential bog turtle habitat. Forested wetlands adjacent to the proposed search area on the site will be searched to a lesser degree due to the propensity of bog turtles to utilize open canopy areas in the spring.
- Transect and random search methods will be utilized with GPS tracking during all searches (to facilitate a documented record of search).
- Any bog turtle found during the surveys will be appropriately documented including photographed, marked (shell-notch) and pertinent information recorded (sex, age, carapace length and width, weight and abnormalities). All locations of observed turtle(s) will be mapped using a sub-meter hand-held GPS.

The site was surveyed using standard techniques in the Recovery Plan and 2006 Revisions. These include traversing the site using visual and tactile search methods. The tactile search effort was enhanced by use of small hand-held rakes that helped facilitate searching under tussocks and other vegetation. These rakes also proved useful in exploring exposed muck areas, sediments and algae pools.

2.5 Phase 2 Search Personnel

<u>Norbert Quenzer Jr.</u>- Bagdon Environmental Vice President/Senior Ecologist – Supervising Phase 2 Surveys

<u>David B. Tompkins</u> – The Chazen Companies Senior Director, Environmental & Ecological Services

<u>Steven A. Finch</u> – The Chazen Companies Wetland Scientist/Biologist

<u>Jason F. Tourscher</u> – The Chazen Companies Biologist/Wetland Scientist

<u>David J. Griggs</u> - The Chazen Companies

Randy Stechert - The Chazen Companies

Silo Ridge - Bog Turtle Phase 1 and Phase 2 Report

3.0 Bog Turtle Status and Habitat Requirements

Bog turtle fact sheets, prepared by the NYSDEC and USFWS, are attached as Appendix A. These fact sheets present some of the basic information on the bog turtle including its description, distribution, seasonal activities and habitat requirements. More specific information is contained in the references listed at the end of this report.

In summary, the bog turtle is considered by many to be the rarest turtle species in North America. It is currently listed as endangered in New York State and threatened throughout its range by the U.S. Fish and Wildlife Service. Extant populations in New York State occur principally in Dutchess, Columbia, Putnam and Orange Counties.

Habitat destruction and illegal collecting have decimated many historical bog turtle sites. These factors, combined with a disjunct distribution in many areas and a low reproductive capacity, threaten the bog turtle with extinction throughout its range. The USFWS has prepared a *Bog Turtle Recovery Plan* that aids agency personnel in protecting known sites throughout the New York State and other portions of its range. Cooperative agreements with landowners through conservation easements or land purchase are paramount to protecting the bog turtle.

The New York Natural Heritage Program (NYNHP) assigns the rarity rank of G3S2 with the following explanation of ranks:

G3 = Either rare and local throughout its range (21 to 100 occurrences), or found locally (even abundantly at some of its locations) in a restricted range (e.g. a physiographic region), or vulnerable to extinction throughout its range because of other factors.

S2 = Typically 6 to 20 occurrences, few remaining individuals, acres, or miles of stream, or factors demonstrably making it very vulnerable in New York State.

Bog turtles are usually found in association with fens. Fens are wetlands dominated by herbaceous vegetation that receive calcareous groundwater discharge through seepage and small streams (rivulets). These wetlands typically contain deep muck soils needed for predator escape, aestivation during hot weather and winter hibernation. Equally important is the presence of elevated hummocks of sphagnum moss or emergent vegetation, such as tussock sedge (*Carex stricta*), for thermoregulation, egg laying and incubation in the spring. Other habitats where bog turtles are found include wet meadows, cow pastures, shrub swamps and forested wetlands with emergent wetland

Silo Ridge - Bog Turtle Phase 1 and Phase 2 Report

openings. As with fens, these wetlands usually have small rivulets fed by groundwater, deep muck soils and emergent vegetation with exposure to the sun.

4.0 Site Description

Bog turtles have been documented in the general area of the site by the NYSDEC, however no bog turtles are known to occur on or adjacent to the site. Due to the potential for illegal collection and destruction of bog turtle habitat, the exact location of known sites reviewed with the NYSDEC Endangered Species Unit is not presented in this report.

Much of the site is developed as an existing golf course with undeveloped areas of mature forest, successional forest, old-field, mowed areas and wetland. Wetlands onsite include Palustrine (USFWS Classification, Cowardin, et. al.) forested wetland, emergent wetland (*Phragmites australis/Lythrum salicaria* dominated), shrub/scrub wetland and open water. A composite list of plant and wildlife species observed in the wetland during Bagdon Environmental's field surveys is attached as Appendix C. Photographs of the site are included as Appendix D.

It appears that the study area (wetland "L") has been disturbed extensively by water level alterations, nutrient loading and possible contamination. Sources of these disturbances include construction and maintenance Route 22; storm water runoff from Route 22; former quarry operations; periodic beaver impoundment; historical ditching of the wetland; golf course runoff and an adjacent Superfund site which is known to have discharged PCBs into Wetland L.

The results of the Phase 1 survey indicated that a crescent shaped area along the northern and western edges of the wetland contained some of the components of bog turtle habitat including mucky soils, spring-fed rivulets and open emergent and scrub-shrub cover types. Several small open water areas are present along the edge of the wetland with *Chara* sp. indicating calcareous seepage. A few clumps of shrubby cinquefoil (*Potentilla fruiticosa*) were observed, however, there were no other strong calciphites present that are typical of fens. A fen in the Amenia area, known to contain bog turtles, was visited on April 3, 2007 to observe the condition of calciphites such as grass-of-parnassus (*Parnassia glauca*) and shrubby cinquefoil. These species were easily recognized at the time. Even though some of the calcareous plants were present, the overall character of the wetland complex onsite is not representative of a calcareous fen, the optimal habitat of bog turtles.

The forested wetland in the western portion of the wetland complex has some openings in the canopy and deep mucky soils with hummocks and extensive groundwater discharge (seepage). Sphagnum covered hummocks were also common throughout the forested wetland. These areas were included in the search area shown in Figure 2.

Beyond the edge of the crescent shaped study area, the water levels increase significantly and most of the interior wetland is dominated by *Phragmites australis* and *Lythrum salicaria*. Several large areas of open water are present with dense growths of filamentous algae. These areas were not deemed suitable habitat and were excluded from the Phase 2 search.

Common woody species in the forested wetland include red maple, American elm (*Ulmus americana*), red ash (*Fraxinus pennsylvanicus*), highbush blueberry (*Vaccinium corymbosum*), spicebush (*Lindera benzoin*), winterberry holly (*Ilex verticillata*), and northern arrowwood (*Viburnum recognitum*). Examples of herbaceous species in the forested wetlands include cinnamon fern (*Osmunda cinnamomea*), sensitive fern (*Onoclea sensibilis*), tussock sedge (*Carex stricta*), calico aster (*Aster lateriflorus*), rough-stemmed goldenrod (*Solidago patula*), turtlehead (*Chelone glabra*) and skunk cabbage.

The scrub-shrub wetland is characterized by silky dogwood, gray dogwood, northern arrowwood, speckled alder (*Alnus rugosa*), elderberry (*Sambucus canadensis*), and willow (*Salix* sp.).

The emergent wetlands contain purple loosestrife, cattail (*Typha* sp.), reed canary grass (*Phalaris arundinacea*), Phragmites, sedges (*Carex stipata, C. crinita, C. stricta*, and *C. vulpinoidea*), soft rush (*Juncus effusus*), green bulrush (*Scirpus atrovirens*), giant goldenrod (*Solidago gigantea*), sensitive fern, arrowwood, and iris (*Iris versicolor*). Phragmites and purple loosestrife are present in most of the emergent areas in the form of dense, monotypic stands.

5.0 Summary of Findings and Conclusions

Only a small portion of the wetland complex has potentially suitable habitat for bog turtles. Most of the wetland complex appears to be disturbed as a result of a variety of surrounding land uses both onsite and off-site, as evidenced by the dominance of invasive plant species. The dominance of invasive species severely reduces the overall habitat suitability for bog turtles due to the height and density of the plants. The canopy created by these species shades out sunlight and the plant density restricts movement. Given the highly degraded conditions and low habitat suitability of most of the wetland complex, bog turtles are very unlikely to be present.

Based on Phase 1 and Phase 2 surveys and discussions with NYSDEC personnel, Bagdon Environmental presents the following conclusions and observations:

 Most of the wetland complex contiguous with the site consists of emergent wetlands dominated by dense stands of invasive species (*Phragmites australis* and *Lythrum salicaria*) that developed following hydrological alteration and nutrient enrichment from storm water and other sources noted in this report. These areas do not constitute suitable bog turtle habitat.

- A crescent shaped area in the north and western edge of the wetland contains some of the habitat components for bog turtles, however it does not represent fen conditions known to be the optimal bog turtle habitat. This area constituted the primary search area of the Phase 2 survey.
- No bog turtles were found during the Phase 2 surveys, nor is there any record of bog turtles on or adjacent to the site. It is very unlikely that bog turtles inhabit the site based on the habitat assessment and extensive searches conducted this spring. However, on the remote chance that bog turtles do inhabit the wetlands it is important to avoid further degrading the wetland hydrology and water quality, especially in the areas comprising the Phase 2 search area.

6.0 References

- Barton, A.J. and J.W. Price, Sr. 1955. Our knowledge of the bog turtle, *Clemmys muhlenbergii*, surveyed and augmented. Copeia 1955 (3):159-165.
- Brooks, R.P. and R.M. Hughes. 1986. Guidelines for assessing the biotic communities of freshwater wetlands. (Proceedings: National Wetlands Symposium Mitigation of Impacts and Losses. Association of State Wetland Managers, Berne, N.Y.) pp. 276-282.
- Brown, R.G. 1984. Effects of an urban wetland on sediment and nutrient loads in runoff. *Wetlands*, Vol. 4, No. 2, pp. 147-158.
- Bury, R. Bruce. 1979. Review of the ecology and conservation of the bog turtle, *Clemmys muhlenbergii*. USDI, Fish and Wildlife Service Special Scientific Report Wildlife No. 219.
- Collins, David E. 1988. Western New York Bog Turtles: relics of ephemeral islands or simply elusive? Proceedings 15th Annual Natural Areas Conference, Ecosystem management: Rare Species and Significant Habitats. New York State Museum Bulletin No. 471. pp. 151-153.
- Conant, Roger. 1975. A Field Guide to Reptiles and Amphibians of Easter/Central North America. Boston: Houghton Mifflin Company
- Dawson, Steven A. 1986. The Status of the Bog Turtle (*Clemmys muhlenbergii*) in Maryland. pp. 360-361 in Threatened and Endangered Plants and Animals of Maryland. Ed. by Norden, Forester and Fenwick. Maryland Natural Heritage Program Special Publication 84-1. 475 pp.
- DeGraaf, Richard M. and Deborah D. Rudis. 1983. Amphibians and Reptiles of New England Habitats and Natural History. University of Massachusetts Press. 85 pp.
- DeLisle, D. 1992. The Bog Turtle, Clemmys muhlenbergii. Tortuga Gazette 28(2):1-3.
- Eckler, James T. and Alvin R. Breisch. 1988. Observations on habitat use and seasonal movements of the bog turtle (*Clemmys muhlenbergii*) in a New York wetland. Proceedings 15th Annual natural Areas Conference (In Publication).
- Ehrenfeld, J.G. and J.P. Schneider. 1993. Responses of forested wetland vegetation to perturbations of water chemistry and hydrology. *Wetlands*, Vol. 13, No. 2, Special Issue, June 1993, pp. 122-129.

BAGDON Environmental

July 200

- Ernst, Carl H. 1977. Biological notes on the bog turtle (*Clemmys muhlenbergii*). Herpetologica 33:241-246.
- Frier, Jo Ann and Robert T. Zappalorti. 1983. Reptile and Amphibian Management Techniques. 40th Northeast Fish and Wildlife Conference.
- Gleason, Henry A. 1952. The New Britton and Brown Illustrated Flora of the Northeastern United States and Adjacent Canada. Volumes 1, 2, 3. Hafner Press, New York.
- Golet, F.C. et. al. 1993. *Ecology of Red Maple Swamps in the Glaciated Northeast: A Community Profile*. U.S. Department of the Interior, USFWS National Wetlands Research Center. 148 pp.
- Johnson, Charles W. 1985. Bogs of the Northeast. University Press of New England. Hanover, N.H. 269 pp.
- Kiviat, Erik. 1993. *Tale of Two Turtles: Conservation of the Blanding's Turtle and Bog Turtle*. News from Hudsonia. Vol. 9, Number 3.
- Klemens, Michael W. (Editor) 2000. *Turtle Conservation*. Smithsonian Institutional Press. 334pp.
- Mitchell, J.C., A.R. Breisch, and K.A. Bulhmann. 2006. Habitat Management Guidelines for Amphibians and Reptiles of the Northeastern United States. Partners in Amphibian and Reptile Conservation, Technical Publication HMG-3, Montgomery, Alabama. 108pp.
- Mitchell, Richard S. 1986. A Checklist of New York State Plants. SUNY State Education Department., Museum Bulletin No. 458.
- Myer J.L. 1985. A Detention Basin/Artificial Wetland Treatment to Renovate Storm Water Runoff from Urban, Highway and Industrial Areas. Wetlands. Volume 5, 135-147.
- Newcomb, Lawrence. 1977. Newcomb's Wildflower Guide. Little, Brown & Company. 490 pp.
- Peterson, Roger Tory and Margaret McKenney. 1968. A Field Guide to the Wildflowers of Northeastern/Northcentral North America. Boston: Houghton Mifflin Company.
- Petrides, George A. 1972. A Field Guide to the Trees and Shrubs. Boston: Houghton Mifflin Company.

Silo Ridge – Bog Turtle Phase 1 and Phase 2 Report

- Quenzer, Norbert Jr. 1988b. Bog Turtle Habitat Evaluation Upper Rhoda Pond, Town of Copake, Columbia County, New York. Bagdon Environmental Associates, Inc. Unpublished report to the L.A. Group, P.C., Saratoga Springs, New York.
- Quenzer, Norbert Jr. 1988c. Bog Turtle Habitat Evaluation of Long Pond Parcels 1 and 2, Town of Ancram, Columbia County, New York. Bagdon Environmental Associates, Inc. Unpublished report to the L.A. Group, P.C., Saratoga Springs, New York.
- Reschke, Carol. 1990. Ecological Communities of New York State. New York Natural Heritage Program. 60 pp.
- Rottier, Barbara, et al. 1988. Evaluation of pesticide impacts on golf course wetlands and riparian habitats. Proceedings of the National Wetland Symposium Urban Wetlands Association of State Wetland Managers.
- Shiels, A.L. 1999. Bog Turtles Slipping Away. Pennsylvania Fish & Boat Comm. Nongame and Endangered Species Unit.
- Symonds, George W.D. 1958. The Tree Identification Book. George McLeod Limited, Toronto.
- Symonds, George W.D. 1963. The Shrub Identification Book. William Morrow & Co., New York.
- U.S.D.A. 2002. Soil Conservation Service. Soil Survey of Dutchess County, New York. In cooperation with Cornell University, Ithaca, New York.
- U.S.D.I. Fish & Wildlife Service. 1999. Bog Turtle Fact Sheet. 50 CFR Part 17 RIN 1018-AD05.
- U.S. Fish and Wildlife Service. 2001. Bog Turtle (Clemmys muhlenbergii), Northern Population, Recovery Plan. Hadley, Massachusetts. 103 pp.
- Voss, Edward G. 1972. Michigan Flora (Part I Gymnosperms and Monocots). Cranbrook Institute of Science and University of Michigan Herbarium. 488pp.
- Voss, Edward G. 1985 Michigan Flora (Part II Dicots). Cranbrook Institute of Science (Bulletin 59) and University of Michigan Herbarium. 724pp.
- Whitlock, A.L., N.M. Jarman, J.A. Medina, and J.S. Larson. 1995. <u>WEThings Wetland Habitat Indicators for Non-game Species</u>. The Environmental Institute. University of Massachusetts. Vols. I & II.

BAGDON Environmental

July 2

Table 1 Phase 2 Search Effort Summary

Search Dates	Surveyors ¹	Search Times	Search Hours (Person Hours)
4-24-07	NQ, DT, SF, RS	10:45 – 4:45	6.0 X 4 = 24 hrs
5-4-07	NQ, DT, SF, RS	10:15 – 3:45	5.5 X 4 = 22 hrs
5-10-07	NQ, SF, JT, DG	10:45 – 3:45	5.0 X 4 = 20 hrs
6-1-07	NQ, DT, SF, JT, MK	10:00 – 1:30	3.5 X 5 = 17.5 hrs

Total Search Hours = 83.5

SF = Steven Finch

DG = David Griggs RS = Randy Stechert JT = Jason Tourcher MK = Michael Klemens

Table 2 Weather Conditions - Phase 2

Date	Air Temp	Water Temp	Substrate Temp	Cloud Cover	Wind Speed
4-24-07	65 - 70°F	51 - 53°F	47°F	< 25%	5-10 mph w/20 mph gusts
5-4-07	60 – 70°F	54°F	48°F	< 25%	5-15 mph
5-10-07	77 – 80°F	66°F	54°F	< 25%	0-10 mph
6-1-07	77 – 89°F	75°F	65°F	< 25%	0-5 mph

¹ NQ = Norbert Quenzer DT = David Tompkins




Bog Turtle
Clemmys muhlenbergii

New York Status: Endangered Federal Status: Threatened

Description

The bog turtle is New York's smallest turtle, reaching a maximum length of 4.5 inches. It is one of seventeen species of turtles found in New York State, including marine turtles. A bright yellow or orange blotch on each side of its head and neck are a distinctive feature of this species. The body color is dark with an orange-red wash on the inside of the legs of some individuals. The carapace (upper shell) is domed and



somewhat rectangular, often with prominent rings on the shell plates (scutes). In some older individuals, or those that burrow frequently in coarse substrates, the shell may become quite smooth and polished. Although generally black, the carapace is sometimes highlighted by a chestnut sunburst pattern in each scute. The plastron (lower shell) is hingeless, with a pattern of cream and black blotches. As with most turtles, the plastron of the male is slightly concave while the female's is flat.

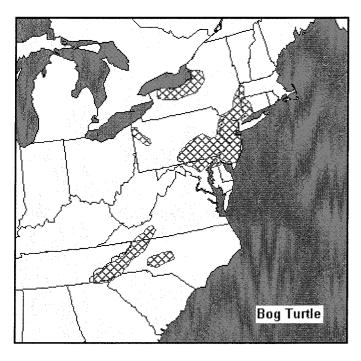
Life History

In New York, the bog turtle emerges from hibernation, often spent in an abandoned muskrat lodge or other burrow, by mid-April. In New York bog turtles often hibernate communally with other bog turtles and with spotted turtles (*Clemmys guttata*). Generally both the air and water temperature must exceed 50 degrees F for the turtle to become active. Mating occurs primarily in the spring but may also occur in the fall and may be focused in or near the hibernaculum (winter shelter). In early to mid-June, a clutch of two to four eggs is laid in a nest which is generally located inside the upper part of an unshaded tussock. The eggs hatch around mid-September. Some young turtles spend the winter in the nest, emerging the following spring. The adults enter hibernation in late October. Sexual maturity may be reached at eight years or as late as eleven. A bog turtle may live for more than 30 years.

Although generally very secretive, the bog turtle can be seen basking in the open, especially in

the early spring just after emerging from hibernation. It is an opportunistic feeder, eating what it can get, although it prefers invertebrates such as slugs, worms, and insects. Seeds, plant leaves, and carrion are also included in its diet.

Distribution and Habitat



The bog turtle is found in the eastern United States scattered in disjunct colonies from New York and Massachusetts south to southern Tennessee and Georgia. This is a semi-aquatic species, preferring habitat with cool, shallow, slow-moving water, deep soft muck soils, and tussock-forming herbaceous vegetation. In New York, the bog turtle is generally found in open, early successional types of habitats such as wet meadows or open calcareous boggy areas generally dominated by sedges (*Carex spp.*) or sphagnum moss. Like other cold-blooded or ectothermic species, it requires habitats with

a good deal of solar penetration for basking and nesting. Plants such as purple loosestrife (*Lythrum salicaria*) and reed (*Phragmites australis*) can quickly invade such areas resulting in the loss of basking and nesting habitat.

Status

More than half of the 74 historic bog turtle locations in New York still contain apparently suitable habitat. Only one quarter of these sites, however, are known to support extant populations, primarily in southeastern New York.

The primary threats to this species are loss or degradation of habitat and illegal collecting. In New York, development and natural succession are the major threat to bog turtle habitat. As sites deteriorate, bog turtles normally move out of their old sites to new areas where fire, beavers agriculture or other causes have created an open wet meadow type habitat. Development, especially roads, residential, commercial and reservoir construction inhibits the species' ability to move to new, potential habitat. Consequently new populations are not being established as old sites deteriorate.

Collection of the bog turtle without a permit is prohibited in all states where it occurs. It was listed as threatened in 1997 by the U. S. Fish and Wildlife Service, and has been listed in

CITES Appendix I, (Convention of International Trade in Endangered Species) since 1975. Unfortunately, illegal collection still goes on threatening this long-lived, slow reproducing turtle.

Contamination by pesticides, agricultural run-off and industrial discharge may negatively affect the bog turtle and its habitat directly. Contaminates may also accumulate in or adversely affect the turtle's invertebrate food supply.

Management and Research Needs

Since 1976, the New York State Department of Environmental Conservation has been conducting field surveys of historic and potential bog turtle sites to document current populations and habitat suitability. Some currently inhabited bog turtle sites and some historic sites are under the ownership of the State or conservation organizations. Many of the best remaining sites are still in private ownership and efforts continue to acquire or otherwise protect theses areas.

Information is being gathered on reproductive potential, daily and seasonal movements, nesting and hibernation areas, and habitat use through the tracking of animals tagged with radio transmitters. Since the bog turtle is sensitive to habitat changes that are the result of natural succession, studies are underway that will monitor the responses of a bog turtle population to habitat manipulations.

Techniques for breeding and raising bog turtles in captivity have been developed and a study has begun to investigate the effectiveness of releasing young or adult turtles into the wild.

Additional References

Bury, R. B. 1979. Review of the Ecology and Conservation of the Bog Turtle, *Clemmys muhlenbergii*. U. S.D.I. Fish and Wildlife Service Special Scientific Report, Wildlife No. 219.

Carr, A. 1952. Handbook of Turtles. Cornell University Press, Ithaca.

Conant, R. and J. T. Collins. 1998. A Field Guide to Reptiles and Amphibians of Eastern and Central North America. Third Edition Expanded. Houghton Mifflin Co., Boston.

Eckler, J. T., A. R. Breisch and J. T. Behler. 1990. Radio Telemetry Techniques Applied to the Bog Turtle. In Ecosystem Management: Rare Species and Significant Habitats. New York State Museum Bulletin 471.

Ernst, C. H., J. E. Lovich and R. W. Babour. 1994. Turtles of the United States and Canada. Smithsonian Institution Press, Washington and London.

Harding, J. H. 1997. Amphibians and Reptiles of the Great Lakes Region. The University of

Michigan Press, Ann Arbor. 378 pp.

Landry, J. L. 1979. A Bibliography of the Bog Turtle, *Clemmys muhlenbergii*. Smithsonian Herpet. Infor. Serv. Bull. No. 44.

Map adapted from Conant and Collins (1998), Ernst, Lovich and Barbour (1994) and Harding (1997)

Bog Turtle Project Review Fact Sheet Hudson/Housatonic Recovery Unit New York Field Office February 2006

The following fact sheet is intended to provide information to assist with the review of projects which occur within the likely range of the bog turtle (*Clemmys muhlenbergii*) (within the Hudson/Housatonic Recovery Unit) within State of New York. The bog turtle is Federally-listed as threatened and State-listed as an endangered species.

Bog turtles prefer open canopy wetlands with soft, saturated soils such as fens or sedge meadows fed by seeps and springs of cold groundwater that has been in contact with calcium-rich bedrock or soils. In New York, bog turtles are very often found in or near rivulets having deep mucky substrate, but where above-surface water depths are very shallow – usually only a few inches deep at most. Plant species commonly associated with bog turtle habitats include tamarack (*Larix laricina*), cinquefoil (*Potentilla* spp.), alders (*Alnus* spp.), willows (*Salix* spp.), sedges (*Carex* spp.), sphagnum moss (*Sphagnum* sp.), jewelweed (*Impatiens capensis*), rice cut-grass (*Leersia oryzoides*), tearthumb (*Polygonum sagittatum*), arrow arum (*Peltandra virginica*), red maple (*Acer rubrum*), skunk cabbage (*Symplocarpus foetidus*), rushes (*Juncus* spp.), and bulrushes (*Scirpus* spp.).

The U.S. Fish and Wildlife Service (Service) recommends that an evaluation be completed of any existing wetland habitat that would be disturbed, directly or indirectly, by the project, and its potential to support the bog turtle (Phase 1 survey). Information on surveys can be found at http://www.fws.gov/northeast/nyfo/es/btsurvey.pdf.

The Service and New York State Department of Environmental Conservation (NYSDEC) should be sent a copy of the Phase 1 survey results for review and comment including a USGS topographic map indicating location of site; project design map, including location of wetlands and streams; color photographs of the site; surveyors name; date of visit; opinion on potential/not potential habitat; description of the hydrology, soils, and vegetation.

If the Phase 1 survey identifies any wetlands with potentially suitable habitat, an evaluation is needed to determine whether the proposed project will completely avoid all direct and indirect effects to the wetlands, in consultation with the Service and the NYSDEC. Information to assist with the evaluation of potential impacts on bog turtles can be found in Appendix A - Bog Turtle Conservation Zones of the Bog Turtle (*Clemmys muhlenbergii*) Northern Population Recovery Plan (U.S. Fish and Wildlife Service 2001) which can be found at http://www.fws.gov/northeast/nyfo/es/btconszone.pdf. If impacts cannot be avoided, a Phase 2 survey should be completed. The purpose of the Phase 2 survey is to determine the likely presence of bog turtles at the site in potentially suitable habitat. Please see detailed instructions regarding survey protocols at http://www.fws.gov/northeast/nyfo/es/btsurvey.pdf. Also, please contact this office before conducting any Phase 2 surveys.

Please note that the New York Field Office is currently developing a list of surveyors whom we have determined are capable of conducting both Phase 1 and Phase 2 surveys in New York. You can contact our office for a copy of the list in spring 2006.

The project's environmental documents should identify project activities that might result in adverse impacts to the bog turtle or their habitat. Information on any potential impacts and the results of any recommended habitat analyses or surveys for the bog turtle should be provided to this office and they will be used to evaluate potential impacts to the bog turtle or their habitat, and to determine the need for further coordination or consultation pursuant to the Endangered Species Act (ESA) (87 Stat. 884, as amended; 16 U.S.C. 1531 *et seq.*).

References:

U.S. Fish and Wildlife Service. 2001. Bog Turtle (*Clemmys muhlenbergii*), Northern Population, Recovery Plan. Hadley, Massachusetts. 103 pp.

GUIDELINES FOR BOG TURTLE SURVEYS1

(revised April 2006)

RATIONALE

A bog turtle survey (when conducted according to these guidelines) is an attempt to determine presence or probable absence of the species; it does not provide sufficient data to determine population size or structure. Following these guidelines will standardize survey procedures. It will help maximize the potential for detection of bog turtles at previously undocumented sites at a minimum acceptable level of effort. Although the detection of bog turtles confirms their presence, failure to detect them does not absolutely confirm their absence (likewise, bog turtles do not occur in all appropriate habitats and many seemingly suitable sites are devoid of the species). Surveys as extensive as outlined below are usually sufficient to detect bog turtles; however, there have been instances in which additional effort was necessary to detect bog turtles, especially when habitat was less than optimum, survey conditions were less than ideal, or turtle densities were low.

PRIOR TO CONDUCTING ANY SURVEYS

If a project is proposed to occur in a county of known bog turtle occurrence (see attachment 1), contact the U.S. Fish and Wildlife Service (Service) and/or the appropriate State wildlife agency (see attachment 2). They will determine whether or not any known bog turtle sites occur in or near the project area, and will determine the need for surveys.

- If a wetland in or near the project area is *known* to support bog turtles, measures must be taken to avoid impacts to the species. The Service and State wildlife agency will work with federal, state and local regulatory agencies, permit applicants, and project proponents to ensure that adverse effects to bog turtles are avoided or minimized.
- If wetlands in or adjacent to the project area are *not* known bog turtle habitat, conduct a bog turtle habitat survey (Phase 1 survey) if:
 - 1. The wetland(s) have an emergent and/or scrub-shrub wetland component, or are forested with suitable soils and hydrology (see below), *and*
 - 2. Direct and indirect adverse effects to the wetland(s) cannot be avoided.

See *Bog Turtle Conservation Zones*² for guidance regarding activities that may affect bog turtles and their habitat. In addition, consult with the Fish and Wildlife Service and/or appropriate State wildlife agency to definitively determine whether or not a Phase 1 survey will be necessary.

¹ These guidelines are a modification of those found in the final "Bog Turtle (*Clemmys muhlenbergii*), Northern Population, Recovery Plan" (dated May 15, 2001). Several minor revisions were made to facilitate survey efforts and increase searcher effectiveness. As additional information becomes available regarding survey techniques and effectiveness, these survey guidelines may be updated and revised. Contact the Fish and Wildlife Service or one of the state agencies listed in Attachment 1 for the most recent version of these guidelines.

² See Appendix A of the "Bog Turtle (*Clemmys muhlenbergii*), Northern Population, Recovery Plan" (dated May 15, 2001).

BOG TURTLE HABITAT SURVEY (= Phase 1 survey)

The purpose of this survey is to determine whether or not the wetland(s) are *potential* bog turtle habitat. These surveys are performed by a recognized, qualified bog turtle surveyor (contact the Service or the appropriate State wildlife agency to receive a list of recognized, qualified bog turtle surveyors). The following conditions and information apply to habitat surveys.

- Surveys can be performed any month of the year (except when significant snow and/or ice cover is present). This flexibility in conducting Phase 1 surveys allows efforts during the Phase 2 survey window to be spent on wetlands most likely to support bog turtles (*i.e.*, those that meet the criteria below).
- Potential bog turtle habitat is recognized by three criteria (not all of which may occur in the same portion of a particular wetland):
 - 1. **Suitable hydrology**. Bog turtle wetlands are typically spring-fed with shallow surface water or saturated soils present year-round, although in summer the wet area(s) may be restricted to near spring head(s). Typically these wetlands are interspersed with dry and wet pockets. There is often subsurface flow. In addition, shallow rivulets (less than 4 inches deep) or pseudo-rivulets are often present.
 - 2. **Suitable soils**. Usually a bottom substrate of permanently saturated organic or mineral soils. These are often soft, mucky-like soils (this does not refer to a technical soil type); you will usually sink to your ankles (3-5 inches) or deeper in muck, although in degraded wetlands or summers of dry years this may be limited to areas near spring heads or drainage ditches. In some portions of the species' range, the soft substrate consists of scattered pockets of peat instead of muck.
 - 3. **Suitable vegetation**. Dominant vegetation of low grasses and sedges (in emergent wetlands), often with a scrub-shrub wetland component. Common emergent vegetation includes, but is not limited to: tussock sedge (*Carex stricta*), soft rush (*Juncus effusus*), rice cut grass (*Leersia oryzoides*), sensitive fern (*Onoclea sensibilis*), tearthumbs (*Polygonum* spp.), jewelweeds (*Impatiens* spp.), arrowheads (*Saggitaria* spp.), skunk cabbage (*Symplocarpus foetidus*), panic grasses (*Panicum spp.*), other sedges (*Carex* spp.), spike rushes (*Eleocharis* spp.), grass-of-Parnassus (*Parnassia glauca*), shrubby cinquefoil (*Dasiphora fruticosa*), sweet-flag (*Acorus calamus*), and in disturbed sites, reed canary grass (*Phalaris arundinacea*) or purple loosestrife (*Lythrum salicaria*). Common scrub-shrub species include alder (*Alnus spp.*), red maple (*Acer rubrum*), willow (*Salix spp.*), tamarack (*Larix laricina*), and in disturbed sites, multiflora rose (*Rosa multiflora*). Some forested wetland habitats are suitable given hydrology, soils and/or historic land use. These forested wetlands include red maple, tamarack, and cedar swamps.

Suitable hydrology and soils are the critical criteria (*i.e.*, the primary determinants of potentially suitable habitat).

 Suitable hydrology, soils and vegetation are necessary to provide the critical wintering sites (soft muck, peat, burrows, root systems of woody vegetation) and nesting habitats (open areas with tussocky or hummocky vegetation) for this species. It is very important to note, however, that one or more of these criteria may be absent from portions of a wetland or wetland complex supporting bog turtles. Absence of one or more criteria does not preclude bog turtle use of these areas to meet important life functions, including foraging, shelter and dispersal.

- If these criteria (suitable soils, vegetation and hydrology) are present in the wetland, then the wetland is considered to be potential bog turtle habitat, regardless of whether or not that portion of the wetland occurring within the project boundaries contains all three criteria. If the wetland is determined to be potential habitat and the project will directly or indirectly impact any portion of the wetland (see Bog Turtle Conservation Zones), then either:
 - Completely avoid all direct and indirect effects to the wetland, in consultation with the Service and appropriate State wildlife agency, OR
 - Conduct a Phase 2 survey to determine the presence of bog turtles.
- The Service and appropriate State wildlife agency (see list) should be sent a copy of survey results for review and comment including: a USGS topographic map indicating location of site; project design map, including location of wetlands and stream and delineation of wetland type (PEM, PSS, PFO, POW) and "designated survey areas"; color photographs of the site; surveyor's name; date of visit; opinion on potential/not potential habitat; a description of the hydrology, soils, and vegetation. A phase 1 report template and field form are available from the States and Service.

BOG TURTLE SURVEY (= Phase 2 survey)

If the wetland(s) are identified as potential bog turtle habitat (see Phase 1 survey), and direct and indirect adverse effects cannot be avoided, conduct a bog turtle survey in accordance with the specifications below. Note that this is *not* a survey to estimate population size or structure; a long-term mark/recapture study would be required for that.

Prior to conducting the survey, contact the appropriate State agency (see attached list) to determine whether or not a scientific collector's permit valid for the location and period of the survey will be required.

The Phase 2 survey will focus on the areas of the wetland that meet the soils, hydrology and vegetation criteria, as defined under the Phase 1 survey guidelines. Those areas that meet the criteria are referred to as "designated survey areas" for Phase 2 and Phase 3 survey purposes.

1. Surveys should only be performed during the period from April 15-June 15. For the Lake Plain Recovery Unit (see Recovery Plan), surveys should only be performed during the period from May 1 to June 30. This coincides with the period of greatest annual turtle activity (spring emergence and breeding) and before vegetation gets too dense to accurately survey. While turtles may be found outside of these dates, a result of no turtles would be considered inconclusive. Surveys beyond June also have a higher likelihood of disruption or destruction of nests or newly hatched young.

³ "Designated survey areas" are those areas of the wetland that meet the soils, hydrology and vegetation criteria for potential bog turtle habitat. These areas may occur within the emergent, scrub-shrub or forested parts of the wetland.

- 2. Ambient air temperature at the surface in the shade should be $\geq 55^{\circ}$ F.
- 3. Surveys should be done during the day, at least one hour after sunrise and no later than one hour before sunset.
- 4. Surveys may be done when it is sunny or cloudy. In addition, surveys may be conducted during and after light rain, provided air temperatures are $\geq 65^{\circ}$ F.
- 5. At least one surveyor must be a recognized qualified bog turtle surveyor⁴, and the others should have some previous experience successfully conducting bog turtle surveys or herpetological surveys in wetlands. To maintain survey effort consistency and increase the probability of encountering turtles, the same surveyors should be used for each wetland.
- 6. A minimum of four (4) surveys per wetland site are needed to adequately assess the site for presence of bog turtles. At least two of these surveys must be performed in May. From April 15 to April 30, surveys should be separated by six or more days. From May 1 to June 15, surveys should be separated by three or more days. The shorter period between surveys during May and June is needed to ensure that surveys are carried out during the optimum window of time (*i.e.*, before wetland vegetation becomes too thick).

Note that bog turtles are more likely to be encountered by spreading the surveys out over a longer period. For example, erroneous survey results could be obtained if surveys were conducted on four successive days in late April due to possible late spring emergence, or during periods of extreme weather because turtles may be buried in mud and difficult to find.

Because this is solely a presence/absence survey, survey efforts at a particular wetland may cease once a bog turtle has been found.

7. Survey time should be at least four (4) to six (6) person-hours per acre of designated survey area per visit. Additional survey time may be warranted in wetlands that are difficult to survey or that have high quality potential habitat. The designated survey area includes all areas of the wetland where soft, mucky-like soils are present, regardless of vegetative cover type. This includes emergent, scrub-shrub, and forested areas of the wetland.

If the cover is too thick to effectively survey using Phase 2 survey techniques alone (*e.g.*, dominated by multiflora rose, reed canary grass, *Phragmites*), contact the Service and State wildlife agency for guidance on Phase 3 survey techniques (trapping) to supplement the Phase 2 effort. In addition, Phase 3 (trapping) surveys may also be warranted if the site is in the Lake Plain-Prairie Peninsula Recovery Unit. Check with the Service or State wildlife agency for further guidance.

consultants.

4

⁴ Searching for bog turtles and recognizing their habitat is a skill that can take many months or years of field work to develop. This level of expertise is necessary when conducting searches in order to ensure that surveys are effective and turtles are not harmed during the survey (*e.g.*, by stepping on nests). Many individuals that have been recognized as qualified to conduct bog turtle surveys obtained their experience through graduate degree research or employment by a state wildlife agency. Others have spent many years actively surveying for bog turtles as amateur herpetologists or

8. Walk quietly through the wetland. Bog turtles will bask on herbaceous vegetation and bare ground, or be half-buried in shallow water or rivulets. Walking noisily through the wetland will often cause the turtles to submerge before they can be observed. Be sure to search areas where turtles may not be visible, including under mats of dead vegetation, shallow pools, underground springs, open mud areas, vole runways and under tussocks. Do not step on the tops of tussocks or hummocks because turtle nests, eggs and nesting microhabitat may be destroyed. Both random opportunistic searching and transect surveys should be used at each wetland.

The following survey sequence is recommended to optimize detection of bog turtles:

- Semi-rapid walk through the designated survey area using visual encounter techniques.
- If no bog turtles are found during visual survey, while walking through site identify highest quality habitat patches. Within these highest quality patches, begin looking under live and dead vegetation using muddling and probing techniques.
- If still no bog turtles are found, the rest of the designated survey area should be surveyed using visual encounter surveys, muddling and probing techniques.
- 9. Photo-documentation of each bog turtle located will be required; a macro lens is highly recommended. The photos should be in color and of sufficient detail and clarity to identify the bog turtle to species and individual. Therefore, photographs of the carapace, plastron, and face/neck markings should be taken of each individual turtle. Do not harass the turtle in an attempt to get photos of the face/neck markings; if gently placed on the ground, most turtles will slowly extend their necks if not harassed. If shell notching is conducted, do the photo-documentation after the notching is done.
- 10. The following information should be collected for each bog turtle: sex, carapace length-straight line and maximum length, carapace width, weight, and details about scars/injuries. Maximum plastron length information should also be collected to differentiate juveniles from adults as well as to obtain additional information on recruitment, growth, and demography.
- 11. Each bog turtle should be marked (*e.g.*, notched, PIT tagged) in a manner consistent with the requirements of the appropriate State agency and/or Service. Contact the appropriate State wildlife agency prior to conducting the survey to determine what type of marking system, if any, should be used.
- 12. All bog turtles must be returned to the point of capture as soon as possible on the same day as capture. They should only be held long enough to identify, measure, weigh, and photograph them, during which time their exposure to high temperatures must be avoided. No bog turtles may be removed from the wetland without permission from the Service and appropriate State agency.
- 13. The Fish and Wildlife Service and appropriate State agency should be sent a copy of survey results for review and concurrence, including the following: dates of site visits; time spent

per designated survey area per wetland per visit; names of surveyors; a site map including wetlands and delineations of designated survey areas; a table indicating the size of each wetland, the designated survey area within each wetland, and the survey effort per visit; a description of the wetlands within the project area (*e.g.*, acreage, vegetation, soils, hydrology); an explanation of which wetlands or portions of wetlands were or were not surveyed, and why; survey methodology; weather per visit at beginning and end of survey (air temperature, wind, and precipitation); presence or absence of bog turtles, including number of turtles found and date, and information and measurements specified in item 10 above; and other reptile and amphibian species found and date.

ADDITIONAL SURVEYS / STUDIES

Proper implementation of the Phase 2 survey protocol is usually adequate to determine species presence or probable absence, especially in small wetlands lacking invasive plant species. Additional surveys, however, may be necessary to determine whether or not bog turtles are using a particular wetland, especially if the Phase 2 survey results are negative but the quality and quantity of habitat are good and in a watershed of known occurrence. In this case, additional surveys (Phase 2 and/or Phase 3 (trapping) surveys), possibly extending into the following field season, may be recommended by the Service or appropriate State agency.

If bog turtles are documented to occur at a site, additional surveys/studies may be necessary to characterize the population (*e.g.*, number, density, population structure, recruitment), identify nesting and hibernating areas, and/or identify and assess adverse impacts to the species and its habitat, particularly if project activities are proposed to occur in, or within 300 feet of, wetlands occupied by the species.

Attachment 1

CONTACT AGENCIES - BY STATE

(April 2006)

STATE	FISH AND WILDLIFE SERVICE	STATE AGENCY	
Connecticut	U.S. Fish and Wildlife Service	Department of Environmental Protection	
	New England Field Office	Env. & Geographic Information Center	
	22 Bridge Street, Unit #1	79 Elm Street, Store Floor, Hartford, CT 06106	
	Concord, NH 03301	(info about presence of bog turtles in or near a project area)	
		Department of Environmental Protection	
		Wildlife Division, Sixth Floor	
		79 Elm Street, Store Floor, Hartford, CT 06106	
		(to get a Scientific Collectors Permit or determine what type	
		of marking system to use)	
Delaware	U.S. Fish and Wildlife Service	Nongame & Endangered Species Program	
	Chesapeake Bay Field Office	Delaware Division of Fish and Wildlife	
	177 Admiral Cochrane Drive	4876 Hay Point Landing Road	
	Annapolis, MD 21401	Smyrna, DE 19977	
Maryland	U.S. Fish and Wildlife Service	Maryland Department of Natural Resources	
<i>j</i>	Chesapeake Bay Field Office	Wildlife & Heritage Division	
	177 Admiral Cochrane Drive	PO Box 68, Main Street	
	Annapolis, MD 21401	Wye Mills, MD 21679	
		Division of Fisheries and Wildlife	
1.1455441145445	New England Field Office	Dept. Fisheries, Wildlife and Env Law Enforcement	
	22 Bridge Street, Unit #1	Rt. 135	
	Concord, NH 03301	Westboro, MA 01581	
New Jersey	U.S. Fish and Wildlife Service	New Jersey Division of Fish and Wildlife	
, , , , , , , , , , , , , , , , , , ,	New Jersey Field Office	Endangered and Nongame Species Program	
	927 North Main Street, Bldg. D-1	143 Van Syckels Road	
	Pleasantville, NJ 08232	Hampton, NJ 08827	
New York	U.S. Fish and Wildlife Service	New York Natural Heritage Program	
TOTAL	3817 Luker Road	Department of Environmental Conservation	
	Cortland, NY 13045	700 Troy-Schenectady Road	
	Cortaina, 1 (1 150 15	Latham, NY 12110-2400	
		(info about presence of bog turtles in or near a project area)	
		NVD CF	
		NY Department of Environmental Conservation	
		Special Licenses Unit	
		50 Wolf Road, Albany, NY 12233	
n 1 :		(for endangered species permit applications)	
Pennsylvania	U.S. Fish and Wildlife Service	Natural Diversity Section	
	Pennsylvania Field Office	Pennsylvania Fish and Boat Commission	
	315 South Allen Street, Suite 322	450 Robinson Lane	
	State College, PA 16801	Bellefonte, PA 16823	

BOG TURTLE COUNTIES OF OCCURRENCE OR LIKELY OCCURRENCE $(April\ 2006)$

STATE	C	COUNTY		
Connecticut	Fairfield	Litchfield		
Delaware	New Castle			
Maryland	Baltimore Carroll	Cecil Harford		
Massachusetts	Berkshire			
New Jersey	Burlington Gloucester Hunterdon Middlesex Monmouth Morris	Ocean Salem Somerset Sussex Union Warren		
New York	Albany Columbia Dutchess Genesee Orange Oswego Putnam	Seneca Sullivan Ulster Wayne Westchester		
Pennsylvania	Adams Berks Bucks Chester Cumberland Delaware Franklin	Lancaster Lebanon Lehigh Monroe Montgomery Northampton Schuylkill York		

¹ This list is valid for one year from the date indicated. It may, however, be revised more frequently if new counties of occurrence are documented. Updates to this list are available from the Service upon request.







NORBERT QUENZER JR.

EDUCATION

B.S., Forest Biology-Wildlife, 1979, State University of New York, College of Environmental Science and Forestry, Syracuse, NY.

A.S., Forest Management, 1977, Columbia-Greene Community College, Hudson, NY.

EMPLOYMENT HISTORY

<u>Vice President/Senior Ecologist</u> - Bagdon Environmental, Delmar, New York. January 1986 to present.

Mr. Quenzer is responsible for managing and conducting wetland studies at Bagdon Environmental. Duties include state and federal wetland delineation; mitigation and restoration plan development; permit application preparation; client/regulatory liaison; and expert testimony. As Senior Ecologist, Mr. Quenzer conducts and supervises ecological evaluations; wildlife/vegetation inventory and analysis; endangered species surveys; and habitat evaluations. Mr. Quenzer has been principal investigator and supervisor of hundreds of wetland and ecological projects during his tenure at Bagdon Environmental.

<u>Interpretive Naturalist</u> - New York State Department of Environmental Conservation, Albany, New York. 1985.

Developed and presented educational programs on the ecological, cultural and historic attributes of the New York State Forest Preserve.

<u>Environmental Biologist</u> - Jason M. Cortell and Associates, Inc., Gladstone, New Jersey. 1982 to 1985.

Primary responsibilities were wetland assessment and wildlife/vegetation inventory and analysis. Additional duties included: aquatic vegetation surveys, macroinvertebrate analysis, electrofishing, field monitoring and analysis of water quality, air quality, noise and meteorological data.

<u>Wildlife Research Assistant</u> - Cornell University, Department of Natural Resources, Highland, New York. 1980 to 1981.

Organized and directed field studies for pine vole (*Microtus pinetorum*) control project in Hudson Valley apple orchards.



PROFESSIONAL MEMBERSHIPS

Association of State Wetland Managers Ecological Society of America New York State Wetlands Forum - Chair (1994-1996) and Founding Member Society of Wetland Scientists – Professional Certification Standards Committee The Wildlife Society

PROFESSIONAL CERTIFICATION AND TRAINING

Certified Professional Wetland Scientist, Society of Wetland Scientists Certified Ecologist, Ecological Society of America Certified Wildlife Biologist, The Wildlife Society Certified Habitat Evaluation Procedures, U.S. Fish and Wildlife Service Federal Wetland Identification and Delineation Techniques

PROFESSIONAL LICENSES

New York State Department of Environmental Conservation

- Scientific Collectors License #LCP01-183
- Endangered Species amendment for Bog Turtles (*Clemmys muhlenbergii*) in Dutchess, Orange, Putnam and Westchester Counties



New York State Department of Environmental Conservation
Division of Fish, Wildlife and Marine Resources - Special Licenses Unit
625 Broadway
Albany, NY 12233-4752

Phone Number (518) 402-8985 Fax Number: (518) 402-8925

NEW YORK STATE FISH AND WILDLIFE LICENSE

License Type: Endangered/Threatened Species: General

License Number: 117

Licensee:

NORBERT QUENZER, JR.
BAGDON ENVIRONMENTAL
25 DELAWARE AVENUE
DELMAR. NY 12054

Fee Amount: \$.00

Effective Date: 03/28/2007

Expiration Date: 03/31/2008

Region: 4 County

County: ALBANY

Home Phone Number: (518) 475-0252

Business Phone Number: (518) 439-8588

Statutory Authority:

4/23/1957

ECL 11-0535

6NYCRR Part 182

6NYCRR Part 175

Conditions:

DOB:

- 1. A. Please read all license conditions BEFORE conducting any activity pursuant to this license.
 - B. The licensee assumes all liability and responsibility for any activities conducted under the authority of this license or any actions resulting from activities authorized by the license.
 - C. This license may be revoked for any of the following reasons:
 - i. licensee provided materially false or inaccurate statements in his or her application, supporting documentation or on required reports;
 - ii. failure by the licensee to comply with any terms or conditions of this license;
 - iii. licensee exceeds the scope of the purpose or activities described in his or her application for this license;
 - iv. licensee fails to comply with any provisions of the NYS Environmental Conservation Law, any other State or Federal laws or regulations of the Department directly related to the licensed activity;
 - v. licensee submits a check, money order or voucher for this license or application for this license that is subsequently returned to the Department for insufficient funds or nonpayment after the license has been issued.
 - D. The renewal of this license is the responsibility of the licensee. This license is deemed expired on the date of expiration listed on the license unless otherwise notified by the Department.
 - E. Direct all questions concerning this license to the Special Licenses Unit (518) 402-8985.



New York State Department of Environmental Conservation
Division of Fish, Wildlife and Marine Resources - Special Licenses Unit
625 Broadway
Albany, NY 12233-4752


Phone Number (518) 402-8985 Fax Number: (518) 402-8925

NEW YORK STATE FISH AND WILDLIFE LICENSE

Conditions:

- 2. A. The licensee and/or designated agents are authorized to collect and possess bog turtles (Clemmys muhlenbergii), for scientific purposes. Collected turtles are to be released at the point of capture as soon as possible following collection of biological information. Turtles may not be removed from the field without prior permission from the Endangered Species Unit (ESU) at (518)-402-8855.
 - B. Turtles may be captured by hand capture or by use of turtle traps in the New York counties of Dutchess, Orange, Putnam, and Westchester. If fixed traps are employed in the capture of turtles, they must be checked no less frequently than once each 24 hours while in operation. Fixed traps must be tagged with the name and address of the licensee.
 - C. Turtles may be marked in the field by file notching of marginal scutes. If notch codes are to be applied to collected turtles, the licensee will first discuss with the ESU the system of codes to be used. All notch codes actually applied to turtles by the licensee are to be reported to the ESU. The licensee will take care to avoid obscuring any prior/existing markings on previously marked turtles.
 - D. The licensee may designate agents to conduct activities authorized by this license. Such designations must be in writing and the licensee must maintain an accurate list of agents designated pursuant to this license and such list must be on file with the NYS DEC Special Licenses Unit. The licensee is responsible for all actions taken by designated agents under this license.
 - E. This license is not a license to trespass and the licensee and/or designated agents must obtain permission from the appropriate landowner prior to conducting activities authorized pursuant to this license.
 - F. The licensee and/or designated agents shall notify the appropriate Regional Environmental Conservation Officer at least 48 hours prior to any collecting activity.
 - G. The licensee shall file with the department on or before the expiration date of this license a report of all activities conducted pursuant to this license during the preceding calendar year.







Appendix G: Breeding Bird Survey Report

Breeding Bird Survey Report Silo Ridge Country Club Town of Amenia, Dutchess County, New York

Prepared for:

The Chazen Companies 356 Meadow Avenue Newburgh, New York

Contact: David B. Tompkins Director/Senior Biologist

Prepared by:

Charles R. Smith, Ph.D. 449 Irish Settlement Road Freeville, NY 13068 (607) 255-3219

September 2007

Breeding Bird Survey Report Silo Ridge Country Club Town of Amenia, Dutchess County, New York

Table of Contents

1.0 Introduction	
1.1 Habitat Descriptions	3
2.0 Evaluation and Search Methods	5
2.1 Breeding Bird Survey Methodology	6
2.2 Resource Review	6
2.3 Breeding Bird Survey Personnel	6
3.0 Literature Review	7
4.0 Findings	8
5.0 Conclusions	10
6.0 References	14

<u>Tables</u>

Table 1 – Survey Dates, Surveyors, Search Times and Total Search Hours

Table 2 - Weather Conditions (Air Temperature, Cloud Cover and Wind Speed)

Appendices

Appendix A – New York State Breeding Bird Atlas Data

Appendix B – Audubon 2002 WatchList Species

Appendix C – Resumes

<u>Figures</u>

Figure 1 – Site Location and Topography

Figure 2 – Breeding Bird Survey Routes

1.0 Introduction

At the request of The Chazen Companies (TCC), I was contracted to assist TCC biologists in conducting a breeding bird survey on the properties of the Silo Ridge Country Club. The purpose of the breeding bird survey was to detect, identify, and inventory actually or potentially breeding bird species located at the existing golf course and areas which are proposed to be affected, and to determine if any endangered, threatened, and/or special concern species are located at the site. Birds were identified either visually, or by their songs or calls, or by both methods. The site is located in the Town of Amenia, Dutchess County, New York, as shown on the attached location map (Figure 1).

The bird inventory was conducted over a period of four days in June 2007 (see Table 1). During the survey, the area search method was employed and all land-cover types and habitats on the site were visited. The land-cover and habitat types which were searched at the site included forested areas (e.g., successional hardwood forest, beech-maple mesic forest, and chestnut oak forest), wetlands (e.g., shallow emergent marsh, red maple swamp, shrub swamp, highbush blueberry bog thicket, common reed/purple loosestrife marshes, and created ponds), open areas (e.g., mowed lawn/golf course and successional old fields), and transition zones among these habitats. Brief descriptions of these habitat types are presented in section 1.1, Habitat Descriptions.

Table 1 Breeding Bird Survey Effort Summary

Search Dates	Surveyors ¹	Search Times	Search Hours (Person Hours)
6-11-07	CS, SF, JT CS	5:15 – 13:15 16:00 – 17:30	8.0 X 3 = 24.0 hrs 1.5 X 1 = 1.5 hrs
6-12-07	CS, SF, JT	5:15 – 11:15	6.0 X 3 = 18 hrs
6-25-07	CS, DT, JT	5:15 – 12:45	7.5 X 3 = 22.5 hrs
6-26-07	CS, JT	5:15 – 11:45	6.5 X 2 = 13 hrs

Total Search Hours = 79.0

DT = David Tompkins

JT = Jason Tourscher

Table 2
Breeding Bird Survey Weather Summary

	J		<u> </u>
Date	Air Temp	Cloud Cover	Wind Speed
6-11-07	60 – 75°F	< 50%	0-10 mph
6-12-07	60 – 75°F	< 50%	0-10 mph
6-25-07	60 – 70°F	< 25%	0-5 mph
6-26-07	70 – 85°F	>75%	0-5 mph

¹ CS = Dr. Charlie Smith SF = Steven Finch

1.1 Habitat Descriptions

Forested Habitats

Successional hardwood forest – This habitat type is located in the northern and central portions of the site. The dominant species observed within this forested community includes sugar maple (*Acer saccharum*), red maple (*Acer rubrum*), red oak (*Quercus rubra*), and white oak (*Quercus alba*) in the overstory; tartarian honeysuckle (*Lonicera tatarica*) and multiflora rose (*Rosa multiflora*) in the understory; and garlic mustard (*Alliaria petiolata*) as ground cover.

Beech-maple mesic forest – This habitat type is located in the western portion of the site, along the base of the ridge, and north of the clubhouse. The dominant vegetative species observed within this forested community includes sugar maple, paper birch (*Betula papyrifera*), American beech (*Fagus grandifolia*), mixed oaks, red trillium (*Trillium erectum*) and wild columbine (*Aquilegia canadensis*).

Chestnut oak forest – This habitat type is located on the top of the ridge in the western portion of the site. The dominant vegetative species observed within this forested community includes chestnut oaks (*Quercus montana*) and mixed oaks in the overstory, and mountain laurel (*Kalmia latifolia*) and low bush blueberry (*Vaccinium angustifolium*) in the understory.

Wetland Habitats

Common reed/purple loosestrife marsh – This habitat type is located throughout Wetland L and along a drainage swale located approximately 200 feet north of the entrance road. The dominant vegetative species observed includes common reed (*Phragmites australis*), purple loosestrife (*Lythrum salicaria*), and cattail (*Typha latifolia*).

Highbush blueberry bog thicket – This habitat type is located along the ridge located in the western portion of the property. The dominant vegetative species includes highbush blueberry (*Vaccinium corymbosum*), mountain laurel (*Kalmia latifolia*), cinnamon fern (*Osmunda cinnamomea*), and sphagnum moss (*Sphagnum* spp.).

Red maple swamp – This habitat type is scattered throughout the site. It was primarily located along the northeastern site boundary, base of the ridge, and in the western portion of Wetland L. The dominant vegetative species includes red maple, eastern cottonwood (*Populus deltoides*), red osier dogwood (*Cornus sericea*), silky dogwood (*Cornus amomum*), skunk cabbage (*Symplocarpus foetidus*), and marsh fern (*Thelypteris palustris*).

Shallow emergent marsh – This habitat type is scattered throughout several small areas within the golf course in the south-central portion of the site and throughout portions of

NYSDEC wetland AM-15, which is located in the eastern portion of the site. The dominant vegetative species includes broadleaf cattail, purple loosestrife, and skunk cabbage.

Shrub swamp – This habitat type is located along the western edge of Wetland L. The dominant vegetative species includes includes tartarian honeysuckle, silky dogwood, red osier dogwood, marsh fern, and skunk cabbage.

Open Habitats

Mowed lawn – This habitat type consists of the golf course lawns. Mixed grasses were located throughout this community. The majority of the vegetation is less than six inches tall.

Successional old field – This habitat type is located throughout the northern and southern portions of the site. The dominant vegetative species observed includes bluegrass (*Poa* spp.), panicgrass (*Panicum* spp.), clover (*Trifolium* spp.), and Queen Anne's lace (*Daucus carota*). The herbaceous vegetation is approximately 2-3 feet tall.



Silo Ridge Resort Community

Site Location Map

Source: USGS Topographic Map. 1958 (photorevised 1984). Amenia Quadrangle.

Town of Amenia, Dutchess County, New York

1 inch equals 2,000 feet

Figure

Drawn by: JFT

2.0 Evaluation and Search Methods

2.1 Breeding Bird Survey Methodology

In conducting this survey, the area search method was employed and all land-cover types and habitats on the site were visited. Randomly walked transects were used to search each area (see Figure 2). A digital pedometer was used to measure the distance traversed. Random listening stations, within each habitat type, were also used to increase the chances of detecting species. Each bird species detected and their associated habitat type were recorded. All site visits were conducted by myself and at least one TCC biologist. These methods are the same as typically employed in breeding bird atlases (NYSDEC 2007, Smith 1990). Atlas procedures have been extensively peer-reviewed, both in North America and around the world.

It should be noted that an effort of eight hours in the field for a breeding bird atlas block of nine square miles is typical. Furthermore, for a Breeding Bird Survey Route, which is an automobile roadside survey of 24.5 miles in length, an investment of 2.5 observation hours is typical. During the Survey conducted at the site, 79.5 hours of effort (25.5 hours by me) were expended and 27 miles were walked. For an area the size of the Silo Ridge Country Club Project, the effort expended in inventorying breeding birds was both intensive and extensive, compared to other breeding bird inventory methods.

2.2 Resource Review

Several resources were reviewed prior to conducting the survey. These resources include the following:

- Site map, USGS Topographic Map, and 2004 Aerial orthophoto
- New York Breeding Bird Atlas Data (1980-1985 and 2000-2005)
- Audubon WatchList

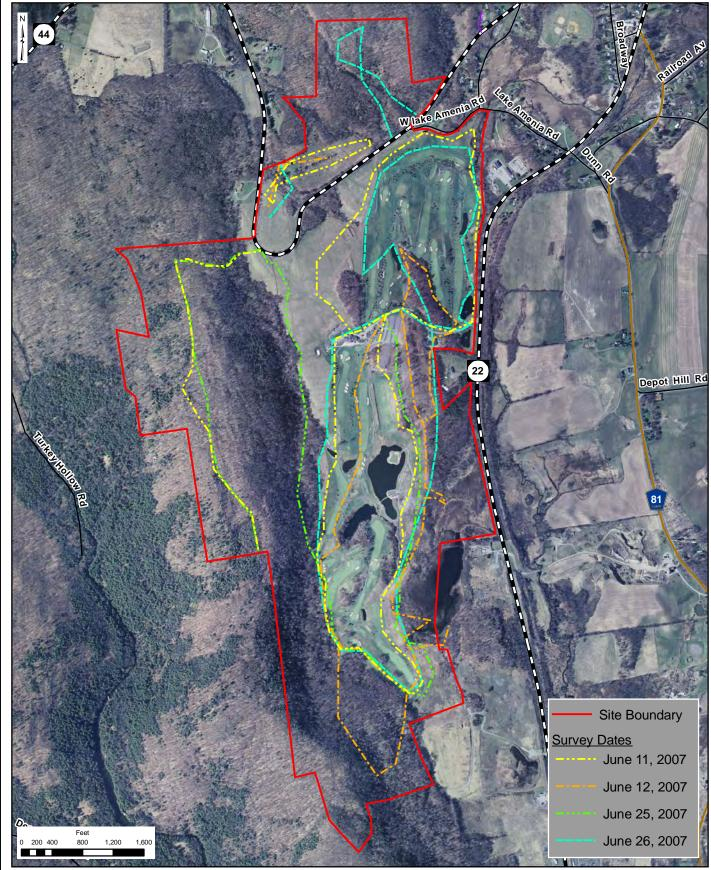
2.3 Breeding Bird Survey Personnel

<u>Charles R. Smith, Ph.D.</u> – Cornell University Senior Research Associate, Ornithologist – Supervising Surveys

<u>David B. Tompkins, MS.</u> – The Chazen Companies Senior Director, Environmental & Ecological Services Certified Wildlife Biologist – The Wildlife Society

<u>Jason F. Tourscher, MS.</u> – The Chazen Companies Biologist/Wetland Scientist Certified Associate Ecologist – Ecological Society of America

<u>Steven A. Finch</u> – The Chazen Companies Wetland Scientist/Biologist





Silo Ridge Resort Community

Breeding Bird Survey

Town of Amenia, Dutchess County, New York

Source: NYS Office of Technology 2004 Orthophoto

1 inch equals 1,250 feet

Figure 2

3.0 Literature Review

Prior to conducting the Survey, New York State Breeding Bird Atlas data were researched to determine if any ETS bird species were reported in the vicinity of the site. Based on the Second New York Breeding Bird Atlas (2000-2005), 89 species were reported from Block 6163C, an area of nine square miles, within which the site is located. None of the species reported are classified in New York as an ETS species. It should be noted that during the First New York Breeding Bird Atlas (1980-1985), one ETS bird species, a Northern Goshawk, was detected within Block 6163. As the exact locations of species are not reported in the Atlas, it is not known if this species was reported at the site.

Following the Survey, the 2002 Audubon WatchList (National Audubon Society 2007) was reviewed to determine if any watch list species were recorded at the site. At least 31 species on the watch list are known to occur in New York as breeders, winterers, or migrants. Several watch list species were recorded at the site. These species are discussed in the following sections.

4.0 Findings

During the Survey, seventy-nine species of birds were detected and identified at the site. These species were detected within several different habitats, including mowed lawns, open water, wetlands, secondary forest, shrublands, riparian corridors, old fields, and transition zones between these habitats. Most of the species are common; however, six species listed on the Audubon WatchList 2002 (National Audubon Society 2007) were recorded at the site. These watchlist species include American Woodcock (*Scolopax minor*), Blue-winged Warbler (*Vermivora pinus*), Prairie Warbler (*Dendroica discolor*), Willow Flycatcher (*Empidonax traillii*), Wood Thrush (*Hylocichla mustelina*), and Wormeating Warbler (*Helmitheros vermivorus*). A list of species that have been detected during the Survey, along with the habitat where they were predominantly observed, is presented below.

Mowed Lawn (*denotes a flyover)

A total of 19 species were detected within the mowed lawn habitat (e.g., golf course and lawn of home located in the northern portion of the site). These species include Cedar Waxwing (Bombycilla cedrorum), Turkey Vulture* (Cathartes aura), Killdeer (Charadrius vociferous), American Crow (Corvus brachyrhynchos), Barn Swallow (Hirundo rustica), Baltimore Oriole (Icterus galbula), Orchard Oriole (Icterus spurius), Common Merganser* (Mergus merganser), Northern Mockingbird (Mimus polyglottus), Brown-headed Cowbird (Molothrus ater), Common Grackle (Quiscalus quiscula), Bank Swallow (Riparia riparia), Eastern Bluebird (Sialia sialis), European Starling (Sturnus vulgaris), Tree Swallow (Tachycineta bicolor), House Wren (Troglodytes aedon), American Robin (Turdus migratorius), Eastern Kingbird (Tyrannus tyrannus), and Mourning Dove (Zenaida macroura). It should be noted that the Fish Crow was detected by a TCC biologist during a supplemental ecological assessment.

In addition, five species were detected around the clubhouse, silos, and accessory buildings. House Finches (*Capodacus mexicanus*) and House Sparrows (*Passer domesticus*) were observed at the clubhouse; Rock Pigeon (*Columba livia*) and Chimney Swift (*Chaetura pelagica*) were observed in the immediate vicinity of the Silos located in the northern portion of the site, and at least three Eastern Phoebe (*Sayornis phoebe*) nests were observed at the accessory buildings.

Open Water

A total of five species were detected within open water habitat. This habitat includes portions of Wetland L and the created golf course ponds. The species observed within this habitat include Wood Duck (*Aix sponsa*), Mallard (*Anas platyrhynchos*), Canada Goose (*Branta canadensis*), Green Heron (*Butorides virescens*), and Belted Kingfisher (*Ceryle alcyon*).

Emergent Wetlands

Two species were detected within onsite emergent wetlands. This habitat is primarily located within portions of Wetland L. It includes shallow emergent marsh and common reed/purple loosestrife wetlands. The species detected within this community type include Red-winged Blackbird (*Agelaius phoeniceus*) and Swamp Sparrow (*Melospiza georgiana*).

Forested Wetlands

Two species were detected within this community type. This community type includes red maple hardwood swamps and shrub swamps, which were primarily located in the vicinity of Wetland L. The species detected within this community type include Willow Flycatcher (*Empidonax traillii*) and Common Yellowthroat (*Geothlypis trichas*).

Secondary Forests

A total of 34 species were detected within the secondary forests which are located along the ridge, "forested islands" within the golf course, and in the northern and eastern portions of the site. Ecological communities such as beech-maple mesic forest, chestnutoak forest, and successional hardwood forest are included within this habitat description. For a more detailed description of each species general location (e.g., Top of Ridge, Forested Islands, etc.), please review TCC's Supplemental Ecological Assessment Report, dated August 23, 2007. The species detected within this habitat include Tufted Titmouse (Baeolophus bicolor), Red-tail Hawk (Buteo jamaicensis), Northern Cardinal (Cardinalis cardinalis), Purple Finch (Carpodacus purpureus), Veery (Catharus fuscescens), Hermit Thrush (Catharus guttatus), Northern Flicker (Colaptes auratus), Eastern Wood-Pewee (Contopus virens), Blue Jay (Cyanocitta cristata), Pileated Woodpecker (Dryocopus pileatus), Least Flycatcher (Empidonax minimus), Worm-eating Warbler, Wood Thrush, Redbellied Woodpecker (Melanerpes carolinus), Wild Turkey (Meleagris gallopavo), Black-andwhite Warbler (Mniotilta varia), Great Crested Flycatcher (Myiarchus crinitus), Rosebreasted Grosbeak (*Pheucticus Iudovicianus*), Downy Woodpecker (*Picoides pubescens*), Hairy Woodpecker (Picoides villosus), Eastern Towhee (Pipiio erythrophthalmus), Scarlet Tanager (*Piranga olivacea*), Black-capped Chickadee (Poecile atricapilla), Blue-gray Gnatcatcher (*Polioptila caerulea*), American Woodcock, Ovenbird (*Seiurus aurocapillus*), American Redstart (*Setophaga ruticilla*), White-breasted Nuthatch (*Sitta carolinensis*), Yellow-bellied Sapsucker (*Sphyrapicus varius*), Carolina Wren (*Thryothorus Iudovicianus*), Brown Thrasher (*Toxostoma rufum*), Yellow-throated Vireo (*Vireo flavifrons*), Warbling Vireo (*Vireo gilvus*), and Red-eyed Vireo (*Vireo olivaceus*).

Shrublands

A total of nine species were recorded within this habitat type. This habitat was generally located along the eastern border of the golf course, in the southern portion of the site, and along the southern portion of the forested area located in the northern portion of the site. The species detected within this habitat include American Goldfinch (*Carduelis tristis*), Prairie Warbler (*Dendroica discolor*), Chestnut-sided Warbler (*Dendroica pensylvanica*), Yellow Warbler (*Dendroica petechia*), Gray Catbird (*Dumetella carolinensis*), Indigo Bunting (*Passerina cyanea*), Chipping Sparrow (*Spizella passerina*), Field Sparrow (*Spizella pusilla*), and Blue-winged Warbler (*Vermivora pinus*).

Old Fields

A total of three species were recorded within the old field habitat. This habitat is located primarily north of the golf course and immediately north of Route 44. The species detected within this habitat include Ruby-throated Hummingbird (*Archilochus colubris*), Common Raven (*Corvus corax*), and Song Sparrow (*Melospiza melodia*).

According to TCC's previous ecological assessment and their work conducted during a supplemental ecological assessment, Cooper's Hawk (*Accipiter striatus*), Great Blue Heron (*Ardea herodias*), Red-shouldered Hawk (*Buteo lineatus*), Great Horned Owl (*Bubo virginianus*), Black Vulture (*Coragyps atratus*), Fish Crow (*Corvus ossifragus*), Palm Warbler (*Dendroica palmarum*), and a Virginia Rail (*Rallus limicola*) were also detected at the site. Cooper's Hawk and Red-shouldered Hawk are listed as special concern species in New York State and it is probable that the Palm Warbler was a late migrant.

5.0 Conclusions

In total, 79 species of birds were recorded at the site during the breeding bird survey. The mix of habitats observed on the site contributes to the variety of summer bird species (breeding status was not confirmed) detected during the Survey. During the Survey, no New York State listed ETS species were detected within the site. However, TCC biologists have previously observed Cooper's Hawk and Red-shouldered Hawk onsite during an ecological assessment conducted in 2005/2006. These species are listed as special concern species in New York. It should be noted that New York State listed special concern species are given no special NYSDEC protection. As these species were not detected during this survey, they most likely do not have nests within the site.

During the survey, six Audubon WatchList (National Audubon Society 2007) species were identified at the site. They include American Woodcock, Blue-winged Warbler, Prairie

Warbler, Willow Flycatcher, Wood Thrush, and Worm-eating Warbler. Audubon WatchList species are separated into three categories: red, yellow, and green, with "red" species facing the greatest conservation threats. All the WatchList species recorded at the site are listed as category "yellow" species, which means their populations are declining but at a rate slower than category red species. Audubon also notes that their category yellow species are based upon species already identified as moderate to moderate high priority by Partners in Flight. Partners in Flight is a cooperative conservation group involving partnerships among federal, state, and local government agencies, philanthropic foundations, professional organizations, conservation groups, industry, the academic community, and private individuals. However, one should use caution in interpreting the Audubon WatchList. It is important to note that the extent to which the Audubon WatchLlist has been peer-reviewed by professional scientists not affiliated with National Audubon is not reported on their web site. The Audubon WatchList web site also does not describe in detail sufficient for reproduction by independent scientists the methods used in developing their WatchList. Further, the methods used by Partners in Flight to develop their list of species, which Audubon includes in their category yellow, have been peerreviewed by a team of professionals and found deficient in several respects (Beissinger et al. 2000).

Among the Audubon WatchList species detected on the site, American Woodcock, Bluewinged Warbler, Prairie Warbler, and Willow Flycatcher are species of late successional oldfields, where some invasion by shrubs and saplings has occurred. Wood Thrush and Worm-eating Warbler are species of forested habitats (successional hardwood forest, beech-maple mesic forest, and chestnut oak forest on this site). All of these species were detected relatively infrequently on the site, with only one or two singing males detected or observed in all cases.

Among the WatchList species, Wood Thrush and Worm-eating Warbler are species of interior forested habitats and are unlikely to be measurably affected by construction activities at the interface between forested habitats and the golf course. It is possible that some of the Audubon WatchList species associated with early to mid-successional habitats could be adversely affected if the areas of those habitats were reduced. However, it also is important to realize that some of the Audubon WatchList species could disappear from the site simply as a result of random events (e.g. mortality during migration, predation, disease, or other factors), because of their rarity on the site relative to other bird species. If their disappearance were coincident with construction on the site, it would not be possible to determine whether their absence was related to habitat modification resulting from construction or not, or from a lack of detectability by inexperienced observers. Also, some reviewers have expressed concern about the extent to which "edge species" may proliferate on the site. As our studies of birds and their habitats have advanced, we need to modify or possibly even discard older concepts of habitat associations for some species. For example, many ornithologists long have considered the Ovenbird (Seiurus aurocapillus) to be the quintessential area-sensitive, forest interior species (Van Horn and Donovan 1994). However, recently published work (Morton 2005) showed that more

complex forces, such as predation, require our perceptions of a forest interior species to be contextually qualified. Morton's work showed successful use of forest edges for nesting when Ovenbirds are confronted with forest interior predator pressure from eastern chipmunk (*Tamias striatus*). In settings where chipmunk densities and predation on eggs and nestlings were higher in the forest interior than at the forest edge, Morton (2005) reported more Ovenbirds nesting at the forest edges, with greater productivity of young. In this context, the Ovenbird was a successful "edge species." Birds are perhaps more adaptable than we fully understand, and some studies (O'Connor 1986) also have demonstrated that bird species will occupy a wider range of habitats, including some types judged to be sub-optimal, at higher population densities than at lower densities. These studies show clearly that the effects of changing patterns of land-use and patterns of ecological succession have to be evaluated both temporally and spatially in a more complicated landscape.

During the construction of the proposed golf course and accompanying facilities, wildlife species (including birds) in the surrounding area will be disturbed. These highly mobile species will likely avoid construction areas and will most likely relocate to other areas of suitable habitat nearby. Due to the rural nature of the surrounding community, many areas of potential suitable habitat are available for these displaced species. Following construction, a full compliment of avifauna is expected to recolonize the golf course area. In fact, if vegetated buffers are provided around open water areas, there is the potential to increase the number of species which utilize the golf course area.

There also may be cost-effective opportunities to increase species variety by enhancing use of the site by birds and other wildlife. Avoiding the use of invasive, non-native shrubs as landscaping plants could benefit a number of species of shrub-nesting birds (e.g. Gray Catbird, Northern Cardinal, Song Sparrow). Many invasive plant species respond to disturbances which result from human activities, often in the contexts of land-use changes, plant succession, habitat fragmentation, and the associated habitat changes at local scales and ecoregional scales. Managing invasive, non-native plants is one of the great conservation challenges of the Twenty-first century. Only a few studies of the effects of invasive, non-native plants on birds have been published, and none of them based on studies done in New York. A study in Illinois (Schmidt and Whelan 1999) concluded that nests of American Robin (Turdus migratorius) placed in a non-native Amur honeysuckle (Lonicera maackii) and in buckthorn (Rhamnus cathartica) experienced greater nest predation than robin nests in native shrubs (Crataegus spp. and Viburnum spp.) or native trees. Schmidt and Whelan (1999) believed that the higher predation resulted from a combination of lower nest height, an absence of sharp thorns on the nonnative species, and a branching structure that facilitated predator movement within the non-native species.

Borgman and Rodewald (2004), based upon their work in Ohio, reported that nests of Northern Cardinal (*Cardinalis cardinalis*) and American Robin (*Turdus migratorius*) placed in exotic shrubs, including honeysuckles (*Lonicera maackii* and *L. tatarica*) and multiflora

rose (*Rosa multiflora*), experienced greater predation than nests in native plant species. Borgman and Rodewald (2004) concluded that the lower height and branching structure of those shrub species make nests especially vulnerable to climbing mammalian predators, like raccoon (*Procyon lotor*), opossum (*Didelphis virginiana*), eastern chipmunk (*Tamias striatus*), and possibly even mice (*Peromyscus spp.*) and snakes, which can climb such shrubs more easily.

Other, cost-effective ways to enhance opportunities for birds and other wildlife include the following:

- The landscaping around buildings on the site could be designed to incorporate use of native, herbaceous plants and shrubs that are attractive to both birds and butterflies. If non-native, invasive shrubs are avoided and removed (e.g., Tartarian honeysuckle, multiflora rose), nesting and foraging opportunities for birds could be improved. Planting perennials attractive to hummingbirds and butterflies easily could enhance opportunities for viewing those animals.
- Adding suitably designed nest boxes for Eastern Bluebird and American Kestrel could enhance the presence of these species on the site. At this time, Eastern Bluebird already occurs on the site, but American Kestrel was not detected during the Survey.
- If possible, the golf course should be redesigned to add an unmowed buffer around open water. Emergent aquatic plants should be encouraged and opportunities for enhancement of dragonfly and damselfly variety could be incorporated into the design. Dragonflies have the added advantage of feeding upon mosquitoes and black flies, among other insects.

Incorporation of these and other simple, cost effective landscape design considerations into redesigning the golf course also could contribute to advertising and promotion of the site as ecologically friendly and providing amenities for its patrons that other courses do not provide.

Overall, as currently conceived, it is unlikely that the redesign of the Silo Ridge Country Club will affect directly, in any clearly measurable way, the variety of breeding birds detected on the site. Following development, open space areas such as the ridge, open fields in the northern and southern portions of the site, forested "islands" within the golf course, and the wetlands and watercourse likely still will accommodate most of the species currently using the Site.

6.0 References

Beissinger, S.R., J.M. Reed, J.M. Wunderle Jr, S.K. Robinson, D.M. Finch. 2000. Report of the AOU Conservation Committee on the Partners in Flight Species Prioritization Plan. Auk. 117(2): 549-561.

New York State Department of Environmental Conservation. 2007. New York State Breeding Bird Atlas. http://www.dec.ny.gov/animals/7312.html.

Borgmann, K.L. and A.D. Rodewald. 2004. Nest predation in an urbanizing landscape: the role of exotic shrubs. Ecological Applications 14(6): 1757-1765.

National Audubon Society. 2002. Audubon WatchList 2002. http://www.audubon.org/bird/watch/.

O'Connor, R.J. 1986. Dynamical aspects of avian habitat use. In J. Verner, M.L. Morrison, and C.J. Ralph (eds), Wildlife 2000: Modeling Habitat Relationships of Terrestrial Vertebrates. University of Wisconsin Press, Madison, WI.

Schmidt, K.A. and C.J. Whelan. 1999. Effects of exotic *Lonicera* and *Rhamnus* on songbird nest predation. Conservation Biology 13(6): 1502-1506.

Smith, C.R. (ed.) 1990. *Handbook for Atlasing American Breeding Birds*. Vermont Institute of Natural Science, Woodstock, VT. 70 pp. (Spanish translation available for use in Central and South America).

Van Horn, M.A. and T. Donovan. 1994. Ovenbird (*Seiurus aurocapillus*). In Birds of North America, No. 88 (A. Poole and F. Gill, eds.) Academy of Natural Sciences and American Ornithologists' Union, Philadelphia, PA and Washington, DC.

Morton, E.S. 2005. Predation and variation in breeding habitat use in the ovenbird, with special reference to breeding habitat selection in northwestern Pennsylvania. Wilson Bulletin. 117: 327-456.

Appendix A: New York State Breeding Bird Atlas Data





Block 6163C 2000-2005

Navigation Tools	Block 6163C Summary		
Perform Another Search	Total Species:	89	
Show All Records	Possible:	31	
Sort by Field Card Order	Probable:	14	
Sort by Taxonomic Order	Confirmed:	44	
View 1985 Data			

Click on column heading to sort by that category.

List of Species Breeding in Atlas Block 6163C

Common Name	Scientific Name	Behavior Code	Date	NY Legal Status
Spotted Sandpiper	Actitis macularia	X1	7/18/2001	Protected
Red-winged Blackbird	Agelaius phoeniceus	FY	6/3/2004	Protected
Wood Duck	Aix sponsa	FL	7/20/2004	Game Species
Mallard	Anas platyrhynchos	X1	6/3/2004	Game Species
Ruby-throated Hummingbird	Archilochus colubris	X1	7/12/2000	Protected
Great Blue Heron	Ardea herodias	X1	7/12/2000	Protected
Tufted Titmouse	Baeolophus bicolor	FL	7/12/2000	Protected
Cedar Waxwing	Bombycilla cedrorum	NE	7/3/2002	Protected
Canada Goose	Branta canadensis	FL	5/17/2004	Game Species
Great Horned Owl	Bubo virginianus	NE	4/20/2005	Protected
Red-tailed Hawk	Buteo jamaicensis		7/16/2003	Protected
Northern Cardinal	Cardinalis cardinalis	FL	7/14/2004	Protected
American Goldfinch	Carduelis tristis	X1	7/12/2000	Protected
House Finch	Carpodacus mexicanus	FL	7/20/2004	Protected
Purple Finch	Carpodacus purpureus	X1	5/29/2004	Protected
Turkey Vulture	Cathartes aura	X1	7/12/2000	Protected
Veery	Catharus fuscescens	NY	7/18/2001	Protected
Belted Kingfisher	Ceryle alcyon	S2	7/20/2004	Protected
Chimney Swift	Chaetura pelagica	X1	7/18/2001	Protected
Killdeer	Charadrius vociferus	DD	6/3/2004	Protected
Black-billed Cuckoo	Coccyzus erythropthalmus	X1	7/18/2001	Protected
Northern Flicker	Colaptes auratus	X1	7/18/2001	Protected
Rock Pigeon	Columba livia	X1	6/3/2004	Unprotected
Eastern Wood-Pewee	Contopus virens	X1	7/12/2000	Protected
Black Vulture	Coragyps atratus	X1	7/14/2004	Protected
American Crow	Corvus brachyrhynchos	B2	3/14/2004	Game Species
Common Raven	Corvus corax		6/13/2001	Protected
Blue Jay	Cyanocitta cristata	X1	7/12/2000	Protected
Prairie Warbler	Dendroica discolor	X1	6/3/2004	Protected

Blackburnian Warbler	Dendroica fusca	FL	7/12/2000	Protected
Chestnut-sided Warbler	Dendroica pensylvanica	X1	6/3/2004	Protected
Yellow Warbler	Dendroica petechia	P2	5/17/2004	Protected
Black-throated Green Warbler	Dendroica virens	FY	7/14/2004	Protected
Bobolink	Dolichonyx oryzivorus	T2	6/3/2004	Protected
Pileated Woodpecker	Dryocopus pileatus	X1	7/16/2003	Protected
Gray Catbird	Dumetella carolinensis	FY	6/8/2004	Protected
Least Flycatcher	Empidonax minimus	FY	7/14/2004	Protected
Willow Flycatcher	Empidonax traillii	X1	7/18/2001	Protected
Acadian Flycatcher	Empidonax virescens	S2	7/20/2004	Protected
American Kestrel	Falco sparverius	X1	7/20/2004	Protected
Common Yellowthroat	Geothlypis trichas	FY	7/12/2000	Protected
Worm-eating Warbler	Helmitheros vermivorus	X1	7/16/2003	Protected
Barn Swallow	Hirundo rustica	FL	7/20/2004	Protected
Wood Thrush	Hylocichla mustelina	FY	7/14/2004	Protected
Baltimore Oriole	lcterus galbula	P2	5/17/2004	Protected
Dark-eyed Junco	Junco hyemalis	FY	7/14/2004	Protected
Red-bellied Woodpecker	Melanerpes carolinus	X1	7/12/2000	Protected
Swamp Sparrow	Melospiza georgiana	X1	5/17/2004	Protected
Song Sparrow	Melospiza melodia	P2	5/17/2004	Protected
Northern Mockingbird	Mimus polyglottos	FL	7/20/2004	Protected
Black-and-white Warbler	Mniotilta varia	X1	7/14/2004	Protected
Brown-headed Cowbird	Molothrus ater	FL	8/11/2001	Protected
Great Crested Flycatcher	Myiarchus crinitus	X1	7/14/2004	Protected
House Sparrow	Passer domesticus	FL	7/20/2004	Unprotected
Savannah Sparrow	Passerculus sandwichensis	T2	6/3/2004	Protected
Indigo Bunting	Passerina cyanea	FL	7/20/2004	Protected
Ring-necked Pheasant	Phasianus colchicus	X1	6/3/2004	Game Species
Rose-breasted Grosbeak	Pheucticus ludovicianus		7/20/2004	Protected
Downy Woodpecker	Picoides pubescens	X1	7/12/2000	Protected
Eastern Towhee	Pipilo erythrophthalmus	X1	7/18/2001	Protected
Scarlet Tanager	Piranga olivacea	S2.	7/14/2004	Protected
Black-capped Chickadee	Poecile atricapillus		7/14/2004	Protected

Blue-gray Gnatcatcher	Polioptila caerulea	X1	5/17/2004	Protected
Common Grackle	Quiscalus quiscula	FY	6/3/2004	Protected
Bank Swallow	Riparia riparia	NY	5/29/2004	Protected
Eastern Phoebe	Sayornis phoebe	NY	7/18/2001	Protected
Ovenbird	Seiurus aurocapilla	FY	7/18/2001	Protected
Louisiana Waterthrush	Seiurus motacilla	FY	7/18/2001	Protected
American Redstart	Setophaga ruticilla	FL	7/12/2000	Protected
Eastern Bluebird	Sialia sialis	FY	5/29/2004	Protected
White-breasted Nuthatch	Sitta carolinensis	X1	7/18/2001	Protected
Yellow-bellied Sapsucker	Sphyrapicus varius	ON	5/17/2004	Protected
Chipping Sparrow	Spizella passerina	NY	6/13/2001	Protected
Field Sparrow	Spizella pusilla	S2	7/20/2004	Protected
Northern Rough-winged Swallow	Stelgidopteryx serripennis	ON	6/3/2004	Protected
Eastern Meadowlark	Sturnella magna	S2	6/3/2004	Protected
European Starling	Sturnus vulgaris	FY	6/3/2004	Unprotected
Tree Swallow	Tachycineta bicolor	FL	7/20/2004	Protected
Carolina Wren	Thryothorus ludovicianus	X1	7/14/2004	Protected
House Wren	Troglodytes aedon	FL	7/20/2004	Protected
Winter Wren	Troglodytes troglodytes	FL	7/13/2005	Protected
American Robin	Turdus migratorius	NY	8/11/2001	Protected
Eastern Kingbird	Tyrannus tyrannus	FL	7/20/2004	Protected
Blue-winged Warbler	Vermivora pinus	X1	5/17/2004	Protected
Yellow-throated Vireo	Vireo flavifrons	P2	5/17/2004	Protected
Warbling Vireo	Vireo gilvus	S2	6/3/2004	Protected
Red-eyed Vireo	Vireo olivaceus	FY	7/14/2004	Protected
Blue-headed Vireo	Vireo solitarius	FY	6/12/2002	Protected
Mourning Dove	Zenaida macroura	P2	6/3/2004	Protected





Block 6163C 1980-1985

Navigation Tools	Block 6163C Summary		
Perform Another Search	Total Species:	81	
Sort by Field Card Order	Possible:	13	
Sort by Taxonomic Order	Probable:	26	
View 2000 Data	Confirmed:	42	

Click on column heading to sort by that category.

List of Species Breeding in Atlas Block 6163C

Common Name	Scientific Name	Behavior Code	Date	NY Legal Status
Northern Goshawk	Accipiter gentilis	NY	1983	Protected-Special Concern
Red-winged Blackbird	Agelaius phoeniceus	NY	1983	Protected
Wood Duck	Aix sponsa		1984	Game Species
Mallard	Anas platyrhynchos	-	1983	Game Species
Ruby-throated Hummingbird	Archilochus colubris	X1	1983	Protected
Great Blue Heron	Ardea herodias	NY	1985	Protected
Tufted Titmouse	Baeolophus bicolor	S2	1983	Protected
Cedar Waxwing	Bombycilla cedrorum	X1	1983	Protected
Ruffed Grouse	Bonasa umbellus	FL	1981	Game Species
Canada Goose	Branta canadensis	NE	1983	Game Species
Red-tailed Hawk	Buteo jamaicensis	NE	1983	Protected
Green Heron	Butorides virescens	FL	1985	Protected
Northern Cardinal	Cardinalis cardinalis	T2	1984	Protected
American Goldfinch	Carduelis tristis	X1	1983	Protected
House Finch	Carpodacus mexicanus	FY	1983	Protected
Turkey Vulture	Cathartes aura	X1	1985	Protected
Veery	Catharus fuscescens	S2	1984	Protected
Brown Creeper	Certhia americana	X1	1985	Protected
Belted Kingfisher	Ceryle alcyon	X1	1983	Protected
Chimney Swift	Chaetura pelagica	D2	1983	Protected
Killdeer	Charadrius vociferus	FL	1983	Protected
Yellow-billed Cuckoo	Coccyzus americanus	S2	1983	Protected
Black-billed Cuckoo	Coccyzus erythropthalmus	S2	1983	Protected
Northern Flicker	Colaptes auratus	FY	1983	Protected
Rock Pigeon	Columba livia	ON	1985	Unprotected
Eastern Wood-Pewee	Contopus virens	S2	1984	Protected
American Crow	Corvus brachyrhynchos	NE	1981	Game Species
Blue Jay	Cyanocitta cristata	X1	1983	Protected

Prairie Warbler	Dendroica discolor	S2	1983	Protected
Chestnut-sided Warbler	Dendroica pensylvanica	S2	1983	Protected
Yellow Warbler	Dendroica petechia	NE	1982	Protected
Black-throated Green Warbler	Dendroica virens	S2	1985	Protected
Gray Catbird	Dumetella carolinensis	FY	1983	Protected
American Kestrel	Falco sparverius	T2	1983	Protected
Wilson's Snipe	Gallinago delicata	X1	1983	Game Species
Common Yellowthroat	Geothlypis trichas	FY	1983	Protected
Barn Swallow	Hirundo rustica	NY	1983	Protected
Wood Thrush	Hylocichla mustelina	NE	1981	Protected
Baltimore Oriole	Icterus galbula	NY	1981	Protected
Dark-eyed Junco	Junco hyemalis	X1	1985	Protected
Eastern Screech-Owl	Megascops asio	S2	1983	Protected
Wild Turkey	Meleagris gallopavo	FL	1984	Game Species
Swamp Sparrow	Melospiza georgiana	S2	1983	Protected
Song Sparrow	Melospiza melodia	NY	1983	Protected
Northern Mockingbird	Mimus polyglottos	T2	1984	Protected
Black-and-white Warbler	Mniotilta varia	X1	1983	Protected
Brown-headed Cowbird	Molothrus ater	X1	1983	Protected
Great Crested Flycatcher	Myiarchus crinitus	S2	1984	Protected
House Sparrow	Passer domesticus	NY	1983	Unprotected
Indigo Bunting	Passerina cyanea	D2	1981	Protected
Ring-necked Pheasant	Phasianus colchicus	Ç.	1984	Game Species
Rose-breasted Grosbeak	Pheucticus Iudovicianus		1981	Protected
Downy Woodpecker	Picoides pubescens	N2	1983	Protected
Hairy Woodpecker	Picoides villosus	FY	1983	Protected
Eastern Towhee	Pipilo erythrophthalmus	FY	1983	Protected
Scarlet Tanager	Piranga olivacea	NE	1981	Protected
Black-capped Chickadee	Poecile atricapillus		1981	Protected
Blue-gray Gnatcatcher	Polioptila caerulea	S2	1985	Protected

Purple Martin	Progne subis	ON	1981	Protected
Common Grackle	Quiscalus quiscula	B2	1985	Protected
Bank Swallow	Riparia riparia	ON	1985	Protected
Eastern Phoebe	Sayornis phoebe	NY	1981	Protected
American Woodcock	Scolopax minor	X1	1983	Game Species
Ovenbird	Seiurus aurocapilla	NE	1980	Protected
Louisiana Waterthrush	Seiurus motacilla	FY	1984	Protected
American Redstart	Setophaga ruticilla	S2	1983	Protected
Eastern Bluebird	Sialia sialis	T2	1984	Protected
White-breasted Nuthatch	Sitta carolinensis	ON	1984	Protected
Chipping Sparrow	Spizella passerina	FY	1983	Protected
Field Sparrow	Spizella pusilla	S2	1983	Protected
Eastern Meadowlark	Sturnella magna	S2	1983	Protected
European Starling	Sturnus vulgaris		1981	Unprotected
Tree Swallow	Tachycineta bicolor	NY	1983	Protected
Brown Thrasher	Toxostoma rufum	T2	1984	Protected
House Wren	Troglodytes aedon	NY	1984	Protected
American Robin	Turdus migratorius		1981	Protected
Eastern Kingbird	Tyrannus tyrannus	P2	1983	Protected
Blue-winged Warbler	Vermivora pinus	FY	1981	Protected
Warbling Vireo	Vireo gilvus	NE	1983	Protected
Red-eyed Vireo	Vireo olivaceus	S2	1983	Protected
Mourning Dove	Zenaida macroura	X1	1983	Protected





2000-2005

Close This Window

Breeding Bird Atlas Behavior Code Key

Behavior Code	Description	Behavior Category
X1	Species seen in possible nesting habitat or singing male(s) present in breeding season.	Possible
S2	Singing male present on more than one date in the same place.	Probable
P2	Pair observed in suitable habitat in breeding season.	Probable
T2	Bird (or pair) apparently holding teritory.	Probable
D2	Courtship and display, agitated behavior. Includes copulation, well developed brood patch, or cloacal protuberance.	Probable
N2	Visiting probable nest site.	Probable
B2	Nest building or excavation of a nest hole.	Probable
DD	Distraction display or injury-feigning.	Confirmed
UN	Used nest found.	Confirmed
FE	Female with egg in the oviduct.	Confirmed
FL	Recently fledged young.	Confirmed
ON	Adults(s) entering or leaving nest site indicating occupied nest.	Confirmed
FS	Adult carrying fecal sac.	Confirmed
FY	Adult(s) with food for young or feeding young.	Confirmed
NE	Nest and eggs, bird on nest or egg, or eggshells beneath nest.	Confirmed
NY	Nest with young.	Confirmed





2000-2005

Close This Window

New York State Legal Status Definitions

Endangered Species	Endangered Species are determined by the New York State Department of Environmental Conservation (DEC) to be in imminent danger of extinction or extirpation in New York State, or are federally listed as endangered. All such species are fully protected under New York State ECL 11-0535.
Threatened Species	Threatened Species are determined by the DEC as likely to become endangered within the foreseeable future in New York State, or are federally listed as threatened. All such species are fully protected under the New York State ECL 11-0535.
Special Concern Species	Special Concern Species are those native species which are not yet recognized as endangered or threatened, but for which documented evidence exists relating to their continued welfare in New York State. The Special Concern category exists within DEC rules and regulations, but such designation does not in itself provide any additional protection. However, Special Concern species may be protected under other laws.
Game Species	Game Species are defined as "big game", "small game" or "game bird" species in ECL 11-0103. For some species, there are seasons set when they may be legally hunted. For other species, there are no seasons set and the species may not be hunted or taken at any time in New York.
Protected Species	Protected Species are defined in ECL 11-0103 as all wild birds except those named as unprotected. Some of these birds, such as waterfowl and gallinaceous birds, are also listed as game species with seasons set, while others may not be taken at any time.
Unprotected Species	Unprotected species are those that may be taken at any time without limit. However, a license to take may be required.

Appendix B: Audubon Watch List Species



Audubon's WatchList 2002-2006 in taxonomic order by geographic region			
Red List	t Species - Continental U.S. & Alask	а	
Common Name	Latin Name	Population	
Yellow-billed Loon	Gavia adamsii	23,500	
Black-footed Albatross	Phoebastria nigripes	278,000	
Short-tailed Albatross	Phoebastria albatrus	1,840	
Bermuda Petrel	Pterodroma cahow	180	
Black-capped Petrel	Pterodroma hasitata	10,500	
Pink-footed Shearwater	Puffinus creatopus	70,500	
Black-vented Shearwater	Puffinus opisthomelas	235,335	
Ashy Storm-Petrel	Oceanodroma homochroa	5,200-10,000	
Red-faced Cormorant	Phalacrocorax urile	200,000	
California Condor	Gymnogyps californianus	270 (125 in wild)	
Emperor Goose	Chen canagica	84,500	
Steller's Eider	Polysticta stelleri	220,000	
Spectacled Eider	Somateria fischeri	360,000	
Gunnison Sage-Grouse	Centrocercus minimus	3,500	
Greater Prairie-Chicken	Tympanuchus cupido	690,000	
Lesser Prairie-Chicken	Tympanuchus pallidicinctus	20,000	
Black Rail	Laterallus jamaicensis	Unknown	
Whooping Crane	Grus americana	475 (340 in wild)	
Snowy Plover	Charadrius alexandrinus	370,000	
Piping Plover	Charadrius melodus	6,410	
Mountain Plover	Charadrius montanus	9,000	
Eskimo Curlew	Numenius borealis	<50	
Bristle-thighed Curlew	Numenius tahitiensis	10,000	
Long-billed Curlew	Numenius americanus	20,000	
Buff-breasted Sandpiper	Tryngites subruficollis	15,000	
Heermann's Gull	Larus heermanni	525,000	
Red-legged Kittiwake	Rissa brevirostris	168,000	
Elegant Tern	Sterna elegans	70,500	
Marbled Murrelet	Brachyramphus marmoratus	617,500	
Kittlitz's Murrelet	Brachyramphus brevirostris	13,000-35,000	
Xantus's Murrelet	Synthliboramphus hypoleucus	9,750	
Craveri's Murrelet	Synthliboramphus craveri	17,500	
Green Parakeet	Aratinga holochlora	200,000	
Thick-billed Parrot	Rhynchopsitta pachyrhyncha	2,500	
Red-crowned Parrot	Amazona viridigenalis	<5,000	
Spotted Owl	Strix occidentalis	15,000	
Nuttall's Woodpecker	Picoides nuttallii	290,000	
Arizona Woodpecker	Picoides arizonae	200,000	
Red-cockaded Woodpecker	Picoides borealis	20,000	
Ivory-billed Woodpecker	Campephilus principalis	At least one!	
Bell's Vireo	Vireo bellii	1,500,000	
Black-capped Vireo	Vireo atricapillus	8,000	
Florida Scrub-Jay	Aphelocoma coerulescens	8,000	
Island Scrub-Jay	Aphelocoma insularis	9,000	
California Gnatcatcher	Polioptila californica	77,000	
Bicknell's Thrush	Catharus bicknelli	40,000	

Common Name	Latin Name	Population
Bendire's Thrasher	Toxostoma bendirei	170,000
Sprague's Pipit	Anthus spragueii	870,000
Bachman's Warbler	Vermivora bachmanii	Likely Extinct
Golden-winged Warbler	Vermivora chrysoptera	210,000
Colima Warbler	Vermivora crissalis	25,000
Golden-cheeked Warbler	Dendroica chrysoparia	9,600-32,000
Kirtland's Warbler	Dendroica kirtlandii	2,830
Cerulean Warbler	Dendroica cerulea	560,000
Swainson's Warbler	Limnothlypis swainsonii	84,000
Rufous-winged Sparrow	Aimophila carpalis	74,000
Bachman's Sparrow	Aimophila aestivalis	250,000
Five-striped Sparrow	Aimophila quinquestriata	200,000
Baird's Sparrow	Ammodramus bairdii	1,200,000
Henslow's Sparrow	Ammodramus henslowii	79,000
Nelson's Sharp-tailed Sparrow	Ammodramus nelsoni	510,000
Saltmarsh Sharp-tailed Sparrow	Ammodramus caudacutus	250,000
McCown's Longspur	Calcarius mccownii	1,100,000
McKay's Bunting	Plectrophenax hyperboreus	6,000
Audubon's Oriole	Icterus graduacauda	200,000
Brown-capped Rosy-Finch	Leucosticte australis	45,000
Lawrence's Goldfinch	Carduelis lawrencei	150,000

Red List Species - Hawaii/Pacific U.S. Territories

Hawaiian Petrel	Pterodroma sandwichensis	3,000
		43,800
Newell's Shearwater	Puffinus auricularis	45,600 16,500
Tristram's Storm-Petrel	Oceanodroma tristrami	·
Hawaiian Goose	Branta sandvicensis	1,050
Hawaiian Duck	Anas wyvilliana	2,200-2,525
Laysan Duck	Anas laysanensis	375-500
Hawaiian Hawk	Buteo solitarius	2,150
Hawaiian Coot	Fulica alai	3,000
Hawaiian Crow	Corvus hawaiiensis	50 in captivity (ext.in wild)
'Elepaio	Chasiempis sandwichensis	237,000
Millerbird	Acrocephalus familiaris	31-731
Kama'o	Myadestes myadestinus	Likely extinct
Oloma'o	Myadestes lanaiensis	Likely extinct
Oma'o	Myadestes obscurus	170,000
Puaiohi	Myadestes palmeri	200-300
Laysan Finch	Telespiza cantans	12,500
Nihoa Finch	Telespiza ultima	1,500-3,200
'O'u	Psittirostra psittacea	<50
Palila	Loxioides bailleui	3,635
Maui Parrotbill	Pseudonestor xanthophrys	500
O'ahu 'Amakihi	Hemignathus chloris	40,000
Kaua'i 'Amakihi	Hemignathus kauaiensis	17,500
'Anianiau	Hemignathus parvus	44,359
Nukupu'u	Hemignathus lucidus	<50
'Akiapola'au	Hemignathus munroi	1163
Akikiki	Oreomystis bairdi	1,472
Hawaii Creeper	Oreomystis mana	6,250
O'ahu 'Alauahio	Paroreomyza maculata	Likely extinct
Maui 'Alauahio	Paroreomyza montana	17,100
'Akeke'e	Loxops caeruleirostris	20,657
'Akepa	Loxops coccineus	14,000
Tiwi	Vestiaria coccinea	350,000
	4 1 1 14 (11 : (0000 0000	

Common Name	Latin Name	Population
'Akohekohe	Palmeria dolei	3,750-3,800
Po'o-uli	Melamprosops phaeosoma	3

Red List Species - Puerto Rico/U.S. Virgin Islands

West Indian Whistling-Duck	Dendrocygna arborea	15,000
Caribbean Coot	Fulica caribaea	Unknown
Plain Pigeon	Columba inornata	1,750
Puerto Rican Parrot	Amazona vittata	44
Puerto Rican Nightjar	Caprimulgus noctitherus	1,700
Elfin-woods Warbler	Dendroica angelae	600
Yellow-shouldered Blackbird	Agelaius xanthomus	1,250

Yellow List Species - Continental U.S. & Alaska

Laysan Albatross	Phoebastria immutabilis	874,000
Buller's Shearwater	Puffinus bulleri	2.5 million
Black Storm-Petrel	Oceanodroma melania	3 million
Least Storm-Petrel	Oceanodroma microsoma	1 million
Reddish Egret	Egretta rufescens	45,000
Brant	Branta bernicla	544,400
Trumpeter Swan	Cygnus buccinator	23,647
American Black Duck	Anas rubripes	910,000
Mottled Duck	Anas fulvigula	660,000
Harris's Hawk	Parabuteo unicinctus	390,000
Swainson's Hawk	Buteo swainsoni	490,000
Ferruginous Hawk	Buteo regalis	23,000
Greater Sage-Grouse	Centrocercus urophasianus	150,000
Blue Grouse	Dendragapus obscurus	2.6 million
Mountain Quail	Oreortyx pictus	160,000
Montezuma Quail	Cyrtonyx montezumae	1.5 million
Yellow Rail	Coturnicops noveboracensis	17,500
American Golden-Plover	Pluvialis dominica	150,000
Pacific Golden-Plover	Pluvialis fulva	195,000
Wilson's Plover	Charadrius wilsonia	6,000
American Oystercatcher	Haematopus palliatus	72,000
Black Oystercatcher	Haematopus bachmani	8,850
Whimbrel	Numenius phaeopus	1,550,000
Hudsonian Godwit	Limosa haemastica	50,000
Bar-tailed Godwit	Limosa lapponica	1,085,000
Marbled Godwit	Limosa fedoa	172,500
Black Turnstone	Arenaria melanocephala	80,000
Surfbird	Aphriza virgata	70,000
Red Knot	Calidris canutus	1.1 million
Purple Sandpiper	Calidris maritima	195,000
Rock Sandpiper	Calidris ptilocnemis	165,000
Short-billed Dowitcher	Limnodromus griseus	320,000
American Woodcock	Scolopax minor	5 million
Wilson's Phalarope	Phalaropus tricolor	1.5 million
Yellow-footed Gull	Larus livens	60,000
Whiskered Auklet	Aethia pygmaea	100,000
White-crowned Pigeon	Columba leucocephala	550,000
Band-tailed Pigeon	Columba fasciata	3.9 million
Flammulated Owl	Otus flammeolus	37,000
Whiskered Screech-Owl	Otus trichopsis	200,000
Elf Owl	Micrathene whitneyi	190,000
Short-eared Owl	Asio flammeus	2.4 million
Antillean Nighthawk	Chordeiles gundlachii	200,000

Audubon WatchList 2002-2006

Common Name	Latin Name	Population
Black Swift	Cypseloides niger	150,000
White-throated Swift	Aeronautes saxatalis	410,000
Buff-bellied Hummingbird	Amazilia yucatanensis	2 million
Lucifer Hummingbird	Calothorax lucifer	200,000
Costa's Hummingbird	Calypte costae	3.6 million
Calliope Hummingbird	Stellula calliope	1 million
Rufous Hummingbird	Selasphorus rufus	6.5 million
Allen's Hummingbird	Selasphorus sasin	530,000
Lewis's Woodpecker	Melanerpes lewis	130,000
Red-headed Woodpecker	Melanerpes erythrocephalus	2.5 million
White-headed Woodpecker	Picoides albolarvatus	72,000
Gilded Flicker	Colaptes chrysoides	1.1 million
Olive-sided Flycatcher	Contopus cooperi	1.2 million
Willow Flycatcher	Empidonax traillii	3.3 million
Thick-billed Kingbird	Tyrannus crassirostris	2 million
Gray Vireo	Vireo vicinior	410,000
Pinyon Jay	Gymnorhinus cyanocephalus	4.1 million
Yellow-billed Magpie	Pica nuttalli	180,000
Tamaulipas Crow	Corvus imparatus	200,000
Oak Titmouse	Baeolophus inornatus	900,000
Brown-headed Nuthatch	Sitta pusilla	1.5 million
Black-capped Gnatcatcher	Polioptila nigriceps	200,000
Wood Thrush	Hylocichla mustelina	14 million
Wrentit	Chamaea fasciata	1.5 million
Curve-billed Thrasher	Toxostoma curvirostre	2.3 million
California Thrasher	Toxostoma redivivum	220,000
Le Conte's Thrasher	Toxostoma lecontei	190,000
Blue-winged Warbler	Vermivora pinus	390,000
Virginia's Warbler	Vermivora virginiae	410,000
Lucy's Warbler	Vermiyora luciae	1.2 million
Hermit Warbler	Dendroica occidentalis	2.4 million
Grace's Warbler	Dendroica graciae	2 míllion
Prairie Warbler	Dendroica discolor	1.4 million
Bay-breasted Warbler	Dendroica castanea	3.1 million
Prothonotary Warbler	Protonotaria citrea	1,8 million
Worm-eating Warbler	Helmitheros vermivorus	750,000
Kentucky Warbler	Oporornis formosus	1.1 million
Canada Warbler	Wilsonia canadensis	1.4 million
Red-faced Warbler	Cardellina rubrifrons	430,000
Abert's Towhee	Pipilo aberti	230,000
Botteri's Sparrow	Aimophila botterii	2 million
Brewer's Sparrow	Spizella breweri	16 million
Black-chinned Sparrow	Spizella atrogularis	390,000
Seaside Sparrow	Ammodramus maritimus	110,000
Harris's Sparrow	Zonotrichia querula	3.7 million
Painted Bunting	Passerina ciris	4.5 million
l ,		22 million
Dickcissel Tripologod Blookbird	Spiza americana	250,000
Tricolored Blackbird	Agelaius tricolor	2 million
Rusty Blackbird Black Rosy-Finch	Euphagus carolinus Leucosticte atrata	20,000

Appendix C: Resumes

Charles R. Smith, Ph.D. crs6@cornell.edu Biographical Summary

Charles R. ("Charlie") Smith is a naturalist, educator, and conservationist employed by Cornell University as a Senior Research Associate for the Department of Natural Resources and as a Senior Lecturer (summers only) for Cornell's Adult University. From August 2003 until July 2004, he served as Interim Director of Natural Areas for Cornell Plantations, the arboretum, botanical garden and natural areas of the University. He also holds an Adjunct Associate Professorship in the Biodiversity, Conservation, and Policy Program, Department of Biological Sciences, State University of New York at Albany. He received his Ph.D. in wildlife ecology from Cornell University and holds a B.S. (cum laude) for studies in botany, zoology, geology, physical geography, and meteorology from East Tennessee State University. Dr. Smith has more than 40 years of experience in teaching, research, and conservation related to plants, terrestrial vertebrates, butterflies, and odonates of eastern North America, including first-hand familiarity at the genus or species level with more than 85% of the vertebrate fauna of eastern North America, nearly 1000 species of vascular plants, and more than 120 species of North American and Caribbean butterflies.

At Cornell, he works with graduate students in avian ecology and science-based conservation and teaches undergraduate courses in field biology, conservation of birds, and characterization of ecoregions. Charlie has been active in research and conservation related to the birds of New York State and the Northeast for nearly 25 years. Since 1992, he has coordinated the New York State Gap Analysis Project at Cornell and manages a broadly based research program in avian conservation and ecology, currently exploring applications of satellite imagery for describing relationships of birds to landscape patterns across large land areas. Since 1992, he has managed more than \$2.8 million in research grants and contracts, and directed more than 25 projects to successful completion. He is author of more than 100 technical and popular papers and book chapters relating to birds and other organisms. He contributed several species accounts and two chapters on conservation and bird habitats to the revision of *Birds of New York State*, published by Cornell University Press in 1998. Currently he is co-authoring a chapter and writing several species accounts for the *Second Atlas of Breeding Birds in New York State*, to be published by Cornell University Press in 2008. In 2005 he was invited to become Co-regional Editor for New York State for the Annual Counts of the North American Butterfly Association, published each year.

From 1977 through 1991, Dr. Smith worked for the Cornell Laboratory of Ornithology in a variety of capacities, including Acting Director, Director of Education and Information Services, and Director of Special Projects. He has served as chairman of the Northeast Working Group of the Neotropical Migratory Bird Conservation Program ("Partners in Flight"), twice as president of the New York Chapter of The Wildlife Society, and as president of the Federation of New York State Bird Clubs. He has been an advisor and collaborator on bird conservation and management issues for the U.S. Environmental Protection Agency, U.S. Geological Survey/Biological Resources Division, U.S. Fish and Wildlife Service, U.S. Forest Service, and to the Commissioners of the New York State Department of Environmental Conservation and the New York State Office of Parks, Recreation, and Historic Preservation. His studies of birds have taken him to more than 30 states and to Africa, Canada, England, Mexico, Costa Rica, Panama, Puerto Rico, Trinidad, and Ecuador (Galapagos Islands).

Charlie has been a member of the Tennessee Ornithological Society since 1963 (currently a Life Member) and the Wilson Ornithological Society (currently a Life Member) and American Ornithologists' Union since 1966. In 1994, he was named an Elective Member of the American Ornithologists' Union (the oldest professional ornithological society in the Western Hemisphere), an honor traditionally extended to less than 10% of the members of the Union, in recognition of their service to professional ornithology. In 2000, Charlie received 2 Certificates of Achievement from Patuxent Wildlife Research Center (USGS/Biological Resources Division), in recognition of 20 years of contributions and completion of more than 50 NY surveys as part of the North American Breeding Bird Survey (BBS); he has been coordinator of the BBS in NY since 1986. Over the past ten years, four Cornell students whom Charlie has helped to mentor have obtained

graduate degrees from Oxford University in England; two of those students were Rhodes Scholars. His hobbies include cooking, wines; studying odonates, butterflies, and vascular plants, and nature photography.

Résumé Charles R. Smith, Ph.D.

crs6@cornell. edu

Department of Natural Resources, Cornell University, Ithaca, NY 14853-3001

607-255-3219

CURRENT POSITIONS AND RESPONSIBILITIES:

Senior Research Associate, Department of Natural Resources, Cornell University, January 1992-present; responsibilities include teaching 3 undergraduate courses (Introductory Field Biology, Conservation of Birds, Ecoregions: Ecology and Conservation), advising undergraduate majors in Natural Resources, and advising graduate students engaged in master's and doctoral research projects in avian ecology and management; research responsibilities include conceptualization, coordination, budgeting, and administration of a variety of projects involving the New York State Department of Environmental Conservation, the U.S. Environmental Protection Agency, the U.S. Forest Service, and the U.S. Department of the Interior (Coordinator for NY Gap Analysis Project); a goal of these projects is to collect and interpret information relating to the distributions, abundances, and conservation of the birds and other terrestrial vertebrates of New York State, as part of a broadly based, integrated, interdisciplinary, landscape-scale program in avian conservation and ecology.

Interim Director, Cornell Plantations Natural Areas, May 2006 - present; responsibilities included setting priorities, determining management objectives, and directing a staff 4-6 employees and interns involved in management and conservation of more than 4000 acres of natural preserves, distributed among nearly 50 sites, ranging in size from 3 to 300+ acres; Cornell's natural areas are maintained in support of the University's education and research activities.

Senior Lecturer, Cornell's Adult University, Cornell University, January 1992 - present; responsibilities include conceptualizing and leading experiential, life-long learning activities for adults, including travel outside the United States and to locations within the United States and on the Cornell Campus; focus is upon natural history subjects, including plants, butterflies, and birds and the ecological principles and conservation challenges and opportunities they represent.

Adjunct Associate Professor, Department of Biological Sciences, State University of New York at Albany, April 2002 - present; responsibilities include providing lectures and seminars and serving on graduate student advisory committees.

PAST POSITIONS AND RESPONSIBILITIES:

Interim Director, Cornell Plantations Natural Areas, August 2003-July 2004; responsibilities included setting priorities, determining management objectives, and directing a staff 4-6 employees and interns involved in management and conservation of more than 4000 acres of natural preserves, distributed among nearly 50 sites, ranging in size from 3 to 300+ acres; Cornell's natural areas are maintained in support of the University's education and research activities.

Director, Arnot Teaching and Research Forest, June 1995 - December 1999; responsible for developing management objectives, goals, priorities, and annual budgets for a 4,075-acre working forest, producing timber and maple products and providing research, extension, and education opportunities for the Department of Natural Resources and Cornell University.

Adjunct Associate Professor, Wildlife Science, Department of Natural Resources, Cornell University, July 1988 - December 1991.

Senior Extension Associate and Director of Special Projects, Cornell Laboratory of Ornithology, January 1987 - December 1991; left this position to accept an opportunity for increased teaching and research responsibilities in a Cornell academic department (Natural Resources).

Technical Editor, *The Living Bird Quarterly*, a popularly written, serial publication of the Laboratory of Ornithology, October 1981 - December 1991.

Assistant Professor, Wildlife Science (courtesy appointment), Department of Natural Resources, Cornell University, 1979 - 1988; promoted from this position to Adjunct Associate Professor.

Acting Executive Director, Cornell Laboratory of Ornithology, December 1979 - June 1981; responsibilities

Resume, C.R. Smith Page 4 of 18

included all aspects of budgetary and personnel management, and program planning, development, and implementation for the Laboratory; coordination of activities with other departments of the University and with State and Federal agencies and private organizations; during that period the Laboratory included a staff of 25 people (including 2 PhDs), with an annual operating budget of nearly \$500,000.

Extension Associate and Director for Education and Information Services, Cornell Laboratory of Ornithology. 1977-1987; a full-time administrative position with no research or undergraduate teaching responsibilities; major responsibilities included coordination of a weekly public lecture series and a weekly radio program and supervision of a correspondence course, "Seminars in Ornithology"; extension responsibilities included answering questions received by mail and telephone about birds, speaking to visitors' groups about the Laboratory, its facilities, and programs, and teaching one-week, non-credit summer courses in field ornithology for adult audiences; responsible for managing a staff of 8 people and an annual operating budget (FY 1985/86) of nearly \$400,000 (from a staff of I and an annual budget of nearly \$40,000 in FY 1977/78); moved from this position to have more time for teaching and research.

Lecturer, Department of Natural Resources, Cornell University, 1976 - 1977; responsibilities included teaching and advising undergraduates; developed and taught a sophomore level introductory field biology course, not previously taught in the Department; lectured for an introductory ecology course, "Ecological Basis for Conservation," with an undergraduate enrollment of 500 students, and 10 graduate teaching assistants assigned to the course.

ADVISORY CAPACITIES TO STATE, FEDERAL, AND NONGOVERNMENTAL ORGANIZATIONS:

Member, Ad Hoc Advisory Committee on Pasture Management, January 2006 - present, for USDA/Forest Service, Finger Lakes National Forest.

Member, Preserve Management Committee, Finger Lakes Land Trust, 2005 - present.

Member, Technical Advisory Subcommittee, 2003/2004 Grassland Reserve Program, for USDA/Natural Resources Conservation Service, November 2003-present.

Member, Peer Review Panel for North American Breeding Bird Survey, USGS/Biological Resources Division, 1999 - February 2000.

Scientific Advisor, New York State Breeding Bird Atlas Steering Committee (a cooperative project of the Federation of New York State Bird Clubs, the New York State Department of Environmental Conservation, and Department of Natural Resources, Cornell University), 1998 -present.

Scientific Advisor to the National Audubon Society as a member of the NY Important Bird Areas Technical Advisory Committee, April 1996 - 1998.

Scientific Advisor to the Northeastern Forest Experiment Station, U.S. Forest Service, as a member of the Ecology Committee for the Northeast Decision Model (NED, an ecosystem-based model for forest management), May 1994 - present.

Scientific Advisor to Region 5, U.S. Fish and Wildlife Service, Migratory Bird Planning Team for the Conte National Wildlife Refuge, May 1994 - present.

Scientific Advisor to The Nature Conservancy as a member of the Lake Ontario Migratory Bird Study Advisory Committee, May 1993 - June 1995.

Scientific Advisor on bird conservation to the Commissioner of the New York State Office of Parks, Recreation and Historic Preservation as a member, and Chair, of the Birdlife Advisory Committee, July 1987 - November 1994.

Scientific Advisor to the Commissioner of the New York State Department of Environmental Conservation as a member of the Freshwater Wetlands Advisory Committee, May 1988 - November 1994.

Scientific Advisor to the Commissioner of the New York State Department of Environmental Conservation and to the U.S. Fish and Wildlife Service as a member of the Advisory Committee for the Northern Montezuma Wetlands Complex of the North American Waterfowl Management Plan, January 1989 - November 1994.

Resume, C.R. Smith Page 5 of 18

Scientific Advisor on Nongame and Endangered Species Management to the Commissioner of the New York State Department of Environmental Conservation, as a member of the Return A Gift To Wildlife Advisory Committee, September 1984 - September 1993.

HONORS AND AWARDS:

5 original photographs chosen to illustrate article, "Out There – Finger Lakes National Forest," Forest Magazine, Fall 2002, pp. 25-28.

2 Certificates of Achievement from Patuxent Wildlife Research Center (USGS/Biological Resources Division), one in recognition of 20 years of contributions and a second for successful completion of 50 NY surveys as part of the North American Breeding Bird Survey, January 2000.

Selected as an Elective Member of the American Ornithologists' Union, an honor bestowed in recognition of outstanding contributions to professional ornithology, June 1994.

Recognition for Best Professional Paper Presentation at Annual Meeting of the New York Chapter of The Wildlife Society, January 1996.

Listed in Who's Who in Science and Engineering, 2nd edition, 1994/95.

COMMITTEE SERVICE FOR CORNELL:

Seminar Committee, Department of Natural Resources, 2005 - 2007

Teaching and Curriculum Committee, Department of Natural Resources, 1998 - 2002.

Graduate Admissions Committee, Graduate Field of Natural Resources, 1999 - 2001.

Cornell Plantations Natural Areas Committee, 1985 - present.

Curriculum Committee, College of Agriculture and Life Sciences, Cornell University, 2000 - 2002 (alternate member, representing the Department of Natural Resources)

OUTREACH, EXTENSION, AND PUBLIC SERVICE ACTIVITIES:

Chair, Conservation Affairs Committee, NY Chapter-The Wildlife Society, 2007- present.

Past-president, New York Chapter, The Wildlife Society, 2006-2007.

Co-regional Editor for New York State, North American Butterfly Association Annual Counts, 2005 -present.

President, New York Chapter, The Wildlife Society, 2004-2006.

President-elect, New York Chapter, The Wildlife Society, 2003-2004.

Member, Conservation Advisory Board, Town of Dryden, NY, November 2000 - present (third term).

Scientific Advisor, New York State Breeding Bird Atlas Steering Committee (a cooperative project of the NYS Ornithological Association, the New York State Department of Environmental Conservation, and Department of Natural Resources, Cornell University), 1998 -present.

Member, National Research Working Group of the Neotropical Migratory Bird Conservation Program, "Partners in Flight--Aves de Las Americas," 1991 - present.

Statewide Coordinator, New York State Breeding Bird Surveys (sponsored by USGS/Biological Resources Division Patuxent Wildlife Research Center), November 1986 - present.

Member, Executive Committee, Federation of New York State Bird Clubs, 1977 - 1998.

Faculty Fellow and Advisor to Ecology House, a Cornell Cooperative Living Unit, 1992 - 1996.

Member, Editorial Advisory Board, *The Migrant* (journal of the Tennessee Ornithological Society), September 1992 -December 1995.

Resume, C.R. Smith Page 6 of 18

Member, Board of Trustees, Central/Western New York Chapter, The Nature Conservancy, 1992 - 1995.

Member, Editorial Advisory Board, Wilson Bulletin (scientific journal of the Wilson Ornithological Society), 1992-1995.

Chairman, Northeastern Working Group of the Neotropical Migratory Bird Conservation Program, "Partners in Flight--Aves de Las Americas," 1992 - 1993.

President, New York Chapter, The Wildlife Society, 1992 - 1994.

Member and Chair of Research Subgroup of the Northeastern Working Group of the Neotropical Migratory Bird Conservation Program, "Partners in Flight," 1991 - 1992.

President-elect of New York Chapter, The Wildlife Society, 1991 - 1992.

Secretary, New York State Avian Records Committee of the Federation of New York State Bird Clubs, 1978 - 1981.

Associate Chairman, New York State Breeding Bird Atlas Steering Committee (a cooperative project of the Federation of New York State Bird Clubs, the New York State Department of Environmental Conservation, and the Cornell Laboratory of Ornithology), 1979 - 1988.

President, Federation of New York State Bird Clubs, September 1983 - October 1985.

Member, Board of Trustees, Central New York Chapter, The Nature Conservancy, October 1983 - October 1986.

Member, Editorial Advisory Committee for The Atlas of Breeding Birds in New York State, 1985 - 1988.

Chairman, North American Ornithological Atlas Committee (NORAC, April 1986 - June 1990.

Delegate to the International Council for Bird Preservation--United States Section, representing the Laboratory of Ornithology, 1981 - 1991.

SPECIAL SKILLS:

More than 40 years of experience in identification, research, teaching, and conservation related to plants ana terrestrial vertebrates of eastern North America, including first-hand familiarity, based on personal field experience, at the genus or species level, with nearly 85% of the vertebrate fauna of NY and eastern North America, nearly 20% of the 3000 species of NY vascular plants, and more than 50% of 110 or so species of NY butterflies; working knowledge of APL computer language; applied statistics and experimental design; photography and photographic darkroom techniques; field identification of vascular plants and vertebrates of eastern North America; experience in collecting, preserving, and curating vertebrate museum materials; have applied APL to develop interactive programs for analysis and simulation of animal population dynamics, primarily through the use of Leslie matrices; Federally licensed to use mist nets to capture and band birds; familiar with use of the Global Positioning System (GPS) and applications of IBM-compatible microcomputers in word processing, spreadsheets, statistical analysis and management of data, digital image processing, and geographic information systems (GIS).

PROFESSIONAL AFFILIATIONS:

American Ornithologists' Union (since 1966; Elective Member, 1994; Member Research Awards Committee, 1993 - 2000; Chair, Publicity Committee, 1994 - 1996)

Finger Lakes Native Plant Society (since 2002)

New York State Ornithological Association (since 1977)

North American Butterfly Association (since 1995)

Tennessee Ornithological Society (since 1963; Life Member)

The Lepidopterists' Society (since 2000)

The Wildlife Society (since 1979; member ad hoc Committee on Minority Affairs, 1995)

Wilson Ornithological Society (since 1966; Life Member; Chair, Audit Committee, 1993)

TECHNICAL, EXTENSION, AND POPULAR PUBLICATIONS:

Smith, C.R. In press. Acadian Flycatcher. In Second Atlas of the Breeding Birds of New York State. Cornell University Press, Ithaca, NY (scheduled for publication September 2008).

Smith, C.R. In press. Bobolink. In Second Atlas of the Breeding Birds of New York State. Cornell University Press, Ithaca, NY (scheduled for publication September 2008).

- Smith, C.R. In press. Carolina Wren. In Second Atlas of the Breeding Birds of New York State. Cornell University Press, Ithaca, NY (scheduled for publication September 2008).
- Smith, C.R. In press. Clay-colored Sparrow. In Second Atlas of the Breeding Birds of New York State. Cornell University Press, Ithaca, NY (scheduled for publication September 2008).
- Smith, C.R. In press. Dark-eyed Junco. In Second Atlas of the Breeding Birds of New York State. Cornell University Press, Ithaca, NY (scheduled for publication September 2008).
- Smith, C.R. In press. Eastern Meadowlark. In Second Atlas of the Breeding Birds of New York State. Cornell University Press, Ithaca, NY (scheduled for publication September 2008).
- Smith, C.R. In press. Eastern Screech-Owl. In Second Atlas of the Breeding Birds of New York State. Cornell University Press, Ithaca, NY (scheduled for publication September 2008).
- Smith, C.R. In press. Grasshopper Sparrow. In Second Atlas of the Breeding Birds of New York State. Cornell University Press, Ithaca, NY (scheduled for publication September 2008).
- Smith, C.R. In press. Horned Lark. In Second Atlas of the Breeding Birds of New York State. Cornell University Press, Ithaca, NY (scheduled for publication September 2008).
- Smith, C.R. In press. Prairie Warbler. In Second Atlas of the Breeding Birds of New York State. Cornell University Press, Ithaca, NY (scheduled for publication September 2008).
- Smith, C.R. In press. Vesper Sparrow. In Second Atlas of the Breeding Birds of New York State. Cornell University Press, Ithaca, NY (scheduled for publication September 2008).
- Smith, C.R. In press. Worm-eating Warbler. In Second Atlas of the Breeding Birds of New York State. Cornell University Press, Ithaca, NY (scheduled for publication September 2008).
- Smith, C.R. and P.L. Marks. In press. Land-use Changes and Breeding Birds. In Second Atlas of the Breeding Birds of New York State. Cornell University Press, Ithaca, NY (scheduled for publication September 2008).
- Smith, C.R. In press. Wilson's Snipe in Late June in Cumberland County, Tennessee. The Migrant (peer-reviewed journal of the Tennessee Ornithological Society).
- Smith, C.R. 2007. Book review: Guide to the Plant Communities of the Central Finger Lakes Region. Cornell Plantations Magazine 62(1): 24-25.
- Howe, R.W., R.R. Regal, J. Hanowski, G.J. Niemi, N.P. Danz, and C.R. Smith. In press. An index of biotic condition based on bird assemblages in Great Lakes coastal wetlands. Journal of Great Lakes Research.
- Price, S.J., R.W. Howe, J. Hanowski, R.R. Regal, G.J. Niemi, and C.R. Smith. In press. Are anurans of Great Lakes coastal wetlands reliable ecological indicators of environmental condition? Journal of Great Lakes Research.
- Brown, D.O., K. Moss, C.R. Smith, F. R. Wesley, and N. Ostman. 2006. Sapsucker Woods and the Mundy Wildflower Garden (High-Definition DVD). Cornell Lab of Ornithology and Cornell Plantations, Ithaca, NY.
- Smith, C.R. 2006. Attracting Wild Birds with Food and Water Keeping It Simple and Safe. Cornell CyberTower Study Room, http://cybertower.cornell.edu/.
- Smith, C.R. 2006. Successful Use of Artificial Nesting Structure by Dark-eyed Junco with Comments on Junco Summer Distribution in New York. Kingbird (peer-reviewed journal of the New York State Ornithological Association) 56(2): 122-125.

Smith, C.R. and C. Wolpert. 2006. Region 19: New York, p. 81-85. In 2005 Report NABA Butterfly Counts. North American Butterfly Association, , Morristown, NJ. 102 pp.

Smith, C.R. 2006. Finger Lakes National Forest, NY Butterfly Count. 2005 Report NABA Butterfly Counts, p. 82. North American Butterfly Association, Morristown, NJ. 102 pp.

Smith, C.R. 2006. Tooley Pond, NY Butterfly Count. 2005. Report NABA Butterfly Counts, p. 84. North American Butterfly Association, Morristown, NJ. 102 pp.

Smith, S.D., W.A. Brown, C.R. Smith, and M.E. Richmond. 2005. Habitat Vulnerability Assessment in the Hudson River Valley. Gap Analysis Bulletin, No. 13, 37-40.

Smith, C.R. 2005. Birds. p. 180. In P. Eisenstadt (ed), The Encyclopedia of New York State, Syracuse University Press.

Smith, C.R. 2005. Bird Watching. pp. 181-182. In P. Eisenstadt (ed), The Encyclopedia of New York State, Syracuse University Press.

Smith, C.R. 2005. Finger Lakes National Forest, NY Butterfly Count. 2004 Report NABA Butterfly Counts, p. 80. North American Butterfly Association, Morristown, NJ. 96 pp.

Smith, C.R. 2004. Finger Lakes National Forest, NY Butterfly Count. 2003 Report NABA Butterfly Counts, p. 80. North American Butterfly Association, Morristown, NJ. 100 pp.

Bissen, S., J. Gerbasi, D. Karig, E. McClenahan, I. Miller, N. Munkenbeck, B. Osadchey, C. Schutt, and C. Smith (in alphabetical order). 2003. Open Space Inventory of the Town of Dryden, Tompkins, County, NY. www.dryden.ny.us/OSI.htm

Smith, C.R. 2003. In Memorian - Sally Hoyt Spofford, 1914-2003. Kingbird 53(2): 123.

Smith, C.R. 2003. Finger Lakes National Forest, NY Butterfly Count. 2002 Report NABA Butterfly Counts, p. 79. North American Butterfly Association, Morristown, NJ. 100 pp.

Keller, J.K., M.E. Richmond, and C.R. Smith. 2002. An Explanation of Patterns of Breeding Bird Species Richness and Density Following Clearcutting in Northeastern U.S.A. Forests. Forest Ecology and Management 174(1-3): 541-564.

Smith, C.R. and M.E. Richmond. 2002. Birds of New York State. New York State Biodiversity Clearinghouse, New York State Biodiversity Project and New York State Biodiversity Institute. http://www.nybiodiversity.org/.

Smith, C.R. 2002. Finger Lakes National Forest, NY Butterfly Count. 2001 Report NABA Butterfly Counts, p. 83. North American Butterfly Association, Morristown, NJ. 100 pp.

Smith, C.R. 2002. Tooley Pond, NY Butterfly Count. 2001 Report NABA Butterfly Counts, p. 85. North American Butterfly Association, Morristown, NJ. 100 pp.

Smith, C.R., S.D. DeGloria, M.E. Richmond, S.K. Gregory, M. Laba, S.D. Smith, J.L. Braden, E.H. Fegraus, E.A. Hill, D.E. Ogurcak, and J.T. Weber. 2001. A Gap Analysis of New York NY-GAP. Final Report and Data. U.S. Geological Survey, Biological Resources Division, National Gap Analysis Office, Moscow, ID. 2-disc CD set (issued October 2001).

Smith, C.R. 2001. Finger Lakes National Forest, NY Butterfly Count. 2000 Report NABA Butterfly Counts, p. 72. North American Butterfly Association, Morristown, NJ. 90 pp.

Smith, C.R. 2001. Tooley Pond, NY Butterfly Count. 2000 Report NABA Butterfly Counts, p. 74. North American Butterfly Association, Morristown, NJ. 90 pp.

Smith, C.R., S.D. DeGloria, M.E. Richmond, S.K. Gregory, M. Laba, S.D. Smith, J. L. Braden, W.P. Brown, E.A. Hill. 2001. An Application of Gap Analysis Procedures to Facilitate Planning for Biodiversity Conservation in the Hudson River Valley, Final Report, Part 1: Gap Analysis of the Hudson River Valley and Part 2: Atlas of Predicted Ranges for Terrestrial Vertebrates in the Hudson River Valley. New York Cooperative Fish and Wildlife Research Unit, Department of Natural Resources, Cornell University, Ithaca, NY.

Smith, C.R., S.D. DeGloria, M.E. Richmond, S.K. Gregory, M. Laba, S.D. Smith, J.L. Braden, E.H. Fegraus, E.A. Hill, D.E. Ogurcak, and J.T. Weber. 2001. The New York Gap Analysis Project Final Report. New York Cooperative Fish and Wildlife Research Unit, Cornell University, Ithaca, NY.

Mitchell, L.R., C.R. Smith, and R.A. Malecki. 2000. Ecology of Grassland Breeding Birds in the Northeastern United States - A Literature Review with Recommendations for Management. NY Cooperative Fish and Wildlife Research Unit, Department of Natural Resources, Cornell University, Ithaca, NY. 69 pp.

Underwood, T. and C.R. Smith. 2000. New record of Brown-headed Cowbird egg burial in Blue-headed Vireo Nest. Kingbird 50(2): 139-143.

Smith, C.R. 2000. Finger Lakes National Forest, NY Butterfly Count. NABA Fourth of July Butterfly Counts - 1999 Report, p. 65. North American Butterfly Association, Morristown, NJ. 82 pp.

O'Connor, R.J., E. Dunn, D.H. Johnson, S.L. Jones, D. Petit, K. Pollock, C.R. Smith, J.L. Trapp, E.Welling. 2000. A Programmatic Review of the North American Breeding Bird Survey: Report of a Peer Review Panel. 39 pp. http://www.pwrc.usgs.gov/bbs/bbsreview/bbsfinal.pdf.

Smith, C.R. 1999. Applications of New York GAP Data. Gap Analysis Bulletin, No. 8, p. 57. U.S. Department of the Interior, U.S. Geological Survey, Biological Resources Division. 82 pp.

Smith, C.R. 1999. Finger Lakes National Forest, NY Butterfly Count. NABA Fourth of July Butterfly Counts - 1998 Report, p.58. North American Butterfly Association, Morristown, NJ. 74 pp.

Hochachka, W. M., T. E. Martin, V. Artman, C. R. Smith, S. J. Hejl, D. E. Andersen, D. Curson, L. Petit, N. Mathews, T. Donovan, E. E. Klaas, P.B. Wood, J. C. Manolis, K. P. McFarland, J. V. Nichols, J. C. Bednarz, D.M. Evans, J. P. Duguay, S. Gather, J. Tewksbury. K. L. Purcell, J. Faaborg, C. B. Goguen, C. Rimmer, R. Dettmers, M. Knutson, J. A. Collazo, L. Gainer, D. Whitehead, and G. Geupel. 1999. Scale dependence in the effects of forest coverage on parasitization by brown-headed cowbirds. Studies in Avian Biology No. 18: 80-88.

Smith, C.R. and A.M. Byrne. 1999. An Annotated Checklist for Birds of Cornell Plantations. Cornell University. Ithaca, NY. 28 pp.

Brown, S.C. and C.R. Smith. 1998. Breeding Season Bird Use of Recently Restored Versus Natural Wetlands in New York. Journal of Wildlife Management 62(4): 1480-1491.

Smith, C.R. 1998. Finger Lakes National Forest Butterfly Count. NABA Fourth of July Butterfly Counts - 1997 Report, p.54. North American Butterfly Association, Morristown, NJ. 70 pp.

Smith, C.R. 1998. The Role of the Federation in Conservation of New York Birds: The Past Twenty Years, pp. 42-55, in E. Levine (ed), *Bull's Birds of New York State*. Cornell University Press, Ithaca, NY. 622 pp.

Smith, C.R. and S.K. Gregory. 1998. Bird Habitats in New York State, pp. 29-41, in E. Levine (ed), *Bull's Birds of New York State*. Cornell University Press, Ithaca, NY. 622 pp.

Smith, C.R. 1998. Species accounts for Upland Sandpiper, American Crow, Horned Lark, Vesper Sparrow, Savannah Sparrow, Grasshopper Sparrow, Henslow's Sparrow, and Red-winged Blackbird, in E. Levine (ed), *Bull's Birds of New York State*. Cornell University Press, Ithaca, NY. 622 pp.

Smith C.R. 1997. Book Review: The Summer Atlas of North American Birds. Prairie Naturalist 29(1): 69-70.

Smith, C.R. 1997. Use of Public Grazing Lands by Henslow's Sparrow, Grasshopper Sparrow, and Associated Grassland Species in Central New York State, pp.171-186, in P.D.Vickery and P.W. Dunwiddie (eds), Grasslands of North America: Ecology and Conservation of Native and Agricultural Landscapes. Massachusetts Audubon Society, Lincoln, MA. 297 pp.

Smith, C.R. 1997. Book Review: Sparrows and Buntings - A Guide to the Sparrows and Buntings of North America and the World. Wilson Bulletin 109(2): 355-357.

Moen, A.N., C.R. Smith, C. Krueger, and B. Bedford. 1996. Integrating Courses: Making the Commitment and Transition, pp. 181-189, in J.C. Finley and K.C. Steiner (eds.), Proceedings First Biennial Conference on University Education in Natural Resources, Pennsylvania State University.

Curtis, P.D., C.R. Smith, and W.E. Evans. 1995. Techniques for Reducing Bird Use at Nanticoke Landfill near E.A. Link Airport, Broome County, New York. Proceedings Eastern Wildlife Damage Control Conference 6: 67-68.

DeGloria, S.D. and C.R. Smith. 1995. Mapping and Visualizing Biodiversity in New York State. 15-min VHS videotape. Produced in cooperation with the Center for Theory and Simulation in Science and Engineering (National Supercomputing Facility), Cornell University, Ithaca, NY.

Oglesby, R.T. and C.R. Smith. 1995. Climate Change in the Northeast, in E.T. LaRoe, G.S. Farris, C.E. Puckett, P.D. Doran, and M.J. Mac, eds. Our Living Resources: A Report to the Nation on the Distribution, Abundance, and Health of U.S. Plants, Animals, and Ecosystems. U.S. Department of the Interior, National Biological Service, Washington, DC. 530 pp.

Kelling, S. and C. Smith. 1994. Region 3--Finger Lakes. Kingbird 44(2): 124-129.

Smith, C.R. 1994. Contributions of the Federation of New York State Bird Clubs to Bird Conservation in New York State: The Past Fifteen Years. Kingbird 44(3): 170-179.

Smith, C.R. 1994. Adirondack Birds: Models for Biological Diversity, pp. 17-20, in Looking for Answers: An Exploration of Biodiversity in the Adirondack Park. Association for the Protection of the Adirondacks, Schenectady, NY. 40 pp.

Smith, C.R. and C.K. Melin. 1994. Region 3--Finger Lakes. Kingbird 44(I): 42-47.

Smith, C.R., D.M. Pence, and R.J. O'Connor. 1993. Status of Neotropical Migratory Birds in the Northeast: A Preliminary Assessment, pp. 172-188, in D.M. Finch and P.W. Stangel (eds.), Status and Management of Neotropical Migratory Birds. Gen. Tech. Rep. RM-229. U.S. Department of Agriculture, Forest Service, Rocky Mountain Forest and Range Experiment Station, Fort Collins, CO. 422 pp.

McIlroy, D. W. and C.R. Smith. 1993. Birding in the Cayuga Lake Basin. Cornell Laboratory of Ornithology, Ithaca, NY. 116pp.

Smith, C.R. and C.K. Melin. 1993. Region 3 -- Finger Lakes. Kingbird 43(4): 318-320.

Smith, C.R. and C.K. Melin. 1993. Region 3 -- Finger Lakes. Kingbird 43(3): 224-227.

Smith, C.R. and C.K. Melin. 1993. Region 3 -- Finger Lakes. Kingbird 43(2): 127-129.

Smith, C.R. and C.K. Melin. 1993. Region 3 – Finger Lakes. Kingbird 43(1): 46-50.

Smith, C.R. 1992. Henslow's Sparrow, in Schneider, K.J. and D.M. Pence (eds.). Migratory Nongame Birds of Management Concern in the Northeast. U.S. Fish and Wildlife Service, Region 5. Newton Comer, MA. 400 pp.

Litwin, T.S. and C.R. Smith. 1992. Factors Influencing the Decline of Neotropical Migrants in a Northeastern Forest Fragment: Isolation, Fragmentation, or Mosaic Effects? In: J.M. Hagan and D. Johnston (eds.). The Ecology and

Conservation of Neotropical Migrant Landbirds. Smithsonian Institution Press, Washington, DC. 576 pp.

McIlroy, D.W. and C.R. Smith. 1992. Birds of the Cayuga Lake Basin New York Annotated Check-list. 2 pp.

Smith, D.J. and C.R. Smith. 1992. Henslow's Sparrow and Grasshopper Sparrow: A Comparison of Habitat Use on Finger Lakes National Forest, New York. Bird Observer 20(4): 187-194.

Smith, C.R. 1992. Building Partnerships for Bird Conservation: Some Examples from New York State, in D.M. Finch (ed.). Proceedings Second Annual Meeting, Neotropical Migratory Bird Conservation Program, Madison, Wisconsin, 21-23 October 1991. U.S. Forest Service, Forest Products Laboratory, Madison, WI, pp. 71-74. Melin, C.K. and C.R. Smith. 1992. Region 3 -- Finger Lakes. Kingbird 42(4): 241-243.

Melin, C.K. and C.R. Smith. 1992. Region 3 - Finger Lakes. Kingbird 42(3): 164-168.

Melin, C.K. and C.R. Smith. 1992. Region 3 - Finger Lakes. Kingbird 42(2): 97-100.

Melin, C.K. and C.R. Smith. 1992. Region 3 -- Finger Lakes. The Kingbird 42(1): 33-36.

Altre, J.A., C.R. Smith, and D.J. Decker. 1991. Barred Owl (Strix varia). New York's Wildlife Resources Series #32. Cornell Cooperative Extension, Department of Natural Resources, Cornell University, Ithaca. 6 pp.

Altre, J.A., C.R. Smith, and D.J. Decker. 1991. Red-tailed Hawk (*Buteo jamaicensis*). New York's Wildlife Resources Series #33. Cornell Cooperative Extension, Department of Natural Resources, Cornell University, Ithaca. 6 pp.

Altre, J.A., C.R. Smith, and D.J. Decker. 1991. Eastern Screech-Owl (Otus asio). New York's Wildlife Resources Series #34. Cornell Cooperative Extension, Department of Natural Resources, Cornell University, Ithaca. 7 pp.

Altre, J.A., C.R. Smith, and D.J. Decker. 1991. American Kestrel (*Falco sparverius*). New York's Wildlife Resources Series #, 35. Cornell Cooperative Extension, Department of Natural Resources, Cornell University, Ithaca. 8 pp.

Altre, J.A., C.R. Smith, and D.J. Decker. 1991. Peregrine Falcon (Falco peregrinus). New York's Wildlife Resources Series #36. Cornell Cooperative Extension, Department of Natural Resources, Cornell University, Ithaca. 9 pp.

Altre, J.A., C.R. Smith, and D.J. Decker. 1991. Great Horned Owl (Bubo virginianus). New York's Wildlife Resources Series #, 37. Cornell Cooperative Extension, Department of Natural Resources, Cornell University, Ithaca. 6 pp.

Decker, D.J., M.E. Krasny, G.R. Goff, C.R. Smith, and D.W. Gross. (eds.). 1991. Challenges in the Conservation of Biological Resources. Westview Press, Boulder, CO. 402 pp.

Decker, D.J., M.E. Krasny, G.R. Goff, C.R. Smith, and D.W. Gross. 1991, Preface, pp. xxi-xxiii, in Decker, D.J., M.E. Krasny, G.R. Goff, C.R. Smith, and D.W. Gross. (eds.). 1991. *Challenges in the Conservation of Biological Resources*. Westview Press, Boulder, CO.

Gross, D.W. and C.R. Smith. 1991. Section IV, Case Studies in Conservation of Biological Resources: Putting Theory and Tools to Work, Introduction. In: Decker, D.J., M.E. Krasny, G.R. Goff, C.R. Smith, and D.W. Gross. (eds.). 1991. Challenges in the Conservation of Biological Resources. Westview Press, Boulder, CO, pp. 181-182.

Smith, C.R. 1991. Chapter 29, Challenges in the Conservation of Biological Resources.—An Epilogue, pp. 367-376. In: Decker, D.J., M.E. Krasny, G.R. Goff, C.R. Smith, and D.W. Gross. (eds.). *Challenges in the Conservation of Biological Resources*. Westview Press, Boulder, CO.

Decker, D.J. and C.R. Smith. 1991. Notes on New York's Wildlife: Cooper's Hawk (Accipiter cooperii). Sportsman 20(1): 98.

Decker, D.J. and C.R. Smith. 1991. Notes on New York's Wildlife: Peregrine Falcon (Falco peregrinus). Sportsman 19(8): 100.

Decker, D.J. and C.R. Smith. 1991. Notes on New York's Wildlife: Snowy Owl (Nyctia scandiaca). New York Sportsman 19(7): 122.

Decker, D.J. and C.R. Smith. 1991. Notes on New York's Wildlife: American Kestrel (Falco sparverius). New York Sportsman 19(6): 98.

Melin, C.K. and C.R. Smith. 1991. Region 3 — Finger Lakes. Kingbird 41(2): 10 8-110. Melin, C.K. and C.R. South. 1991. Region 3 — Finger Lakes. Kingbird 41(4): 263-265.

Melin, C.K. and C.R. Smith. 1991. Region 3 - Finger Lakes. Kingbird 41(3): 185-188.

Melin, C.K. and C.R. Smith. 1991. Region 3 - Finger Lakes. Kingbird 41(2): 108-110.

Smith, C.R. 1991. Partners in Conservation. The Living Bird Quarterly 10(2): 16-20.

Smith, C.R. 1991. Status of Henslow's Sparrow in the Northeastern United States. Eastern Heritage Task Force, The Nature Conservancy, Boston, MA. 25 pp.

Smith, C.R. (ed.) 1990. Handbook for Atlasing American Breeding Birds. Vermont Institute of Natural Science, Woodstock, VT. 70 pp. (Spanish translation available for use in Central and South America).

Smith, C.R. 1990. Two robins oceans apart. World and I, July, pp. 306-311.

Smith, C.R. 1990. Relationship of Landscape Patterns to Summer and Winter Bird Species Diversity in New York State. Final Project Report, National Fish and Wildlife Foundation. 75 pp.

Smith, C.R. and D.J. Smith. 1990. Summer Bird Species Diversity and Use of Pastures by Summer Birds of the Finger Lakes National Forest. Final Project Report, PO No. 40-1681-9-0470, U.S. Forest Service. 55 pp.

Decker, D.J. and C.R. Smith. 1990. Notes on New York's Wildlife: Barred Owl (Strix varia). New York Sportsman 19(5): 98.

Decker, D.J. and C.R. Smith. 1990. Notes on New York's Wildlife: Eastern Screech-Owl (Otus asio). New York Sportsman 19(4): 138.

Decker, D.J. and C.R. Smith. 1990. Notes on New York's Wildlife: Red-tailed Hawk (Buteo jamaicensis). New York Sportsman 19(3): 170.

Decker, D.J. and C.R. South. 1990. Notes on New York's Wildlife: Great Homed Owl (Bubo virginianus). New York Sportsman 19(2): 106.

Smith, C.R., M. Fiorella, and S.D. DeGloria. 1989. Integrated geoprocessing for analysis of species diversity and landscape patterns. Abstract. Proceedings 5th New York State GIS Conference Buffalo, NY.

Smith, C.R. 1989. Space--the final frontier for bird study. Birdscope 3(1): 6-8.

South, C.R. 1989. An Analysis of New York State Breeding Bird Surveys 1966-1985. Final Project Report, Contract No. C001667, New York State Department of Environmental Conservation. 70 pp.

Smith, C.R. 1988. Book Review--The Atlas of Wintering Birds in Britain and Ireland. Wilson Bulletin 100(3): 525-527.

Smith, C.R. 1988. American Goldfinch; pp. 496-497, in R.F. Andrle and J.R. Carroll (eds.). The Atlas of Breeding

Resume, C.R. Smith

Birds in New York State. Cornell University Press, 551 pp.

Smith, C.R. 1988. Scarlet Tanager, pp. 426-427, in R.F. Andrle and J.R. Carroll (eds.). The Atlas of Breeding Birds in New York State. Cornell University Press, 551 pp.

Smith, C.R. 1988. Mourning Warbler, pp. 414-415, in R.F. Andrle and J.R. Carroll (eds.). The Atlas of Breeding Birds in New York State. Cornell University Press, 551 pp.

Smith, C.R. 1988. Yellow-throated Vireo, pp. 346-347, in: R.F. Andrle and J.R. Carroll (eds.). The Atlas of Breeding Birds in New York State. Cornell University Press, 551 pp.

Butcher, G.S. and C.R. Smith. 1986. Breeding bird atlases add zip to summer birding. American Birds 39(7): 419-428.

Silverman, B., C. Smith, R. Miller, W. Sabin, and D. Decker. 1986. Eastern Bluebird (*Sialia sialis*). New York's Wildlife Resources, No. 26, 14 pp.

Smith, C.R. 1986. Concluding remarks with a view to the future, pp. 109-113, in S.M. Sutcliffe, R.E. Bonney, Jr. and J.D. Lowe (eds.). Proceedings of the Second Northeastern Breeding Bird Atlas Conference, 192 pp.

Sutcliffe, S.M. and C.R. Smith. 1986. Book Review--The Atlas of Breeding Birds of Vermont. American Birds 39(7): 546-548.

Smith, C.R. 1985. A changing of the editorial guard. Kingbird 35(4): 252.

Smith, C.R. 1984. Birds of the Cornell Campus--changes after sixty-five years. The Cornell Plantations 40(2): 46-48.

Keller, J.K. and C.R. Smith. 1983. Birds in a patchwork landscape. Living Bird Quarterly 2(4): 20-23.

Smith, C.R. 1982. Thoughts on adequate coverage, random sampling, auxiliary data collection, and data analysis, pp. 80-89, in S.B. Laughlin (ed.). Proceedings of the Northeastern Breeding Bird Atlas Conference, 112 pp.

Smith, C.R. 1982. Seeds and shrubs: two strategies for feeding birds. Living Bird Quarterly 1(2): 12-13.

Smith, C.R. 1982. New strategies for feeding birds. New York Times. vol. 132, no. 45,497, Sunday, 14 November 1982, Sect. H, pp. 34 and 36.

Smith, C.R. and D.A. McCrimmon, Jr. 1979. The changing seasons. American Birds 33(5): 749-75 1.

Smith, C.R. 1979. A statement of the position of the Federation of New York State Bird Clubs on the management of nongame species in New York State. The Kingbird 29(1): 5-7.

Smith, C.R. 1979. Role of the amateur ornithologist in nongame programs. Proceedings of Second Northeast Nongame Working Group Conference, pp. 72-81.

Smith, C.R. 1978. The Laboratory of Ornithology at Cornell University, pp. 31-32, in D. A. McCrimmon, Jr. and A. Sprunt IV (eds.) The Amateur and North American Ornithology, Proceedings of a Conference, 80 pp.

Tate, J. and C.R. Smith. 1974. Late spring along the Blue Ridge Parkway - 1973. The Chat 38(4): 83-87.

Smith, C.R. and J.W. Coffey. 1974. Harris' Sparrow in December in Washington County. The Raven 45(31: 42-43.

Smith, C.R., J. Giles, M.E. Richmond, J. Nagel, and D.W. Yambert. 1974. The mammals of northeastern Tennessee. Journal of the Tennessee Academy of Science 49(3): 88-94.

Smith, C.R. and M.E. Richmond. 1972. Factors influencing pellet egestion and gastric pH in the bam owl. Wilson Bulletin 84(2): 179-186.

Smith, C.R. and R.W. Pearman. 1971. A survey of the pteridophytes of northeastern Tennessee. Castanea 36(3): 181-191.

Smith, C.R. 1969. Loggerhead Shrike nesting in Carter County. The Migrant 40(4): 86.

Smith, C.R. 1967. A brief preliminary study of nesting Red-winged Blackbirds. The Migrant 38(2): 25-29.

Smith, C.R. 1966-70. Quarterly contributions to "The Season," first as a regional correspondent and later as editor for the section. In each issue of The Migrant 37(4) to 41(3), published four times yearly.

PROPOSALS CURRENTLY UNDER REVIEW:

2003-2005, New York State Department of Environmental Conservation, "Breeding Bird Atlas and Habitat Fragmentation Studies for the Hudson River Valley," \$300,000 (Co-PI with M. Richmond).

2003-2005, New York State Department of Environmental Conservation, "Establishing a Basis for Conservation by Enhancing Outreach to Communities through Natural History Education," \$185,000 (Co-PI with G.Goff, K. Sullivan, L. Buck, S. Smith, and M. Richmond.).

2003-2006, National Science Foundation, "Research Experiences for Undergraduates Site: Bermudez National Park, Dominican Republic," \$300,000 (Collaborator, not Co-PI, with T. Fahey, who is PI for the proposal).

GRANTS AND CONTRACTS IN PROGRESS OR COMPLETED:

2003-2006, New York State Department of Environmental Conservation, "Wildlife Resource Monitoring," \$75,000 (Co-PI with M. Richmond).

2003-2006, U.S. Geological Survey, Biological Resources Division, "Improving Resolution and Accuracy of Vegetation Classification to Refine Habitat Characteristics Associated with Distributions and Abundances of Breeding Birds," \$150,000 (Principle Investigator)

2001-2005, U.S. Environmental Protection Agency, in cooperation with University of Minnesota - Duluth (Natural Resources Research Institute) and University of Wisconsin - Green Bay, "Development of Environmental Indicators of Condition, Integrity and Sustainability in the Great Lakes Basin," \$185,000 (Principle Investigator)

2001-2003. Hudson River Foundation, "Using Socioeconomic Variables to Quantify Habitat Vulnerability," \$244,920 (Co-PI with S. Smith, W. Brown, and M. Richmond).

2001-2003, New York State Department of Environmental Conservation, "Effects of Habitat Fragmentation on the Breeding Birds of the Hudson River Valley," \$60,000 (Co-PI with M. Richmond).

1999-2002, New York State Department of Environmental Conservation, "Breeding Bird Atlas for the Hudson River Valley," \$176,927 (Co-PI with M. Richmond).

1998-2000, U.S. Forest Service, "Monitoring Grassland Birds on Finger Lakes National Forest," \$15,000 (Principle Investigator).

1997-2001, U.S. Department of Agriculture, "Technology Applications for Wildlife Ecology and Information Management." \$25,000 (Hatch - Co-PI with A. Moen, P. Curtis, and M. Richmond)).

1996-2000, New York State Department of Environmental Conservation, "An Application of Gap Analysis Procedures to Facilitate Planning for Biodiversity Conservation in the Hudson River Valley," \$750,000 (Co-PI with S. DeGloria and M. Richmond).

1997-1998, New York State Department of Environmental Conservation, "Use of Geographic Information Systems for the New York Important Bird Areas Project," \$24,000 (Co-PI with M. Richmond).

1996-1998, University of Minnesota-Duluth and Great Lakes Protection Fund, "Forest Bird Biodiversity: Indicators

of Environmental Condition and Change in the Great Lakes Watershed," \$30,000 (Principle Investigator).

1996/97, U.S. Forest Service, "Monitoring Grassland Birds on Finger Lakes National Forest," \$3000 (Principle Investigator).

1996/97, College of Agriculture and Life Sciences, Cornell University, "Development of Instructional Materials for Introducing Global Positioning System (GPS) Concepts and Applications to Undergraduates," \$12,000. Co-PI with S. DeGloria (Soils, Crops and Atmospheric Sciences) and T. Whitlow (Floriculture and Ornamental Horticulture).

1995-1997, USGS/National Biological Service, "Application of Gap Analysis in Planning for Conservation of Biodiversity in New York State - Phase II," \$187,000 (Co-PI with S. DeGloria and M. Richmond).

1992-96, U.S. Fish and Wildlife Service and USGS/Biological Resources Division, "Application of Gap Analysis in Planning for Conservation of Biodiversity in New York State," \$595,000 (Co-PI with S. DeGloria and M. Richmond).

1992-95, U.S. Fish and Wildlife Service and National Biological Service, "Biodiversity Monitoring: Breeding Productivity and Habitat of Nongame Birds in New York State," \$95,000 (Co-PI with M. Richmond).

1992-95, U.S. Department of Agriculture Hatch Project, "Distributions of the Breeding Birds of New York State in Relation to Landscape Patterns and Agricultural Land Use," \$20,000 (Principle Investigator)

1992/93, U.S. Forest Service, "Species Diversity and Habitat Associations for the Breeding Birds of the Finger Lakes National Forest (continued)," \$15,000 (Principle Investigator).

1991-93, Broome County, New York, "An Assessment of Bird Hazards to Aircraft and Potential Mitigation Measures for Edwin A. Link Field and the Nanticoke Sanitary landfill, Broome County, New York," \$51,385 (Co-PI with Paul Curtis).

1990/91, U.S. Forest Service, "Species Diversity and Habitat Associations for the Breeding Birds of the Finger Lakes National Forest (continued)," \$11,995 (Principle Investigator).

1990/91, New York State Department of Environmental Conservation and U.S. Fish and Wildlife Service, "An Evaluation of Piping Plover (*Charadrius melodus*) Nest Success, Habitat Selection, and Management Needs on Long Island, NY," \$32,083 (Principle Investigator).

1989/90, U.S. Forest Service, "Species Diversity and Habitat Associations for the Breeding Birds of the Finger Lakes National Forest," \$6,000 (Principle Investigator).

1988/89, National Fish and Wildlife Foundation, "Relationship of Landscape Patterns to Summer and Species Diversity in New York State," \$30,000 (Principle Investigator).

1988/89, New York State Department of Environmental Conservation and U.S. Fish and Wildlife Service, "An Evaluation of Piping Plover (*Charadrius melodus*) Nest Success, Habitat Selection, and Management Needs on Long Island, NY," \$18,105 (Principle Investigator).

1988/91, U.S. Department of Agriculture Hatch Project, "Distributions of the Breeding Birds of New York State in Relation to Landscape Patterns and Agricultural Land Use." \$12,000 (Principle Investigator).

1987/88, New York State Department of Environmental Conservation, "Population Trends Analysis of the Breeding Birds of New York State," \$22,000 (Principle Investigator).

1987/88, New York State Department of Environmental Conservation, "Breeding Bird Atlas Publication Project Extension," \$24,000 (Principle Investigator).

1986/87, New York State Department of Environmental Conservation, "Breeding, Bird Atlas Publication Project," \$72,500 (Principle Investigator).

Resume, C.R. Smith Page 16 of 18

1985/86, New York State Department of Environmental Conservation, "Breeding Bird Atlas Publication Project," \$67,000 (Principle Investigator).

1984/85, New York State Department of Environmental Conservation, "Breeding Bird Atlas Field Surveys," \$15,000 (Principle Investigator).

1983/84, New York State Department of Environmental Conservation, "Breeding Bird Atlas Field Surveys," \$10,000 (Principle Investigator).

MEMBER OF THE FOLLOWING GRADUATE STUDENT ADVISORY COMMITTEES:

Cecelia Moore (Chair, Richard Fischer), Graduated-1979, Field of Science and Environmental Education, M.S. Thesis Title: "Comparison of Three Breeding Bird Census Methods in Two Successional Habitats."

Michael P. Hamilton (Chair, James P. Lassoie), Graduated-1983, Field of Natural Resources, Ph.D. Thesis Title: "A Floristic Basis for the Management of Rare Plants and Their Communities in the San Jacinto Mountains, California." Deanna K. Dawson (Chair, Tom Gavin), Graduated-1984, Field of Natural Resources, M.S. Thesis Title: "Factors Affecting the Distribution of Ovenbirds (Seiurus aurocapillus) in 'Forest Islands' in Central New York."

Karl Von Berg (Chair, James P. Lassoie), Graduated-1984, Field of Natural Resources, M.S. Thesis Title: "Wildlife Cavity Trees and Avian Foraging Trees in a Hardwood Forest: Their Characteristics and Economic Impact on Timber Production."

Anita M. Gabalski (Chair, Richard Fischer), Graduated-1986, Field of Science and Environmental Education, Thesis Title: "New York State Parks and Historic Sites Avifaunal Study."

Thomas S. Litwin (Chair, Richard Fischer), Graduated- 1986, Field of Science and Environmental Education, Ph.D. Thesis Title: "Factors Affecting Avian Diversity in a Northeastern Woodlot."

Mark S. Lindberg (Chair, Richard Malecki), Graduated-1991, Field of Natural Resources, M.S. Thesis Topic: "Ecology of a Non-migratory Population of the Canada Goose (*Branta canadensis*) in Northwestern Pennsylvania."

Robert Houston (Chair, Richard Malecki), Graduated-1992, Field of Natural Resources, M.S. Thesis Topic: "Nesting Biology of Dabbling Ducks (Tribe Anatini) in Bottomland Hardwoods in Western New York."

Kenneth Kudrak (Chair, Naomi Altman), Graduated-1992, Field of Statistics and Biometry, M.S. Thesis Topic: "Mathematical Modeling of Habitat Use by Piping Plover on Long Island During the Breeding Season."

Heather Robertson (Chair, Robert Cook), Graduated-1992, Field of Ecology and Evolutionary Biology, Ph.D. Thesis Topic: "A Life History Approach to the Study of Plant Species Rarity: *Gentianopsis crinita* in New York State."

Jeffrey V. Wells (Chair, Aaron Moen), Graduated-1992, Field of Natural Resources. M. S. Thesis Topic: "Feasibility and Usefulness of Reanalysis of an Historic Ruffed Grouse (Bonasa umbellus) Database."

Hsiao-Wei Yuan (Chair, Tom Gavin), Graduated-1993, Field of Natural Resources, Ph.D. Thesis Topic: "Demography, Dispersal, and Population Structure of Common Terns (Sterna hirundo) at Oneida Lake, New York."

Andrew Weik (Chair, Richard Malecki), Graduated-1994, Field of Natural Resources, M.S. Thesis Topic: "Survival and habitat Use of Mallard Broods in Western New York."

Stephen Brown (Chair, Barbara Bedford), Graduated-1995, Field of Natural Resources, Ph.D. Thesis Topic: "Wetland Restoration: Factors Controlling Plant Community Response and Avifaunal Habitat Value."

Sara R. Morris (Chair, Milo Richmond), Graduated-1993, Field of Zoology, M.S. Thesis Topic: "Patterns of Stopover by Migratory Passerines on Appledore Island, Maine: An Analysis of Banding Records from 1983-199 1.

Saphida Wairimu (Chair, Milo Richmond), Graduated-1996, Field of Natural Resources, Ph.D. Thesis Topic: "Utilizing Geographic Information Systems (GIS) in the Development of White-tailed Deer Management Models."

Resume, C.R. Smith Page 17 of 18

Jeffrey V. Wells (Chair, Milo Richmond), Graduated-1996, Field of Ecology and Evolutionary Biology, Ph.D. Thesis Topic: "Dispersal, Site Fidelity, and Mortality Rates in Isolated Populations of Grassland Birds."

Sara R. Morris (Chair, Milo Richmond), Graduated-1996, Field of Zoology, Ph.D. Thesis Topic: "The Migration and Stopover Ecology of Neotropical Migrants on Appledore Island, Maine."

Rachel Mazur (Chair, Brian Underwood, SUNY-ESF), Graduated -1996, Field of Environmental and Forest Biology, SUNY/CESF, MS Thesis Topic: "Implications of Field Management for Henslow's Sparrow Habitat at Saratoga National Historical Park, New York."

Steven F. Kahl (Chair, Guy Baldassarre, SUNY-ESF), Graduated - 1998, Field of Environmental and Forest Biology, SUNY?CESF, MPS. Thesis Topic: "Human Use and Wildlife of the El Dorado Nature Preserve, a Natural Area on Eastern Lake Ontario."

Scott Boomer (Chair, Aaron Moen), Graduated - 1998, Field of Natural Resources, M.S. Thesis Topic: "Modeling Ruffed Grouse Population Dynamics with a Reconstruction Approach."

Laura Mitchell, (Chair, Richard Malecki), Graduated - 2000, Field of Natural Resources, M.S. Thesis topic: "Use of Prescribed Fire for Management of Old Fields in the Northeast."

Heather Moore, (Co-chairs, Charles Smith and Milo Richmond), Graduated - 2000, Field of Natural Resources, M.S. Thesis topic: "Nesting Biology and Population Ecology of Yellow Wagtails at Cape Romanzof, Alaska."

Socheata Lor, (Chair, Richard Malecki), Graduated 2000, Field of Natural Resources, M.S. Thesis topic: "Population Status and Breeding Biology of Marsh Birds in Western New York."

Scott Boomer (Chair, Aaron Moen), Graduated 2001, Field of Natural Resources, Ph.D. Thesis topic: "Reconstruction of Wild Turkey Populations from Harvest Information."

Brian Beachy, SUNY/Albany (Biodiversity, Conservation, and Policy Program), Graduated 2002, M.S. Thesis topic: "Effects of Invasive Woody Plants on Avian Diversity in the Albany Pine Bush."

Amielle Dewan, SUNY/Albany (Biodiversity, Conservation, and Policy Program), Graduated 2002, M.S. Thesis topic: "The Ecological Effects of Carnivore Loss on Small Mammals and Seed Predation in the Albany Pine Bush."

Ximena Garcia (Chair, David Pimentel), Graduated 2006, Field of Natural Resources, MPS Thesis Topic: "Ecological Services and Economic Benefits of Shade-grown Coffee."

CURRENT MEMBER OF THE FOLLOWING GRADUATE STUDENT ADVISORY COMMITTEES:

Amielle DeWan, (Chair, Milo Richmond), Field of Natural Resources, Ph.D. Thesis Topic: Hudson River Estuary Wildlife Monitoring.

Melissa C. Peterson (Chair, George R. Robinson), SUNY/Albany, M.S. (Biodiversity, Conservation, and Policy Program). Thesis Topic: "Twenty-year Trends in Avian Biodiversity in the Hudson River Valley Ecozone."

Benjamin Zuckerberg (Chair, William Porter), SUNY/CESF, Ph.D. Thesis Topic: "Long-term Changes in the Distributions of Breeding Birds in Response to Regional Reforestation and Climate Change in New York State."

Caroline B. Spellman (Chair, C.R. Smith), Field of Natural Resources, Ph.D. Thesis Topic: "An Evaluation of Piping Plover (Charadrius melodus) Nest Success, Habitat Selection, and Management Needs on Long Island, NY" (currently on extended leave for medical reasons).

REFEREE AND REVIEWER FOR THE FOLLOWING PUBLISHERS OR PUBLICATIONS:

Colonial Waterbirds Conservation Biology Resume, C.R. Smith Page 18 of 18

Ecology
Journal of Wildlife Management
North American Bird Bander
The Kingbird (journal of the New York State Ornithological Association)
Wilson Bulletin
Cornell University Press, Ithaca, NY
University of Tennessee Press, Knoxville, TN
University of Wisconsin Press, Madison, WI

EDUCATION:

Cornell University, Ithaca, New York Doctor of Philosophy, Thesis title: "Comparative Aggressive Behavior of the Pine Vole (*Pitymys pinetorum*) and the Meadow Vole (*Microtus pennsylvanicus*): An Information Theoretic Study with Reference to the Ecological Correlates of Microtine Sociobiology"

East Tennessee State University, Johnson City, Tennessee Bachelor of Science, *cum laude*, Major: Botany and Zoology Minor: General Sciences (physical geography, meteorology, geology, photography). Graduated with 3.5 QPA on 4.0 scale, 16 in a class of 389.

Dave Tompkins, CWB, PWS

DIRECTOR, SENIOR ENVIRONMENTAL SCIENTIST

Mr. Tompkins has 25 years of experience conducting and managing biological and environmental investigations and providing wetland consulting services. His work has included environmental impact statements, hazardous waste remediation projects, wetland delineations, permitting and mitigation, hazardous waste sampling analyses, biological monitoring, endangered species studies and permitting for hazardous waste and commercial development projects. He is well versed in regulatory permitting, regulatory negotiations, and compensatory mitigation.

EDUCATION

- MS, Wildlife Ecology West Virginia University, 1981
- BA, Environmental Science and Geography, State University of NY 1979

REGISTRATION

- Certified Wildlife Biologist/Wildlife Society
- Professional Wetland Scientist
 Soc. of Wetland
 Scientists #318
- Certified Subsurface Evaluator DEP, NJ

AFFLIATIONS

- Assoc. of State
 Wetland Managers
- SETAC-North
 Atlantic Chapter
- Society of Wetland Scientists
- National Registry of Environmental Professionals
- The Wildlife Society

TRAINING

- OSHA 40-Hour Hazardous Waste Operations
- OSHA 8-Hour Supervisor
 Endangered and
 Threatened Species
 of New Jersey, Cook
 College, NJ
- Freshwater Wetlands
 Construction
 Techniques, Cook
 College, NJ
- Hydric Soils, Rutgers
 University, NJ
- Wetland Evaluation Technique (WET II), Wetland Training Institute, MD

PROJECT EXPERIENCE

WETLAND DELINEATION AND PERMITS

NYSDOT PIN 9804.17.101 CONTRACT D015617 PIN S082.00, WETLAND DELINEATION FOR BRIDGE REHAB/REPLACEMENT INTERSTATE BRIDGE #7, TOWN OF CALICOON, SULLIVAN COUNTY, NY

Mr. Tompkins directing TCC staff flagged the boundary of each onsite wetland in accordance with the Army Corps of Engineers Wetlands Delineation Manual. The work was preformed during the appropriate field season (i.e. growing season) and the limits of the delineation where 500 feet upstream of the proposed crossing "D" to 500 feet downstream of the proposed crossing "F". In addition to flagging the river bank, wetland areas surrounding proposed construction access roads were surveyed. Data points and representative photographs of the uplands and wetlands were taken for inclusion in the delineation report. The report consisted of the introduction of the area including discussion of site location, limits of study area, soils, hydrology, plant communities, and existing mapping resources. In addition, provided was the approximate total wetland area and approximate wetland area within the proposed road crossings, as well as an opinion on the regulatory status of the wetlands on site.

MOORE PROJECT, WCI/SPECTRUM, EAST FISHKILL, NY

Assisted project team with the delineation and assessment of on-site wetlands, development of permit documents, and mitigation plans. Project activities included extensive negotiations with USCOE for permit issuance.

THE MARKETPLACE, WILDER BALTER PARTNERS, NEWBURGH, NY

Project included the delineation of wetlands on a 108-acre parcel and the subsequent obtainment of a jurisdictional determination (JD). As part of the JD negotiations, approximately 4 acres were determined to be isolated pursuant to the SWANC decision.

SITE DEVELOPMENT AND PERMITTING, STONE INDUSTRIES, RAMAPO, NY

As project manager and senior biologist, Mr. Tompkins provided environmental and engineering services in support of a mining permit application for an approximate 500-acre site in Ramapo, New York. Prepared various environmental impact analyses for traffic, noise, visual, ecology, archaeology, and hydrogeology.

WETLAND MITIGATION AND MITIGATION MONITORING

MITIGATION MONITORING, BEEKMAN COUNTRY CLUB, TOWN OF BEEKMAN, NY

Currently managing project which involves the bi-monthly monitoring of a 1.85 acre wetland mitigation site. Project involves monitoring the reestablishment of hydrophic species, hydrology and the re-colonization by wildlife species. An assessment is also performed on the impact of herbivores. A monitoring report was written and submitted for the USCOE.

WETLAND MITIGATION MONITORING, WOODBURY PREMIUM OUTLETS, WOODBURY, NY

Successfully conducted and managed a 5 year program designed to document the successful establishment of a wetland community in an off-site mitigation site. The project included vegetation monitoring, hydrologic monitoring, and documentation of wildlife utilization. Annual reports were submitted to the USCOE and after 5 years the bond for the monitoring was released.



PROJECT EXPERIENCE Page 2

DUTCHESS COUNTY AIRPORT LANDFILL, LANDFILL BOARD OF TRUSTEES, TOWN OF WAPPINGERS FALLS, NY

Remediation efforts at this site required the delineation of wetlands and ecological resources to minimize and compensate for impacts. Subsequently, wetland delineation was performed; permitting documents were prepared for submittal to the USCOE and Town, which included the preparation of approximately 2 acres of compensatory wetlands to be established after remediation was completed.

HABITAT/BIODIVERSITY EVALUATION

NATIONAL GRID - HABITAT CONSERVATION PLAN AND INCIDENTAL TAKE PERMIT

TCC has put together an outstanding project team to conduct this work for National Grid, which consists of many members of our staff who have successfully completed previous National Grid projects. Our team will be lead by David Tompkins, a Senior Director at TCC and a Certified Wildlife Biologist. Mr. Tompkins has previously interacted with National Grid on the 2007 Baseline Survey and reporting. Mr. Tompkins is a seasoned negotiator with regulatory agencies and has an excellent reputation with both the USFWS and the NYSDEC. He has previously interacting with both agencies on various wildlife issues including birds, reptiles, mammals and plants. Mr. Tompkins will serve as both client manager and technical manager on this project. Mr. Tompkins has been through the NEPA review process on approximately 6 former projects that were for a Federal Agency. All of these projects either required an EA or EIS, and resulted in the issuance of a FONSI.

NYSDOT PIN 9804.17.101- ENDANGERED SPECIES SURVEYS FOR BRIDGE REHAB/REPLACEMENT INTERSTATE BRIDGE #7, TOWN OF CALICOON, SULLIVAN COUNTY, NY

A Phase I Survey for the dwarf wedgemussel, yellow lampmussel, and brook floater was conducted in early summer. The study area was 300m long (100m upstream to 200m downstream of the chosen alignment centerline) and approximately 70m wide (river width at this location). The total size of the study area was approximately 21,000m². The study area was delineated into search cells measuring approximately 10m wide x 20m long using GPS (sub-meter accuracy) navigation and a rangefinder. The search cells were outlined with a series of transects lines weighted to the riverbed and buoys. The depth and relative substrate composition was visually assessed at a consistent location within each cell. Water velocity, temperature, dissolved oxygen, pH, conductivity, and water clarity was also recorded at various locations throughout the study area. Each cell was searched using visual and tactual (disturbing the substrate by hand and turning over rocks) methods. Dependent upon the water depth, either snorkeling (<1m deep) or SCUBA diving (>1m deep) was used for 15 minutes.

INDIANA BAT EVALUATIONS, VARIOUS CLIENTS, HUDSON VALLEY, NY

Supervised and performed numerous habitat evaluations for Indiana Bats focused on identifying roost and maternity trees for nesting females. Activities have also included mist netting and radio tracking. Project work is routinely reviewed by USFWS and NYSDEC staff. Also performed exit counts and roost tree identification using radio telemetry as part of Hudson Valley monitoring program.

EASTERN TIMBER RATTLESNAKES POPULATION STUDY ROCKLAND COUNTY, NY

Conducted a 4 year study identifying population levels, den and basking area locations using live capture and radio telemetry techniques, performed den surveys, and overall evaluation of habitat suitability and impacts from development projects.

GENERAL WILDLIFE SURVEY, VARIOUS CLIENTS, NY AND NJ

Routinely evaluate sites for identification of natural resources (wildlife and plant species) and evaluate impacts from proposed development projects. This evaluation includes site visits, historical data source review, interpolation from existing habitat conditions and known reference site conditions and species assemblages. Commonly, this work includes specific focus on migratory songbirds and reptiles and amphibians.



PROJECT EXPERIENCE Page 3

STREAM ASSESSMENTS, SYRACUSE, WATERTOWN, GERMAN FLATS, CHAZY, NY

Using either the Hilsenhoff Biotic Index or The Rapid Bioassessment Protocols established by USEPA and various state agencies, stream assessments were conducted at a variety of sites in support of ongoing remedial investigation being conducted under the NYSDEC Superfund program. These assessments included benthic sampling for macro invertebrates (including taxonomic enumeration), fish surveys seining and electroshocking), and habitat assessments to determine the level of impairment on a given stream from both anthropogenic sources and site contamination. Several of these studies focused on the bioaccumulation of contaminants in the food chain. In some cases, stream remediation and subsequent restoration was required and implemented. Two specific studies included the impacts of site contaminants on the reproductive potential of mink and on piscivorous birds.

TIMBER RATTLESNAKE ASSESSMENT, PUTNAM VALLEY PLANNING BOARD, PUT. VALLEY, NY

As part of Town Consultant responsibilities, an assessment of historical records and existing habitat was conducted to determine if a proposed subdivision had potential for impacts to remnant timber rattlesnake populations.

TECHNICAL EXPERIENCE

ENVIRONMENTAL COMPLIANCE, US POSTAL SERVICE, SIX DISTRICTS

Mr. Tompkins developed an environmental compliance guidebook for postmasters in six districts of the US Postal Service, including: New York, New Jersey, Maryland, Puerto Rico, and Virgin Islands. Coordinated Hazardous Materials Inventories, US Postal Service, NY and managed the training for the implementation of the guidebook.

TOWN OF WAWAYANDA, TOWN PLANNING BOARD, ORANGE COUNTY, NY

As consultants to the Town Planning Board, all applications presented to the Planning Board were screen for wetland and ecological impacts. Either directly or by supervising staff, all wetland lines were field verified, and evaluated for permitting needs and possible mitigation. Where applicable, applicants were forwarded to NYSDEC or USCOE for permitting review. Impacts to resident wildlife was also assessed and discussed with project applicants.

INDUSTRIAL SITE RESPONSIBILITY ACT INVESTIGATION, METAL PROCESSING PLANT, NJ

Managed a New Jersey ISRA investigation involving a galvanized metal processing plant. Environmental concerns at the site included underground storage tanks, historical dumping, groundwater contamination, chemical storage, storm water management and off-site versus on-site contamination issues.

Developed and managed programs designed for conducting chemical inventories at over 360 U.S. Postal Service facilities in New York State. Assembled inventory data into a centralized database for USPS management.

TANK MANAGEMENT, CONFIDENTIAL COMMERCIAL CLIENT, NY, NJ, MA, CT, MD, VA, TX

Instituted a tank management program for a 120-facility commercial client. Project included tank monitoring, upgrading, removal, remediation, and regulatory compliance.

ENVIRONMENTAL SURVEYS, TURNER CONSTRUCTION, PITTSBURGH, PA

Managed Phase I and II environmental surveys of eight buildings scheduled for demolition in downtown Pittsburgh. Environmental concerns included asbestos, lead paint, fuel tanks biohazards, PCBs and other potentially hazardous materials.



Jason Tourscher

WETLAND SCIENTIST, BIOLOGIST

Mr. Tourscher has over 5 years of experience conducting ecological assessments, natural resource inventories, and wetland consulting services. This work has included habitat evaluations, biodiversity assessments, endangered species surveys, wetland delineations, wetland mitigation projects, water quality monitoring, and radio telemetry monitoring of wildlife. Mr. Tourscher's area of expertise is habitat and biodiversity evaluations. Mr. Tourscher is also proficient with ArcGIS and GPS mapping. In addition to general ecological investigations, Mr. Tourscher has conducted specialized surveys for various wildlife species. Mr. Tourscher has conducted Phase I and II Bog Turtle Surveys, breeding bird surveys for grassland songbirds, Blanding's turtle trapping, eastern timber rattlesnake basking surveys, and Indiana bat habitat evaluations and roost tree counts. Mr. Tourscher has also conducted surveys for other species such as short-eared owls, bald eagles, northern cricket frogs, and a majority of the more common wildlife and plant species of the Northeast.

EDUCATION

- MS, Biology, Shippensburg University, 2005
- BS,
 Biology/Ecology
 and
 Environmental
 Biology,
 Shippensburg
 University, 2003

REGISTRATION

Certified
 Associate
 Ecologist,
 Ecological Society
 of America

TRAINING

- Freshwater
 Grasses, Sedges,
 and Rushes ID,
 IWEER, Mount
 Holly, New Jersey
- Trimble Geo XH
 GPS Unit and
 Pathfinder
 Training, Maine
 Technical Source
- 29 CFR 1910.120
 OSHA 40-hour
 Hazardous Waste
 Operations

AFFLIATIONS

- Ecological Society of America
- Society of Wetland Scientists

PROJECT EXPERIENCE

HABITAT/BIODIVERSITY EVALUATIONS

HABITAT ASSESSMENT AND ENDANGERED SPECIES SURVEYS HAMLET ON THE HUDSON, TOWN OF COXSACKIE, GREENE COUNTY, NEW YORK

Conducted point count and visual surveys to determine the presence or absence of northern harriers and short-eared owls. Additionally, a habitat assessment was conducted within the boundaries of the approximately 500-acre project site to identify vegetative communities, and plant and wildlife species present at the project site.

HABITAT ASSESSMENT, BREEDING BIRD SURVEY, AND TIMBER RATTLESNAKE SURVEY WOODSTONE LAKES DEVELOPMENT, TOWN OF BETHEL, SULLIVAN COUNTY, NEW YORK

Conducted a habitat assessment on a project site that was approximately 4,550 acres in size. Ecological resources within the site were cataloged and identified by visual and auditory surveys. For each vegetative plant community, descriptive measures such as species composition/dominance, size class, height, etc. were determined. Specialty wildlife services such as a breeding bird survey and timber rattlesnake survey were also conducted.

BREEDING BIRD SURVEY, PHASE II BOG TURTLE SURVEY, TREE SURVEY, AND BAT TRAPPING

SILO RIDGE GOLF RESORT, TOWN OF AMENIA, DUTCHESS COUNTY, NEW YORK

Conducted specialty ecological services on an approximately 670-acre project site. A breeding bird survey was conducted for four days with assistance from Dr. Charles Smith, a New York State renowned ornithologist. Assisted with conducting a Phase II Bog Turtle Survey and mist net trapping for Indiana bats. Identified and tagged over 700 trees in areas of proposed disturbance. Also conducted a botanical survey in an area proposed for development.

KARNER BLUE BUTTERFLY AND BLUE LUPINE SURVEYS NATIONAL GRID, ALBANY, SARATOGA, AND WARREN COUNTIES, NEW YORK

Conducted endangered species surveys along utility right of ways (ROWs) in several counties surrounding the Albany area. Surveys consisted of transecting ROWs and mapping populations of blue lupine (*Lupinus perennis*), and any associated Karner blue butterflies (*Lycaeides Melissa smauelis*) or frosted elfins (*Callophrys irus*) using Trimble GPS units.

INDIANA BAT EVALUATIONS HUDSON VALLEY, NEW YORK

Performed numerous habitat evaluations for Indiana bats. These evaluations have focused on identifying roost and maternity trees for nesting females. Project work is routinely reviewed by United States Fish and Wildlife Service and New York State Department of Environmental Conservation staff. Also performed exit counts and roost tree identification using radio telemetry as part of the Hudson Valley monitoring program

ENDANGERED SPECIES INVENTORIES BRADFORD, COLUMBIA, & MONTOUR COUNTIES, PENNSYLVANIA

Conducted surveys to determine the presence of state-listed species throughout multiple counties in Pennsylvania. Visual observations were used to identify vegetative communities and plant species. Point count surveys were used to detect avian species, while Sherman, pitfall, and snap traps were used to detect small mammal species. Mist netting was employed to trap bat species.



PROJECT EXPERIENCE Page 2

WETLAND MITIGATION MONITORING

BEEKMAN COUNTRY CLUB, TOWN OF EAST FISHKILL, DUTCHESS COUNTY, NEW YORK

Conducted bi-monthly monitoring of an approximately 1.85 acre mitigation site. Vegetation within the entire mitigation site was identified, enumerated, and compared to the mitigation planting plan. Additionally, recruitment species were identified and enumerated. Percent cover was determined for each vegetative community, and wildlife within the mitigation site and surrounding area was identified. Groundwater levels were monitored in three monitoring wells. An annual monitoring report was written and submitted to the United States Army Corps of Engineers.

DUTCHESS COUNTY AIRPORT LANDFILL, DUTCHESS COUNTY, NEW YORK

Conducted vegetation monitoring, hydrologic monitoring, and documentation of wildlife utilization at an approximately at an on-site mitigation site.

SHELDON HILLS, TOWN OF HALFMOON, SARATOGA COUNTY, NEW YORK

Conducted a post-construction site investigation at an approximately 0.99 acre mitigation site. Vegetation within the entire mitigation site was identified, enumerated, and compared to the mitigation planting plan. Post construction grading was also compared to the mitigation design plan. A compliance letter was written and submitted to the United States Army Corps of Engineers.

WETLAND SERVICES

WETLAND DELINEATION

STONE RIDGE ORCHARDS, TOWN OF MARBLETOWN, ULSTER COUTY, NEW YORK

Conducted a wetland delineation on a project site that was approximately 153 acres in size. The delineation included several intermittent and perennial watercourses and federal and state wetlands. The delineation was conducted using the three-parameter approach as described in the 1987, US Army Corps of Engineers' Wetland Delineation Manual.

WETLAND DELINEATION

AMEDORE-TROY CONDOMINIUMS, CITY OF TROY, RENSSELAER COUTY, NEW YORK

Conducted a wetland delineation on a project site that was approximately 38 acres in size. The delineation included several federal wetlands and a perennial stream. The delineation was conducted using the three-parameter approach as described in the 1987, US Army Corps of Engineers' Wetland Delineation Manual.

WETLAND DELINEATION AND JOINT WETLANDS PERMIT ROMEO-BANCROFT FARMS, TOWN OF WASHINGTON, DUTCHESS COUTY, NEW YORK

Conducted a wetland delineation on a project site that was approximately 138 acres in size. The delineation included several watercourses and federal and state wetlands. Following completion of the delineation, assisted with the development of a joint (federal and state) wetlands permit.

ENVIRONMENTAL SERVICES

GROUNDWATER MONITORING AND WATER QUALITY SAMPLING, LANDMARK-CARVEL DEVELOPMENT, TOWNS OF MILAN AND PINE PLAINS, NEW YORK

Conducted bi-monthly groundwater monitoring of 15 monitoring wells. Water depth was measured and imputed into a database. Water quality sampling was conducted in a lake and streams within the project site. Ecological surveys including benthic sampling for macroinvertebrate and turtle trapping were conducted within the project site.

SOIL CONTAMINATION SAMPLING STONE RIDGE ORCHARDS, TOWN OF MARBLETOWN, ULSTER COUNTY, NEW YORK

Conducted soil sampling at several locations within an active orchard. Soil samples were collected to detect possible pesticide contamination. Samples were collected at two and three foot depths.



Steven Finch

WETLAND SCIENTIST, BIOLOGIST

Mr. Finch has over 7 years of experience providing ecological consulting services to private and governmental clients. His experience includes wetland delineations and mitigations, ecological investigations, endangered, threatened, and rare species investigations, bat surveys, turtle trapping, wildlife management, and water quality sampling. Mr. Finch as conducted numerous delineations, functional assessments, impact assessments, permitting efforts for wetland and stream disturbances and mitigation designs on many development projects in both Georgia and New York State. Mr. Finch has participated in numerous ornithology studies over the years. Studies have ranged from waterfowl and game birds, to migratory shorebirds and song birds. Studies have included population counts, collar identification, species inventorying, and mist netting.

EDUCATION

 Bachelor of Technology, Wildlife Management, SUNY Cobleskill, 2000

TRAINING

- OSHA 40hr
 Hazardous Waste
 Operations
- New York State Asbestos Inspector, Initial Cert# 07-10859
- Stream
 Restoration Using
 Natural Channel
 Design, Georgia
 Center for
 Continuing
 Education, Athens
 Georgia
- Appling for Jurisdictional Determinations through the USACE, Goshen New York

PROJECT EXPERIENCE

WETLAND PROJECTS

SILO RIDGE COUNTRY CLUB, VILLAGE OF AMENIA, DUTCHESS COUNTY, NY

Conducted wetland delineation on an approximate 628-acre parcel.

TOWN OF WAWAYANDA, ORANGE COUNTY, NY

Conducted wetland inspections for the Town of Wawayanda under the supervision of the Town Planning Board Engineer.

BEN CRANE PROPERTY, TOWN OF PHILIPSTOWN, PUTNAM COUNTY, NY

Conducted a wetland delineation and report on an approximately 40-acre parcel.

WAPPINGERS CENTRAL SCHOOL DISTRICT, TOWN OF WAPPINGERS FALLS, DUTCHESS COUNTY, NY

Conducted wetland delineations and reports at the Fishkill Plains Elementary School and Van Wyck Junior High School. Prepared a NYSDEC Wetland Buffer Disturbance Permit Application for work at the Fishkill Plains Elementary School. Conducted wetland delineation on proposed 32-acre school site off of State Route 52 in Fishkill.

CHELSEA COVE WASTEWATER TREATMENT PLANT, TOWN OF BEEKMAN, DUTCHESS COUNTY, NY

Conducted a wetland delineation and report on an approximately 2.42-acre parcel. Helped prepare NYSDEC Wetland Buffer Disturbance Permit Application.

WILD OAKS WASTEWATER TREATMENT PLANT, TOWN OF LEWISBORO, WESTCHESTER COUNTY, NY

Conducted a wetland delineation and report on an approximately 2.63-acre parcel. Helped prepare Joint NYSDEC/Town of Lewisboro Wetland Buffer Disturbance Permit Application.

ECOLOGICAL PROJECTS

BOBWHITE QUAIL AND SONGBIRD STUDIES, GEORGIA UNIVERSITY, WAYNESBORO, GA

Bobwhite Quail Initiative Program: Conducted count studies by sight and sound of Bobwhite quail coveys and songbirds on over 20 farmland locations in eastern Georgia.

$\mbox{MIGRATORY BIRD STUDIES--U.S. FISH AND WILDLIFE SERVICE, RAINWATER BASIN DISTRICT, KEARNEY, NEBRASKA \\$

Conducted collar identification on geese. Estimated population counts of waterfowl and sandhill cranes on multiple waterfowl management areas throughout south-central Nebraska. Conducted whooping crane surveys by sight and sound. Conducted shorebird surveys on several management areas.



Steven Finch

PROJECT EXPERIENCE Page 2

HAMLET ON THE HUDSON - NORTHERN HARRIER AND SHORT-EARED OWL STUDY, TOWN OF COXSACKIE, GREENE COUNTY, NY

Northern harrier and short-eared owl study on an approximately 500-acre parcel and the surrounding area. The study includes point counts of raptors using sight and sound. Owl surveys conducted by sight, callbacks, and spotlighting.

LAKE CARVEL, TOWN OF PINE PLAINS/MILAN, DUTCHESS COUNTY, NY

Ecological studies including Blanding's turtle trapping using round nets and Indiana bat surveys using mist nets. Conducted fish inventory of streams using electroshocking technique. Conducted stream and lake water quality, macroinvertebrate, and phytoplankton sampling.

ESOPUS LAKE PROPERTY, TOWN OF ESOPUS, ULSTER COUNTY, NY

Ecological study on a 361-acre site on northern cricket frogs using sight and sound and Indiana bats using mist nets.

HUDSON HERITAGE ECOLOGICAL STUDY, CITY OF POUGHKEEPSIE, DUTCHESS COUNTY, NY

Ecological study including studies on potential endangered, threatened, and rare species on a 158-acre parcel inventorying vegetation, birds, mammals, reptiles and amphibians.

SILO RIDGE ECOLOGICAL STUDY - VILLAGE OF AMENIA, DUTCHESS COUNTY, NY

Ecological and wetland study including studies on potential endangered, threatened, and rare species on a 628-acre parcel inventorying vegetation, birds, mammals, reptiles and amphibians.

VIKINGS INDUSTRIES ECOLOGICAL STUDY, TOWN OF NEW PALTZ, ULSTER COUNTY, NY

Ecological study including studies on potential endangered, threatened, and rare species on a 40-acre parcel inventorying vegetation, birds, mammals, reptiles and amphibians.

